



प्रशिक्षकका लागि

स्थानीय तहका लागि तयार पारिएको प्रशिक्षण सामग्री

Urban Design (अर्वन डिजाइन)



प्रशिक्षण सामग्रीको बनावटः

- १. प्रशिक्षण मार्गदर्शन
- २. प्रशिक्षण योजना
- ३. सत्र योजना (अभ्यास पत्र समेत)
- ४. प्रस्तुति सामग्री (पावरप्वाइन्ट स्लाइड)
- ५. सहभागीका लागि अध्ययन सामग्री
- ६. मूल्याङ्कनका औजारहरू





प्रशिक्षकका लागि

स्थानीय तहका लागि तयार पारिएको प्रशिक्षण सामग्री

Urban Design (अर्वन डिजाइन)

२०७८ असार

प्रकाशक:
सर्वाधिकारः
प्रकाशनः २०७८ असार
प्रशिक्षण सामाग्री निर्माणमा संलग्न सदस्यहरू
श्री पीतकुमार श्रेष्ठ, स्थानीय विकास प्रशिक्षण प्रतिष्ठान, ललितपुर
श्री जय कृष्ण श्रेष्ठ, स्थानीय विकास प्रशिक्षण प्रतिष्ठान, ललितपुर
श्री योग माया सापकोटा, स्थानीय विकास प्रशिक्षण प्रतिष्ठान, ललितपुर
प्राविधिक सहयोग
डा. बिजय कृष्ण श्रेष्ठ, परामर्शदाता
भाषा सम्पादनः
सम्पर्कका लागिः

विषयसूची

१. प्रशिक्षण मार्गदर्शन	?
२. प्रशिक्षण योजना	9
३. सत्र योजना	9
४. प्रस्तुति सामग्री (पावरप्वाइन्ट स्लाइड)	१२३
५. सहभागीका लागि अध्ययन सामग्री	772
६. म्ल्याङ्कनका औजारहरू	४०६

प्रशिक्षण मार्गदर्शन

प्रशिक्षण सामाग्री वारे

स्थानीय विकासको कार्यसँग सम्वन्धित स्थानीय तहहरुको प्रशासनिक एवं व्यवस्थापन सम्वन्धी दक्षता अभिवृद्धि गर्ने उद्देश्यले त्यस्ता निकायहरुमा संलग्न जनप्रतिनिधिहरु एवं कार्यरत कर्मचारीहरुलाई योजनावद्ध तरिकाले उच्चस्तरीय प्रशिक्षणको व्यवस्था गरी स्थानीय स्तरमा ती निकायहरुको संस्थागत विकासमा सघाउ पुर्याउन स्थानीय विकास प्रशिक्षण प्रतिष्ठान ऐन २०४९ अन्तरगत वि.सं.२०५० सालमा स्थापना भएको यो एक स्वशासित र संगठित संस्थाको रुपमा रहेको छ। प्रतिष्ठानको मुख्य उद्देश्य प्रशिक्षण स्थानीय विकास कार्यसंग सम्बन्धित स्थानीय तहका व्यक्तिहरुको लागि आवश्यक पर्ने प्रशिक्षणको व्यवस्था गर्ने, प्रशिक्षण केन्द्रद्धारा सञ्चालन गरिने प्रशिक्षण कार्यक्रम सम्बन्धी अनुसन्धान गर्ने र प्रशिक्षण केन्द्रद्धारा सञ्चालन गरिने प्रशिक्षण सामग्री तयार गर्नको लागि समस्यामूलक अनुसन्धान, परामर्श सेवा तथा सूचना सेवा सम्बन्धी कार्यक्रमहरु सञ्चालन गर्ने रहेको छ।

यो प्रशिक्षण सामाग्री संघीय मामिला तथा सामान्य प्रशासन मन्त्रालयको निर्देशनमा स्थानीय विकास प्रशिक्षण प्रतिष्ठानले तयार पारिएको हो । यस सात दिने प्रशिक्षण सामाग्रीले अर्वन डिजाइन प्रशिक्षणलाई प्रभावकारी वनाउन प्रशिक्षकहरूलाई महत्वपुर्ण मार्गदर्शन हुने अपेक्षा गरिएको छ ।

प्रशिक्षण सामाग्रीको उद्देश्य

गाउँपालिका/ नगरपालिकामा हुने विभिन्न प्रकारका वस्ती विकास, पूर्वाधारहरु र भवनहरुको नीजि भवनहरु समेत डिजाइन निर्माण र अनुगमनलाई स्थानीय ठाउँ प्रासंगिक (Local context), दिगो र सुरक्षित बनाउनु हो। साथै उक्त कार्यहरुमा प्रत्यक्ष वा अप्रत्यक्ष रुपमा संकलन हुने सरकारी, गैर सरकारी, नीजि क्षेत्र तथा सर्वसाधारणलाई प्रशिक्षण गरी प्रभावकारी र गुणस्तर कायम गर्नु हो।

प्रशिक्षण सामाग्रीको बनावट

यो प्रशिक्षण सामाग्रीलाई चार खण्डमा विभाजन गरिएको छ। पहिलो खण्डमा प्रशिक्षण सामाग्री र यसको प्रयोग गर्ने तरीका (Instsruction to user) उल्लेख गरिएको छ। दोश्रो खण्डमा प्रशिक्षण योजना, प्रशिक्षण तालिका समावेश गरिएको छ। तेश्रो खण्डमा प्रशिक्षणका प्रत्येक सत्रका विषयवस्तुहरूको पाठ योजना, पावर प्वाइन्ट स्लाइडहरू र विषयवस्तुसंग संविन्धत अध्ययन सामाग्री समेटिएको छ भने अन्तिम खण्डमा प्रशिक्षण मूल्यांकनका औजारहरू समावेश गरिएको छ। यसका विषयवस्तुहरूलाई संक्षिप्तमा तल उल्लेख गरीएको छ।

१. प्रशिक्षण सामाग्रीको प्रयोग गर्ने तरीका (Instsruction to User)

यसमा प्रशिक्षण सामाग्रीको पृष्ठभूमी, यसको उद्देश्य, प्रशिक्षण सामाग्रीमा समावेश गरिएका विषयवस्तुहरु, प्रशिक्षण सामाग्री प्रयोग गर्ने तिरका, प्रशिक्षणका विधिहरु र तिनको संचालन प्रक्रिया, अध्ययन सामाग्री, प्रशिक्षण मूल्यांकनका औजारहरु, प्रशिक्षणका प्रयोगकर्ता आदि समावेश गरिएको छ। प्रशिक्षणको क्रममा सहभागीहरुले दैनिक जिवनयापनमा देखेका र भोगेका कुराह राख्दा प्रशिक्षकहरुबाट प्रतिक्रिया दिनु जरुरत हुन्छ। कतिपय अवस्थामा यस्ता छलफलका विषयबस्तु सत्रसंग प्रत्यक्ष सम्वन्धित नहुन पनि सक्दछ। तर प्रशिक्षकहरुबाट प्रभावकारी जवाफ र सत्रसंग जोड्ने कार्यको पनि आशा गरेको हुन्छ। सहभागीहरुले उठाएका बुढाँ वा लक्ष्यहरु बढी व्यवहारिक हुने भएकोले प्रशिक्षकहरुबाट सम्वोधन भई प्रशिक्षणको बेला अलि लचिलो (Flexible) हुँदा सिकाई अझ प्रभावकारी र लाभदायक हुने छ।

२. प्रशिक्षण योजना

प्रशिक्षण योजना प्रशिक्षण संचालनका लागि तयार पारिएको प्रशिक्षणको समग्र खाका हो। यसमा प्रशिक्षणका साधारण र निर्दिष्ट उद्देश्य, प्रशिक्षणका विषयवस्तु, प्रशिक्षण संचालन विधि र प्रशिक्षण सामाग्री उल्लेख गरिएको छ।

३. प्रशिक्षण दैनिक तालिका

प्रशिक्षण दैनिक तालिकामा हरेक दिनका क्रियाकलाप र विषयवस्तु र तिनका लागि आवश्यक समय उल्लेख गरिएको छ ।

४. पाठ योजना

पाठ योजना हरेक सत्र संचालनकालागि मार्गदर्शन हो। यसमा सत्रका साधारण र निर्दिष्ट उद्देश्य, सत्रका विषयवस्तु, प्रशिक्षण क्रियाकलापको विस्तृत विवरण, प्रशिक्षण विधि, प्रशिक्षण सामाग्री र आवश्यक समय उल्लेख गरिएको छ। यसमा सत्रका निर्दिष्ट उद्देश्य हांसिल भए वा भएनन् थाहा पाउनका लागि सत्र मूल्याङ्कन विधि समेत उल्लेख गरिएको छ।

५. पावरप्वाइन्ट स्लाइड

प्रशिक्षण सत्र संचालनकालागि आवश्यक पावरप्वाइन्ट स्लाइडहरु यस सामाग्रीमा क्रमवद्ध रुपमा समावेश गरिएका छन्। सत्रका साधारण र निर्दिष्ट उद्देश्य, सत्रका विषयवस्तुहरु, समुह कार्य वा अभ्यास र सो अभ्यास संचालनकालागि गर्नुपर्ने क्रियाकलाप पनि पावरप्वाइन्ट स्लाइडमा उल्लेख गरिएको छ।

६. अध्ययन सामाग्री

प्रशिक्षणका विषयवस्तु र प्रस्तुतिकरणसंग सम्वन्धित सामाग्रीहरुको विस्तृत विवरण अध्ययन सामाग्रीको रूपमा यस सामाग्री भित्र समावेश गरिएको छ । यि सामाग्रीहरूलाई प्रशिक्षण सत्रका आधारमा छुट्याई क्रमवद्ध रूपमा व्यवस्थित गरिएको छ ।

७. प्रशिक्षण मूल्यांकनका औजारहरु

प्रशिक्षणको प्रभावकारीता मापनकालागि निम्न औजारहरु समावेश गरिएको छ।

(क) प्रशिक्षण पुर्व र प्रशिक्षण पश्चात जानकारी

यस अन्तर्गत प्रशिक्षणका विषयवस्तुहरुमा सहभागिहरुको बुझाइको अवस्था थाहा पाउन प्रशिक्षणका विषयवस्तुहरुसंग सम्वन्धित प्रश्नहरु निर्धारण गरि प्रशिक्षणको सुरुमा पूर्व जानकारी र अन्तमा पश्चात जानकारी लिइन्छ। यसले प्रशिक्षणका कारण सहभागिहरुको ज्ञान र सिपमा आएको परिवर्तन मापन गर्न सहयोग गर्दछ।

(ख) दैनिक पृष्ठपोषण फाराम

हरेक दिनको अन्तमा दिनभरी भएका छलफलहरुमा सहभागिहरुको सिकाई थाहा पाउन दैनिक पृष्ठपोषण फारामको प्रयोग गरिन्छ । यसबाट सहभागिहरुले सिकेका र सिकेका कुरालाई कहाँ र कसरी प्रयोग गर्ने भन्ने बारेमा र प्रशिक्षणलाई अझ प्रभावकारी सुधार गर्नुपर्ने सुझाव पाउन सिकन्छ ।

(ग) प्रशिक्षण सुधारकालागि प्रश्नावली

यो प्रश्नावली प्रशिक्षणको अन्तमा सहभागिहरूलाई वितरण गरी उनिहरूको प्रतिक्रिया लिन प्रयोग गरिन्छ। यसबाट (१) प्रशिक्षणको समग्र मूल्यांकन (२) सहजकर्ता प्रतिको दृष्टिकोण (३) प्रशिक्षणमा उपलब्ध गराइएका पाठ्य सामाग्रीको प्रभावकारीता (४) प्रशिक्षणका विषयवस्तुको उपयुक्तता र (५) प्रशिक्षणमा प्रयोग भएका प्रशिक्षण विधिहरूको सान्दर्भिकता जाँच गरिन्छ।

प्रशिक्षण कार्यक्रमको मूल्यांकन

प्रशिक्षण कार्यक्रमको प्रभावकारीतालाई मुख्यतः चारवटा तहमा मूल्यांकन गरिनुपर्दछ। सहभागिहरुको प्रशिक्षण प्रतिको प्रतिक्रिया, उनिहरुको सिकाईको स्तर, प्रशिक्षण कार्यक्रमले सहभागिहरुको दैनिक व्यवहार र उनिहरुको दैनिक कार्य सम्पादनमा ल्याएको परिवर्तन र सो परिवर्तनको परिणाम स्वरुप समग्र संस्थाको कार्य सम्पादनमा आएको परिवर्तनलाई प्रशिक्षण प्रभावकारीता मुल्यांकनका आधार बनाइनु पर्दछ।

प्रशिक्षण सामाग्रीको प्रयोग विधि

अर्वन डिजाइन प्रशिक्षणको प्रस्तुतीलाई व्यवस्थित र पूर्ण गराउनका लागि पाठ योजनाको अनुशरण गर्नुपर्दछ। यस सामाग्रीमा व्यवस्था गरिएको पाठ योजनालाई अनुशरण गरी सहज तरिकाले सत्र संचालन गर्न क्रियाकलाप शीर्षक अन्तर्गत विषयवस्तुलाई विस्तृत रुपमा प्रस्तुत गरिएको छ। बिषय प्रस्तुती अगाडि बिषयप्रति रुची जगाउने, बिषयको महत्व दर्शाउने जस्ता कार्य प्रशिक्षक आफैले विकास गरी सत्र संचालन गर्न सक्नेछन्। प्रशिक्षकले बिषयवस्तुको अध्ययन सामाग्री राम्रोसँग अध्ययन गरी बिषयको प्रभावकारी प्रस्तुतीकरणका लागि आवश्यक दृष्य सामाग्रीको तयारी/संकलन समेत गर्न सक्नेछन्। यसका साथै प्रशिक्षकले प्रशिक्षण सामाग्रीमा उल्लेख गरिएका पावरप्वाइन्ट स्लाइड र अध्ययन सामाग्रीमा समावेश गरिएका चित्र, चार्ट, ग्राफ आदिलाई आवश्यकता अनुसार तिनको आकार विस्तार गरि प्रस्तुत गर्न सक्नेछन्। सत्रहरुको प्रस्तुतिकरणका लागि सिलिसलेबार रुपमा पावरप्वाइन्ट स्लाइडहरु समावेश गरिएको छ। प्रशिक्षणको प्रभावकारीता र प्रशिक्षण प्रभावकारीताको मापनका लागि प्रशिक्षण मूल्यांकनका औजारहरु समेत सामाग्रीमा समावेश गरिएका छन्। तिनलाई उपयुक्त तरिकाले प्रयोग गरिनु आवश्यक छ।

अध्ययन सामाग्री

प्रस्तुत सामाग्रीमा समावेश गरिएका अध्ययन सामाग्रीहरु **अर्वन डिजाइन** प्रशिक्षण सँग संवन्धित विभिन्न निकायहरुका प्रकाशन, प्रशिक्षण सामाग्री, नेपाल सरकारले गरेका नीतिगत व्यवस्थाहरु आदिलाई आधारमानी तयार गरिएको छ। यी अध्ययन सामाग्रीहरु केवल सन्दर्भ सामाग्री मात्र हुन्। यिनलाई समय समयमा अध्यावधिक गराउनु पर्दछ।

प्रशिक्षण सामाग्रीको प्रयोगकर्ता

यो प्रशिक्षण सामाग्री **अर्वन डिजाइन** प्रशिक्षणमा रुची राख्ने जो सुकैको लागि उपयोगि हुनेछ। यो विशेष गरि **अर्वन डिजाइन** प्रशिक्षण सहजकर्ताहरुलाई ध्यानमा राखी तयार पारिएको छ। तर यस सामाग्रीको उपयुक्तताको ठहर गर्ने जोसुकैले पनि यसको प्रयोग गर्न सक्नेछन्। यसका प्रयोगकर्ताले यसमा उल्लेखित विधि, प्रकृया, समय, सामाग्री जस्ता

पक्षहरुलाई हुबहु उतार्नु भन्दा यसमा उल्लेखित मार्ग दर्शन र स्थानीय परिवेश अनुसार यसलाई सहयोगी सामाग्रीको रूपमा बुझेर प्रयोग गर्नु उपयुक्त हुनेछ । स्थानीय परिवेश अनुसार यस निर्देशिकाको मुल मर्मलाई ध्यानमा राखी सहजकर्ता/प्रशिक्षकले अन्य रचनात्मक गतिविधि समेत अँगाल्न सक्नेछन् ।

प्रशिक्षण विधि र प्रयोग तरिका

प्रशिक्षकको सहजिकरणलाई व्यवस्थित गर्नकालागि पाठ योजनामा प्रशिक्षण विधिहरु उल्लेख गरिएको छ। प्रशिक्षण कार्यक्रमलाई सहभागीतामूलक र प्रभावकारी बनाउन निम्न विधिहरु प्रयोग गर्न सिकनेछ।

क) समुह छलफल

सहभागितामुलक प्रक्रियाबाट प्रशिक्षण सञ्चालन गर्नका लागि समुह छलफल एक महत्वपूर्ण विधि हो। समुह छलफलका लागि निम्न प्रक्रिया अपनाउनुपर्ने हुन्छः

- समुह विभाजन गर्दा सकभर सहभागी संख्या बराबर बनाउने, सहभागिको स्तर लाई ध्यान दिने।
- समुह छलफलका लागि विषयवस्तु किटानी गर्ने ।
- छलफलको विषय अनुसार स्थान र समय निर्धारण गर्ने ।
- सहजकर्ताले छलफल प्रकृया बताउने । जस्तैः
 - समुहमा संयोजक, प्रतिवेदक चयन गर्ने ।
 - समुहमा सबैको भनाई समेटिनु पर्ने ।
 - समुहको निचोण ठूलो कागजमा तयार गर्ने ।
 - संयोजकले समुह कार्य प्रस्तुत गर्ने आदि।
- समुहमा खुल्ला छलफल चलाउन प्रेरित गर्ने ।
- सहजकर्ताले छलफलको सन्दर्भ र विषयवस्तुलाई आधार मानी आफ्नो निष्कर्ष दिने ।

ख) खेल

खेल विधिले विषयवस्तुलाई सजिलै प्रष्ट पार्न सहयोग गर्दछ। खेल विधिबाट सिकेका सिकाईहरु चिरस्थायी हुन्छन्।

संचालन प्रक्रिया

- खेलको प्रकृति अनुसार सहभागी संख्या छनौट गर्ने । शारीरिक शक्ति प्रयोग गर्नुपर्ने खेल भए शारीरिक रुपमा अशक्त व्यक्तिलाई उसको अनुमितमा बाहिर राख्ने ।
- लैंङ्गिक संवेदनशिलताका पक्षमा ध्यान दिने ।
- समय निर्धारण गर्ने । खेललाई २० मिनेटभन्दा बढी समय दिनु उपयुक्त हुदैन ।
- खेलमा पालना गर्नुपर्ने निति नियम प्रष्ट पार्ने ।

- खेलका लागि आवश्यक सामाग्री तयार गर्ने ।
- खेल सिकएपिछ खेलबाट भएका सिकाईहरु छलफल गर्ने।
- खेलको लागि सबैलाई धन्यवाद दिने।

ग) प्रश्लोत्तर

कुनै विषयवस्तुबारे सहभागिहरुको बुझाई थाहा पाउनकालागि प्रश्न गर्ने, उत्तर लिने र सो अनुसार सहजकर्ताले विषयवस्तु प्रष्ट पार्ने प्रक्रिया नै प्रश्नोत्तर विधि हो। यसले सहभागीहरुको ध्यान विषयवस्तुप्रति आकर्षित गर्न मद्भत गर्दछ। सहजकर्ताले प्रश्नोत्तर सीपमा विशेष ध्यान पुर्याउनु पर्दछ।

घ) साना समूह छलफल

यो विधि प्रशिक्षण कार्यका सन्दर्भमा छिट्टै छलफल गरी तत्कालै विषयवस्तुको निष्कर्षमा पुऱ्याउन उपयोगि हुन्छ। २/३ जना सहभागी बीच बसेकै स्थानमा आमने सामने भई यो विधि मार्फत विषयवस्तुको निचोड निकाल्न सिकन्छ। यो विधिले सिकाईलाई मूर्त रुप दिन मद्दत गर्दछ।

संचालन प्रक्रिया

- सहजकर्ताले छलफलको विषय र समय निर्धारण गर्ने ।
- निजकैका २/३ जना सहभागिलाई आमने सामने बस्न भन्ने ।
- छलफल गर्न लगाउने । छलफलका मुख्य कुरा टिपोट गर्न भन्ने ।
- छलफलको निचोडलाई मेटाकार्ड दिई लेख्न लगाउने।
- छलफल सिकएपछि क्रमिक रुपमा सहभागी समूहलाई आफ्नो निचोड प्रस्तुत गर्न लगाउने, छलफल गर्ने, कार्ड सफ्ट बोर्डमा टास्ने ।
- सहभागीको प्रस्तुती पश्चात सहजर्ताले विषयवस्तुको सन्दर्भ र तात्पर्यता मिलाई निष्कर्ष निकाल्ने ।

ङ.) मस्तिष्क मन्थन

सहभागीले आफ्नो विचार मन्थन गरी विषयवस्तुलाई निर्णयमा पुऱ्याउने विधि नै मस्तिष्क मन्थन विधि (Brainstorming) हो ।

संचालन प्रक्रिया

- छलफलको विषय / प्रश्न प्रश्ट रुपमा राख्ने ।
- सोच्नका लागि समय दिने ।
- सहभागीहरुका विचारलाई संगठित गर्दै टिपोट गर्ने, छलफल चलाउने।
- भनाईलाई निष्कर्षमा पुर्याउने ।

च) अभ्यास

सहभागीको प्रत्यक्ष संलग्नतामा सिकाई आर्जन गर्न यो विधि महत्वपुर्ण हुन्छ। यो विधि जीवन र जगतसंग सम्बन्धित घटनामा आधारित कुराहरू प्रष्ट पार्न प्रयोग गरिन्छ।

संचालन प्रक्रिया

- सहजकर्ताले घटना वा सवाल समुह बीच राख्ने।
- विषय अनुसार समय निर्धारण गर्ने ।
- सवालका निष्कर्ष निकालन लगाउने ।
- अभ्यासबाट निकालिएको निष्कर्षलाई सहजकर्ताले छलफल चलाई अन्तिम निष्कर्ष निकाल्ने ।

ज) लघु प्रवचन

यो प्रशिक्षणको सबैभन्दा महत्वपूर्ण विधि हो। यस मार्फत विषयवस्तुलाई सहभागिहरु समक्ष सहज रुपमा प्रस्तुत गर्न सिकिन्छ। नाम अनुसारनै यो विधि मार्फत गरिने प्रस्तुतिकरण छोटो र सहभागितामूलक हुनु पर्दछ। प्रशिक्षकले एकोहोरो रुपमा लामो समय सम्म प्रस्तुतिकरण गर्नु हुँदैन। प्रस्तुतिकरणका सिलसिलामा सहभागिहरुलाई पनि संलग्न गराउंदै जानु पर्दछ।

प्रशिक्षकलाई प्रश्नः

- 9. सत्रका विषयवस्तुको राम्ररी अध्ययन गर्नु भएको छ ?
- २. सत्र सञ्चालनका लागि पाठ योजनाको अध्ययन गर्नु भएको छ ?
- ३. सहभागीहरुको पृष्ठभूमि तथा स्तरको बारेमा सोच्नु भएको छ ?
- ४. सत्रका लागि चाहिने आवश्यक प्रशिक्षण सामाग्रीहरु जुटाउनु भएको छ ?
- ५. प्रस्तुतीकरणका बुँदाहरुको राम्ररी अध्ययन गर्नु भएको छ ?
- ६. प्रस्तुतीकरणमा बढी महत्व दिनुपर्ने बुँदाहरुको निक्रयोल गर्नु भएको छ ?
- ७. प्रस्तुतीकरणमा विशेष जोड दिनका लागि आवश्यक उदाहरणहरुको चयन गर्नु भएको छ ?
- ८. प्रशिक्षण सारांशका बुँदाहरु तय गर्नु भएको छ ?
- ९. सत्रप्रति रुची जगाउन तथा सहभागीता बढाउन आवश्यक पर्ने विधिहरुको चयन गर्नु भएको छ ?
- 90. समय भित्र सत्र पूरा गर्न राम्ररी योजना गर्नु भएको छ ?
- 99. सत्र सञ्चालनका लागी आवश्यक पर्ने भौतिक सामग्रीहरु जस्तै, सेतो पाटी, फ्लिपचार्ट, खैरो कागज, मेटाकार्ड, मार्कर, मास्किङ्ग टेप, कागज, कलम, कैंची, चित्रहरुको व्यवस्था गर्नु भएको छ ?
- ९२. प्रशिक्षण हल, बसाई व्यवस्थापन, कोठाको तापक्रम, हावा, प्रकाश इत्यादिका वारेमा सोच्नु भएको छ ?

प्रशिक्षण योजना

प्रशिक्षण योजना

मोडुल/विषय	अर्वन डिजाइन Urban Design
मिति	
स्थान	नगरपालिका र गाँउपालिका
सहजकर्ता	

लक्षित सहभागीहरूः

• गाउँपालिका/ नगरपालिकाका आर्किटेक्ट, ईन्जिनियर, सव इन्जिनियर अन्य संघ संस्थाहरु र नीजि क्षेत्रमा कार्यरत प्राविधिक

साधारण उद्देश्य

 सहभागिहरुको अर्वन डिजाइन सम्वन्धी ज्ञान र सिपमा अभिवृद्धि भई गाउँ वा नगरपालिकामा हुने निर्माण कार्य र वस्ती विकासलाई दिगो र सुरक्षित बनाउन मदत्त गर्दछ।

निर्दिष्ट उद्देश्यहरूः यस प्रशिक्षणको अन्तमा सहभागीहरूले

- वस्ती निर्माण र वकास सम्वन्धी विभिन्न सिद्धान्तहरु स्मार्ट सुरक्षित जिवन्त र दिगो बुझ्ने छ ।
- शहरी विकास पूर्वाधार निर्माण र विपद् पछिको पुननिर्माणमा राष्ट्रिय तथा अन्तर्राष्ट्रिय असल अभ्यासबाट सिकेका
 पाठहरु स्थानीय स्तरका विकास निर्माण कार्यमा उपयोग गर्ने छ ।
- स्थानीय तहका दैनिक र बार्षिक कार्यक्रमहरुमा अर्वन डिजाइनको घटक (components) र प्रविधिहरु (techniques) समावेश गरी गुणस्तरीय र प्रभावकारिता बढाउने छ ।
- हाल अवस्थित वस्ती र भविष्यमा बन्ने शहर वा वस्ती विस्तारलाई व्यवस्थित गर्न चाहिने नियम कानुनहरु र संस्थागत व्यवस्था सम्बन्धी जानकारी प्राप्त गर्ने छ ।
- यस प्रशिक्षणबाट गाउँपालिका वा नगरपालिकाका विधमान समस्याहरु समाधान गर्न मदत्त पुग्ने छ ।

विधिः

- मिष्तिस्क मन्थन, समुह अभ्यास, लघुप्रवचन, प्रश्नोत्तर आदि। हरेक दिनको अन्तमा दिनभर छलफल भएका विषयवस्तुको संक्षेपीकरण गर्ने।
- दोस्रो दिन पहिलो दिन संचालन भएका गतिविधिको पुनरावलोकनबाट सत्र शुरुवात गर्ने ।
- व्यवहारिक अभ्यासको लागि आवश्यक फाराम अभ्यास सिटहरु तयार गर्ने ।

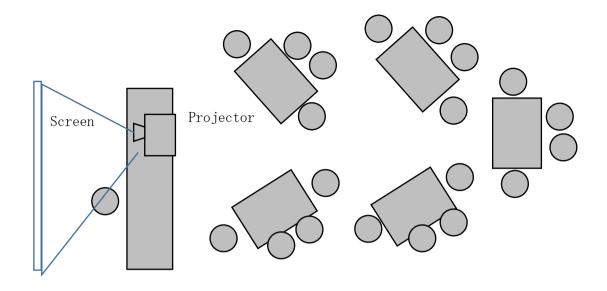
आवश्यक समाग्री, उपकरण र स्रोत साधनः

त्यापटप, एलिसडी प्रोजेक्टर, ह्वाईट वोर्ड, स्क्रिन, प्वाइन्टर, पिन बोर्ड, क्यामरा, प्रिन्टर, फारामहरु, हाजिरी रिष्टर

आवश्यक प्रशिक्षण सामाग्रीः

- १. सहभागीहरुको लागि आवश्यक सामाग्री नोटबुक, डटपेन, रेकर्ड फाईल, पेन्सिल, कटर, अध्ययन सामाग्री
- २. प्रशिक्षणका लागि आवश्यक सामाग्री ब्राउनसिट, न्यूजप्रिन्ट, वोर्ड मार्कर, परमानेन्ट मार्कर, मेटा कार्ड, ग्लू, मास्किङ टेप, कैंची, स्केल, स्टापलर, पुस पिन, पेपर क्लीप, सादा कागज, चकलेट आदि।

सहभागिहरूको प्रशिक्षण हलमा वसाइ ब्यवस्था (Training Hall Layout) :



कैफियतः

- १. प्रभावकारी प्रशिक्षण संचालन गर्नका लागि आवश्यक सूचना संकलन तथा अन्य सम्पूण कामको जिम्मेवारी आवश्यकता अनुसार निर्धारण गर्ने।
- २. प्रशिक्षण हलको उपलब्धता र सहभागी संख्याको आधारमा सहभागीहरूको वसाई व्यवस्था मिलाउने । समूहकार्य गर्न सहज हुने गरी टेवलको व्यवस्थापन गर्ने ।
- ३. धेरै जसो प्रस्तुतीकरण सामग्री अंग्रेजीमा हुन्छन् तर नेपाली भाषामा बुझाइन्छ। व्याख्यान दिने र अभ्यास र छलफल सञ्चालन गर्दा सहभागीहरूको पृष्ठभूमि र चासोलाई ध्यान दिइ संचालन गरिनेछ।



Training on Urban Design Tentative Schedule



Time/ Dates	09:00- 10:30	10.30- 11:00	11:00-12.30	12:30- 13:30	13.30 -15:00	15.00- 15.30	15.30-17.00
Day 1 [Urban design & city planning theories]	 Registration Opening and Introduction, Objectives and Norms, Pre-Test 	Tea Break	Introduction of urban design and its scope	Lunch Break	Livable city/smart city design and its major components (pedestrian friendly neighborhood, mixed use, etc.)	Tea Break	Development control, planning norms & standards and building bylaws
Day 2 [Domestic and international case studies]	Successful urban design projects international case studies	Tea Break	Urban design approach in land pooling	Lunch Break	Municipal sustainable development goals, disaster risk reduction and management and climate change	Tea Break	Post-earthquake housing reconstruction in the urban historic core and rural areas
Day 3 [Municipal planning and urban design implementation technique]	Urban design guidelines and incentive mechanism	Tea Break	Urban design techniques in public infrastructure design and implementation	Lunch Break	Debt financing for municipal infrastructure development	Tea Break	Municipal planning process and urban design approach for selection of projects
Day 4 [Review of municipal works and contextual preparation for group exercise]	Sharing of review of municipal projects & discussion	Tea Break	Sharing of review of municipal projects & discussion	Lunch Break	Discussion on possible sites, issues and detailing of the project for group exercise	Tea Break	Discussion on possible sites, issues and detailing of the project for group exercise
Day 5 [Site visit & discussion over different exercises]	Site visit & discussion	Tea Break	Site visit & discussion	Lunch Break	Group exercise & discussion	Tea Break	Group exercise & discussion
Day 6 [Brian storming on urban design exercise]	Group exercise & discussion	Tea Break	Group exercise & discussion	Lunch Break	Group exercise & discussion	Tea Break	Group exercise & discussion
Day 7 [Presentation & evaluation]	Group presentation & discussion	Tea Break	Group presentation & discussion	Lunch Break	Group presentation & discussion	Tea Break	Evaluation, Post Test and Closing

सत्र योजना

सत्र योजना

मोडुलः अर्वन डिजाइन (Urban Design)

समय ९० मिनेट

सत्रः १

विषयः शुभारम्भ, परिचय, उद्देश्य, अपेक्षा सङ्कलन, समूह मान्यता, प्रशिक्षण पूर्व जानकारी

साधारण उद्देश्यः यस सत्रको अन्तमा सहभागीहरू प्रशिक्षणको उद्देश्यबारे प्रष्टहुनेछन्।

निर्दिष्ट उद्देश्यः सत्रको अन्तमा सहभागीहरू

• एक आपसमा परिचित हुनेछन्।

- प्रशिक्षण अवधिमा छलफल गरिने मुख्य विषयवस्तुको वारेमा जानकारी पाउनेछन् ।
- विषयवस्तु वारेमा पूर्व जानकारीको अवस्था उपलब्ध हुनेछ ।

सत्रका मुख्य विषयवस्तुः

- प्रशिक्षणको शुभारम्भ
- प्रशिक्षणको उद्देश्य
- परिचय
- अपेक्षा सङ्कलन
- प्रशिक्षणका विषयवस्तु, आधारभूत नियम, जिम्मेवारी आदि
- प्रशिक्षण पूर्व जानकारी

प्रशिक्षण – सिकाई क्रियाकलाप	अवधि	प्रशिक्षण – सिकाई सामाग्री	कैफियत
 क्रियाकलाप १ शुभारम्भ सहभागीहरु र अतिथिहरुको उपस्थितिसंगै राष्ट्रियगानका लागि अनुरोध गर्नुहोस । स्वागतसिहत कार्यक्रमको उद्देश्यबारे प्रकाश पार्नुहोस् । प्रमुख अतिथिबाट ब्यानर पढी कार्यक्रमको ओपचारिक शुभारम्भ गर्नुहोस् । अतिथिहरुबाट कार्यक्रमको सफलताको शुभकामना मन्तव्यका लागि अनुरोध गनुहोस् । कार्यक्रमको अध्यक्षबाट शुभारम्भ मन्तव्यसिहत सत्र विसर्जनका लागि अनुरोध गर्नुहोस् । 	२४मिनेट	मेटाकार्ड, व्यानर,	अतिथिहरू र अतिथिहरूको मन्तव्य व्यवस्थापन अवश्यकता अनुसार गर्नुहोस् ।
 क्रियाकलाप २ परिचय सबै सहभागी, सहजकर्ता (प्रशिक्षक) र अन्य उपस्थित व्यक्तिहरुलाई आफ्नो नाम, ठेगाना, पद, संक्षिप्त कार्य अनुभवसहित आफ्नो परिचय दिन लगाउनुहोस् । 	१५ मिनेट		
 क्रियाकलाप ३ अपेक्षा सङ्कलन सहभागीहरूलाई प्रशिक्षणबाट गरिएको अपेक्षालाई मेटाकार्डमा लेख लगाउनुहोस् । मेटाकार्डहरूलाई एक एक गरी पढ्दै ब्राउन पेपर वा बोर्डमा टाँस्नुहोस् । आएका अपेक्षालाई एके किसिमका आसय भएका कार्डलाई एके ठाँउमा राख्रुहोस् । प्रशिक्षणको विषयवस्तु र सहभागीको अपेक्षा मिलान गर्नुहोस् । सहभागीहरूबाट आएका अपेक्षाहरू के कित हदसम्म यस प्रशिक्षणले सम्बोधन गर्न सक्छ भन्ने प्रष्ट पार्नुहोस । 	१५ मिनेट	मेटाकार्ड, मार्कर, पुस पिन, ग्लु स्टीक, मास्किङ टेप, ब्राउन पेपर	यदि सहभागीबाट विषयवस्तु भन्दा भिन्न अपेक्षाकार्ड आएमा अलग राख्रुहोस् ।
कियाकलाप ४ विषयवस्तुको जानकारी सहभागीहरुले ल्याएका अपेक्षाहरुलाई मिलान गर्दैं प्रशिक्षणमा छलफल गरिने विषयवस्तुहरु जानकारी गराउनुहोस ।	५ मिनेट	ब्राउन पेपर, मार्कर, न्यूजप्रिन्ट पेपर	

प्रशिक्षण – सिकाई क्रियाकलाप	अवधि	प्रशिक्षण – सिकाई सामाग्री	कैफियत
 क्रियाकलाप ५ समुह मान्यता, जिम्मेवारी आदि प्रशिक्षण प्रभावकारीताको लागि हरेक दिनको प्रशिक्षण अवधिमा समूह मान्यतालाई सहभागीहरुसंग छलफल गरी न्यूज प्रिन्टमा लेख् िपालना गर्न लगाउनुहोस । आवश्यकता परेमा विभिन्न जिम्मेवारी बाँडफाँड (रिपोटिङ, समय व्यवस्थापक, मनोरञ्जनकर्ता आदि) गराउनुहोस् । 	५ मिनेट	ब्राउन पेपर, मार्कर, न्यूजप्रिन्ट पेपर, पावरप्वाइन्ट स्लाइड	
 क्रियाकलाप ६ प्रशिक्षण पूर्व जानकारी सहभागीहरुलाई प्रशिक्षण पूर्व जानकारी फाराम वितरण गर्नुहोस् । उक्त फाराम कसरी भर्ने सबैलाई स्पष्ट पार्नुहोस् । सबै सहभागीहरुबाट फाराम संकलन गरी सकेपछि यसबाट आएको नितजालाई हामी प्रशिक्षणको अन्तमा गरिने पश्चात जानकारीको नितजासँग तुलना गर्नेछौं भन्नुहोस । 	१० मिनेट	प्रशिक्षण पूर्व परीक्षण फाराम	
 क्रियाकलाप ७ प्रशिक्षणको साधारण उद्देश्य, निर्दिष्ट उद्देश्यहरु, प्रशिक्षण विधि र प्रशिक्षण तालिका प्रशिक्षकले प्रशिक्षणको बारेमा फ्लीप चार्टमा तयार पारेको प्रशिक्षणको साधारण उद्देश्य, निर्दिष्ट उद्देश्यबारे बताउनुहोस् । प्रशिक्षणका विधिहरु जानकारी गराउनुहोस् । प्रशिक्षण तालिकाको जानकारी तथा तालिका वितरण गर्नुहोस् । 	१० मिनेट	ब्राउन पेपर, फ्लीप चार्ट, प्रशिक्षण तालिका	
कियाकलाप ८ सत्र संक्षेपीकरण र अग्रसम्बन्ध ■ समग्र प्रशिक्षण सहभागितामूलक ढंगबाट अगाडि बढ्ने कुराको अवगत गराउनुहोस् । ■ दोश्रो सत्र सम्बन्धी जानकारी गराउनुहोस् ।	५ मिनेट		

Sessional Plan

Module: Session: 1-II
Session subject: Introduction of urban design and its scope Time: 1h30 m

General objectives

The main objectives of this session is twofold:

- [a] to make participants aware about new emerging subject of urban design and its scope;
- [b] to make participants understand the roles of urban designers

Specific objectives

At the end of this session, the participants will

- [a] understand the emergency of urban design profession acting as a bridge between architecture and urban planning;
- [b] comprehend the scope of urban design;
- [c] learn various elements of urban design; and
- [d] realize the future prospects of urban design in Nepal

Main contents of the session

Training/teaching activities	Time duration	Teaching materials	Remarks
Activity 1: Introduction of the topic	1 min	Introduction of urban design and its scope Introduction of urban design and its scope Session I Proportion of urban design and its scope Session I Proportion of urban design and its scope Session I	Introduction, scope and elements of urban design
		Exxx Mita.org.np@gmail.com Whose wrest/des.org.np (0)psis on teaching Broad-day Security MARKER.	
Activity 2: Specific objectives and expectation of learning by participants	3 min	At the end of this session, participants will [a] understand the emergency of urban design profession acting as a bridge between architecture and urban planning; [b] comprehend the scope of urban design; [c] learn various elements of urban design; [d] realize the future prospects of urban design in Nepal	At the end of the session, participants will [i] understand the emergence of urban design profession acting as a bridge between architecture and urban planning, [ii] comprehend the scope of urban design, [iii] learn various elements of urban design, and [d] realize the future prospects of urban design in Nepal
Activity 3: Show participants two planned areas [Sinamangal land pooled and Kuleswore housing estate] and ask them to describe	3 min	How do you evaluate the planned areas? Planta Colorida Planta Colorida	Discuss with participants views and thinking

the plans and built form

Activity 4: Show participants two other settlements [Historic core area and recently developed haphazard area] settlement patterns and townscape and ask them to describe what they see in the pictures

2 min



Discuss with participants views and thinking

Activity 5: Explain various salient features of historic settlements of Kathmandu valley. Also explain them the integrated water infrastructure developed at that time for the whole town and agriculture land

2 min



 $\overline{2}$ min

are the differences between traditional own & newly developed area?

The elaboration includes [i] allocation of housing in the towns, [ii] street network and open space hierarchy, [iii] socialization space and public amenities, and [iv] various festival routes and the way of celebration. The integrated water infrastructure includes water brought from the foothills via Rajkulo, leading to big ponds to acidifiers finally feeding to sunken water spouts, used for multiple purposes

Elaborate the three different settlements [historic town, planned area and haphazard growth area] in terms of built form, community spaces and facilities, norms and institutional framework to manage them and contextualism. In the historic town, different elements such as urban blocks, street network and open space hierarchy including architecture of buildings are well integrated supporting each other. Moreover, they are contextualism – using locally available building materials and construction technology. Planned area is limited to land development with provision of vehicular access to each plot. They are not linked with the buildings and their uses in the plots. Haphazard growth area does not have all these qualities available in the historic towns. Similarly, there was well integrated water infrastructure system used for both agriculture and urban areas. However, in the

Activity 6: Summarize what participants explain about earlier plans and townscape. Also, differentiate the three different settlements in their qualities


Activity 7: After sensitizing the participants mind, define the urban design and its important features $2 \min$



planned and haphazard growth areas, provision of infrastructure is on incremental basis without any planning.

Based on earlier elaboration, it will be easy to defined urban design as a profession bridging urban planning and architecture. It focuses on built form (relationship between different elements of the settlements), human components and considers contextualism. It also requires legislation and institutional framework to enforce planning and design rules and regulations by individuals and community.

Activity 8: Show the two slides of modern buildings and town planning as well as parking lots and vehicular movement and ask participants what they understand from the pictures 2 min



Failure of modern urban planning is due to multiple reasons: segregation of land use, public spaces occupied by vehiclular movement and parking thereby increasing crimes in the cities, wastage of petrol and time for long commuting whereas modern architecture has failed due to considering architecture as designers' fantasy without linking to the past, site and surrounding context and above all needs of inhabitants.

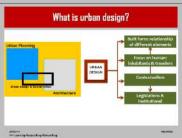
Activity 9: link the participants view with multiple reasons of failure of modern architecture and urban planning

2 min Differences in three sett

Historic town	Pfanned area	Haphazard growth area
Hoëste: planning 6: design 8: Innovative built form: Buildings, vireets and public equates are integrated in clesign:	Limited to plotting with rehicular access to each plot only. Relationship inclong among different elements.	Haphazard built form without any well define direlationship among different elements.
Focus on people: Socialization space, public/ community infrastructure	Focus on parceling of plats. rather than people or community	Focus on individual plot or house rather than community
Norms and inertiations: Socializonmunity bouding through calabilism of festivals, into all and caltural belief with guth system	Building bylaws but west enforcement	Building byliwn but weak enforcement
contextualism: Locally available building materials and construction technology	Absence of contextualism	Absence of contextuation

As a result, the new cities planned as per modern planning and architecture have characteristics of dead city, wastage of energy and resources, public spaces as no man's land, increase in social crime, anti-humanism built form and architectural zoon.

Activity 10: Show the slides with multiple definition of urban design 2 min



As urban design deals with built form, the product of socio-economic, political and cultural dimensions, it has multiple definition: designing cities without designing buildings, second order design, creating design/ decision framework for other professions [architects, engineers, municipal engineers, etc.]. It focuses on human components and is research and analytical based

Activity 11: Show the slide of initiation of urban design program and its spread in global level 2 min



Urban design program was first started at Harvard university in USA in 1960s and subsequently many universities in Europe started offering the program during 1970s. However, it was only in 1980's and early 1990s' urban design study was started in Asia. In Nepal, this program [urban design and conservation] was started at Khwopa Engineering College from 2007 and the only institute offering this program in Nepal

Activity 12: Show the slide elaborating scope of urban design 2 min



In fact, urban design profession lies in between urban planning and architecture. Planning basically focuses on resource allocation and policy basis whereas urban designers deals with housing, new towns, CBD, urban renewal, conservation, development control, streetscape, signage and so on at building, urban block, neighborhood, community and city levels. It facilitates many designers [creating products] for coordinated overall design framework.

Urban design's domain is mainly

Activity 13: show the slide describing relationship of urban design with architecture and urban planning 2 min Failure of modern architecture

Dead city – streets middy for vehicular traffic and buildings with blanks wells:
 Waslage of energy and reconsces. Inling, working and shapping places are far array and not possible without case;
 Prutilic space as weake or an oral stands—Space Streets in buildings, and other upon spaces created for community as not functional and people do not use them.
 Social orinia increases – the built form and at recticape encourages such activities;
 Architectural ann—many admint to Addings, but without colerent, visual and functional relations.

public with clients single or multiples, working at local, urban and city levels. It relies on urban design guidelines and incentive mechanism for creating enabling environment for individuals and communities for creating a desirable environment

Activity 14: Show the slides of scale of urban design 2 min

2 min

Multiple definition of urban design

Designing oftes without designing buildings [Innathen Barnett, 1960]

Secund order design [IR Variaki (George, 1987)]

Involves endoing but not authoring the built environment "Inchest shiftler, 1980]

To create built environment by policies, programs and guidelines inther than by blue prints that specify-shape and location in detable [Kevin Lyndin, 1981]

Process of designing and shape is form, shape an character for groups of bisidings, to which englishes heads and the rikes, towers and stages. Econs an intumin component intelling physical development with vasionalization and exceeding the control of the physical configuration with processing the stage of the physical proving proving the physical proving the physical proving proving the physical proving the physical proving physical proving the physical phys

Urban design can be applied at variety of scales: site, block, centre, district, cities, metropolis as well as street, corridor, landscape, signage, etc. It basically operates at three scales: the region [city and town], neighborhood [district and corridor] and the blocks [streets and buildings]

Activity 15: Show the slides describing elements of urban design Urban design: 2nd order design

Broadly speaking, urban design deals with three elements: building level, public amenities and infrastructure and town and city design. It elements also include building, public spaces, streetscape, landscaping and transportation.

Activity 16: Show the slides of urban design projects with variety of scale and elements 2 min



Urban design projects includes new town development along the waterfront on reclaimed land, public space creation along the water's edges and pedestrian friendly district. It also includes renewal by converting highway into greenery parks, development of public park and greenery over the streets extending towards surrounding building complexes, conversion of local areas between the buildings into a public spaces with street furniture

Activity 17: Show the slides indicating future prospects of urban design in Nepal 2 min



Future prospects of urban design in Nepal is enormous. There are 293 municipalities and they need efficient settlements. The future scope is of three types: Conservation of historic settlements, provision/improvement of public

amenities and infrastructure and new area development through land pooling or other means.

Activity 18: Take home message from the session

2 min

Aspect	Architecture	Urban design	Urban planning
Focus	Individual building/ structure	Public space and community facilities	Land use and transportation
Domein	Private	Public	Public
Client	Single	Single/Multiple	Multiple
Scale	Local site/building apecific	Local or urban/city level	Urbanjregional leve
Volume	3D	30	10
Development control	Building code/ act bylaws, etc.	Urban design guidelines	Planning laws, zonings, etc.
implementation	Private sector	Public/private partnership	Public sector

Historic settlements in Nepal are well designed compared to recent planned areas or haphazardly growth areas. It is a new profession emerged to link urban planning and architecture. Its works at various scale ranging from building to the whole city design. Its elements include cities, towns, districts, neighborhoods, streets, public spaces and buildings. The prospects of urban design is very high in Nepal.

2 min

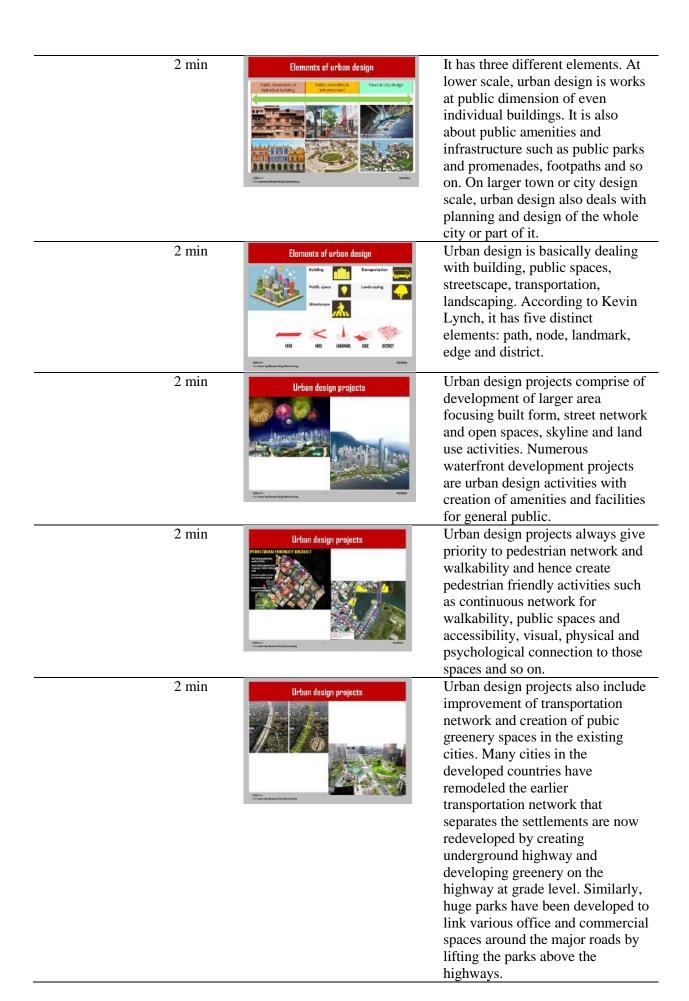


Urban design can be applied at variety of scales. In terms of areas, it can be site, block, centre, district or neighborhood, cities or metropolis. Similarly, in linear systems, it has street, corridor and other natural system.

2 min



Broadly speaking, urban design operates at three different scales: city and town in the region, district and corridor in the neighborhood and streets and buildings in the blocks.



2 min Similarly, many cities have Urban design projects dedicated their vehicular streets for pedestrian and walkability at least one day in the months (or week) by stopping vehicular movement completely. People do enjoy the streets for socialization, playing and other activities. In other cases, the footpaths have been made pedestrian friendly by adding various amenities. Urban design approach is required 2 min in conservation of historic settlements in Kathmandu valley as well as outside the valley in Nepal through identification of heritage values to be conserved and modern amenities and facilities required for present day life. 2 min Public amenities and infrastructure improvement in the existing cities or municipalities is possible through urban design techniques by developing guidelines and incentive mechanism. Mobility and traffic jams can be addressed by intervening on land use density and transportation modality including converting urban streets into pedestrian friendly. 2 min Urban design technique is also Future prospects of urban design in Nepal essential in development of new towns, smart city and land pooling process in Nepal. For instance, the land pooled area needs to be integrated with surrounding areas in terms of land use, density and connectivity. Formation of urban blocks, street network and location of public spaces should be finalized first before developing the individual plots. 30 min Activity 31: Participants can be further Thank you and any question? questions answers educated through discussion over time question-answer session, as they might have many queries after listening the lecture.

Sessional Plan

Module: Day-session: 1-III Session subject: **Livable/smart city design and its major** Time: 1h 30m

components

General objectives

The main objectives of this session is twofold:

[a] to learn various features of a smart and livable city; and

[b] to check if the historic towns of Kathmandu valley qualify for smart and livable city or now.

Specific objectives

At the end of this session, the participants will

- [a] understand the diverse nature of municipalities (and province) of Nepal;
- [b] learn about various principles of urbanisam, livable cities and smart cities including their components and to relate them to the historic towns of Kathmandu valley; and
- [c] know the possibility of converting existing cities, towns and settlements into livable and smart

Main contents of the session

Training/teachi ng activities	Time duration	Teaching materials	Remarks
Activity 1: Introduction of the topic	2 min	Livable/smart city design and its major components Day-session I-II ### 1977(8)-5932004, 5933051 E199 ### 1977(8)-5932004 E199 ### 1977(8	Elaborate the session topic: livable/smart city design and its major components
Activity 2: Specific objectives and expectation of learning by participants	2 min	Specific objectives Specific objectives At the and a first section, participants with [-] unsharmant the diverse neutral of man dujotiles (said prochosal) in stead; [-] in when and the diverse neutral of man dujotiles (said prochosal) in stead; [-] how these tracking procipies of other terms, builds sites and man of state including that compounds and relates than in the site as some of hatter each undependent of a state of the state including that compounds and relates than the site in the site as some of hatter each undependent of converting existing sites, foreign or settlements later health and area to settlements later health and area to settlements and area to settlements later health and area to settlements and area.	The specific objectives of this session are to understand the diverse nature of municipalities (and province) in Nepal in terms of area, density and capacity, to learn about various principles of urbanism, livable towns and smart cities including their components and to review the historic towns of Kathmandu valley and to explore possibility of converting existing towns and cities into smart one.
Activity 3: Ask participants at least three different questions	3 min	What are you opinions on these issues? What is the impact on whan development due to diverse rature of sensiopalities and province in impact Are histories aftermented in followance under an area of since: In the packets is improve the conting unit private is up to want a too! How do you make or ongoing united the department a plot want a too! How do you make or ongoing united the department a plot want in Cathesian for and other region when rand subserve, now how intervelopment, with:)	Participants will be asked for their views on some issues: [a] what is the impact on urban development due to diverse nature of municipalities and province in Nepal? [b] are historic settlements of Kathmandu valley livable and smart? [c] is it possible to improve the existing settlements up to smart ones?



Urbanization in Nepal is not largely due to an economic structural transformation but mainly because of political decision of increasing number of municipalities by extending town's geographical areas. There was only 10 towns with 2.9% urban population in 1954 which was increased up to 293 municipalities with 62.37% of total population living in the municipalities by 2018.

2 min



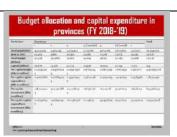
Provinces in Nepal have diverse characters. Province 2 houses 77 number of municipalities whereas Province 6 (Karnali) has only 25 number of municipalities. However, in terms of total municipal areas, this province has 6014.74 sq. km, comparable to that of province 2 with 6753.78 sq. km.

2 min



Also, municipalities even in the same province have great variations in terms of population, area coverage and density. For instance, Biratnagar is the largest city in terms of population (214,663) and density (2787.83 per/sq. km) in province 1 whereas Madi municipality has only14,470 population and Solo Dudhkunda municipality has just 38.62 persons/sq. km of area in the same province. Similarly, the Thuli Bheri municipality of Province 6 (Karnali) has only 19.86 per/sq. km of area, compared to 975,453 per/sq. km of area in Kathmandu metropolitan city. Such variations will have multiple implications in provision of infrastructure, their cost and utility charges to be paid by citizens.

2 min



Due to diverse nature of population, density and area coverage by municipalities in different provinces, the per capital investment and per sq. km. expenditure have also been found a great variation. For instance, per capita expenditure as per budget allocated in provinces in fiscal year 2018-'19 reveals that Karnali province has NRs. 1.30 million expenditure per capita compared to NRs. 0.27 million in Province 2. Similarly, per sq. km investment of NRs. 37.97 million was the lowest figure and of NRs. 304.19 million in Province 2 was the highest figure.



The concept of new urbanism and green urbanism has emerged during 1980s and it has focused on past successful model: walkable blocks and streets, mixed use and accessible public spaces, all human scale design. There are at least ten principles of new urbanism: walkability, connectivity, mixed use and diversity, mixed housing, quality architecture and urban design, traditional neighborhood structure, increased density, green transportation, sustainability and quality of life. Similarly, green urbanism can be achieved through consideration of energy and materials, socio-cultural features, water and biodiversity and urban planning and transport.

2 min



During the 1990s the concept of livable city has also emerged with the aspects similar to new and green urbanism. It is based on five fundamental aspects: robust and complete neighborhoods, accessibility and sustainability mobility, a diverse and resilient local economy, vibrant public spaces and affordability. Well designed and compact city is desirable which allows people to walk to school and work, to stores, parks and restaurants along with access to good sanitation, water, clean air, safer and affordable housing and healthy foods.

2 min



Other study shows 5 Es of livable cities: economic competitiveness, environmental sustainability and resilience, equity and inclusiveness, enablers and engagement.

2 min



With development and advancement of science, technology and telecommunication, the concept of smart cities has emerged around 2000s. It has six founding principles: smart economy, smart environment, smart government, smart living, smart mobility and smart people. It is a resilient city too, that is technological enabled, connected and agile to address 21st century environmental, social and economic challenges.



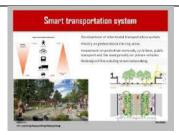
In addition to six dimension of smart city, there are about 28 characteristics. Smart economy includes economic growth and value creation, innovative economic growth, equitable wealth distribution and entrepreneurship whereas smart living comprises of safety and security, low carbon lifestyle, housing quality, educational quality, health conditions and cultural facilities.

2 min



Smart cities require walkability, connectivity and mixed uses. About 10 min walk is considered acceptable. Street networks should connected different hierarchy of streets: boulevards, streets and alleys. Mixture of residential, retail and office within neighborhood is desirable whereas diversity of people promotes safer neighborhood: mixture of single family and multi family dwelling units.

2 min



Smart transportation system requires intermodal transportation with priority on pedestrians in the city areas. Investment on pedestrian network, cycle lane, public transport and the least priority on private vehicles are expected. And redesign of the existing street network is also required to make them smart.

2 min




Many cities in developing countries have used dedicated bus lanes as smart mobility, which discourages use of private vehicles. Such practice has been successfully carried out in many cities in Philippines, Indonesia and many south American cities.

2 min



Many existing cities have modified the earlier transportation network and converted the huge space occupied by vehicles into public gardens as the case in Boston, USA. Similarly, encroachment of river system in the recent past for construction of flyover and road network in South Korean has been revived by dismantling the flyover and other structure built over the river and developing river edges with greenery and pedestrian network.



2 min

2 min

Numerous flyover and huge transportation network built in Seoul during 10th Asian Games in 1986 have created new set of urban problems but failed to contain traffic jams. As a result, many of those flyovers were dismantled by 2002 when the South Korea along with Japan organized the World Cup.

Numerous street junctions and traffic islands including river edges have been converted into greenery, all dedicated to pedestrians in Seoul. Such activities have been possible due to development of mass transit system, improvement of public transport and decentralization of business activities from congested areas into peripheral zones. However, in Nepal we have been widening the road network without improving public transport system, reduction of density and regulation of land use and so on.

Many vehicular streets in various cities in different countries have been converted into pedestrian friendly street through formation of dedicated cycle lane, widening of footpaths, greenery and plantation and so on, which have shown positive results in terms of pollution reduction, local business improvement and above all reduction of crime rates due to increased number of pedestrians outside the buildings.



Many cities in Europe and East Asian countries have remodeled their street network and transportation mode emphasizing cycling and use of public transport to maintain social distance during covid pandemic.

Green public open spaces

Many cities have developed diverse type of greenery public open spaces to cater various age groups. Such public places have been created along the roadside, between two housing complexes or in the vicinity of commercial and office complexes.




Historic towns of Kathmandu valley developed during Lichhavi and malla period have numerous features of today's smart cities. Those towns are of three types: principle cities of Kathmandu, Patan and Bhaktapur, four peripheral towns (that also have listed into the world



heritage site by UNESCO) that have been enlisted into the world heritage tentative list and the remaining rural 'newari' settlements.

Those towns have smart living. The settlements were placed an elevated land (tar), not useful for agriculture. They have homogenous town with heterogeneous people living in harmony. The centre location is always either palace or major temple, surrounded by high caste people and subsequently living by other caste people. The town growth was limited by keeping 'astramatrika' at eight peripheral areas.

2 min



The town form is always compact and housing location is determined by position of palace or major temple. For instance, the settlement of Chovar in Kirtipur was developed around Adinath Temple with Shakyas and Tuladhar living next to the temple, and Maharjan and Goopali community and following them further away from the temple. The courtyard type of housing helps to achieve high density and forms a safe community spaces enclosed by houses.

2 min



As the town economy was based on agriculture in the past, it was essential to have continuous supply of water. For that, they have developed innovative water infrastructure system called 'rajkulo', a canal brought from the mountain foothill to the town centre. This system has two functions: irrigating agriculture land in the rural areas and providing continuous water supply through sunken stone spouts, which were supported by aquifers and huge ponds as storage of water.

2 min



The streets and open spaces have three hierarchy as per their locations and functions. Major open spaces are located around palaces known as 'Durbar square,' whereas market squares are located along the junction of major streets and 'residential courtyards' within neighborhood quarters are the third typology of open space. Similarly, streets have three types: major festival route for gods, other streets for human and streets along the peripheral of the towns basically dedicated for death or funeral procession.




The public spaces just around the houses were used for socialization: washing cloths, doing carpenters and drying off vegetables and grains. Similarly, streets are not only for movements of goods and people but they are also stage for watching various festivals and rituals, which ultimately bonds communities of different caste (professions) living in different locations.

2 min



Those historic towns used to be environmentally sustainable too. Most of the waste produced were of biodegradable and used in the agriculture field. During festivals, people generally used locally made plates of leaves for eating. The kitchen waste in some houses were collected in a small pit digged just below the stair on the ground floor.

2 min



Building materials and utensils used for daily lives were often made from agriculture product. For instance, sun dried brick with mud mortar for walls and woods for flooring and roof covered by thatched all are naturally available. Moreover, they also used utensils for storing foods, water and other daily purposes made from mud and threads, which can be easily managed. Cow dung with straw were prepared in circular shape and dried off in the sun to born for cooking.

2 min



Similar living style and economic base of the town, use of locally available materials and limitation of construction technology all have led to formation of an architecture having unifying elements: dominating sloped roof, brick exposed vertical façade, horizontal band between floors and decorative wooden doors and windows.

2 min



Maintenance of pubic monuments and infrastructure in the past were maintained and operated through social institute known as 'guthi system' and through celebration of festivals. Religious belief and spiritual values also helped to keep infrastructure clean and safe. Many annual festival celebrated through community participation have components of maintenance and operation. For instance, Sithinakha festival is celebrated in the dry season of June-July by cleaning water bodies,

canals and drainages thereby ensuring smooth function of water infrastructure even during hot and dry seasons. Similarly, 'Pahacharhe' festival is also celebrated before the summer by cleaning courtyards and waste dumping sites and those wastes are directly taken to the agriculture field. It has double functions: cleaning the public spaces and environment in the residential neighborhoods and at the same time adding compost fertilizers in the field before cultivation.

2 min



However, rapid urbanization and haphazard urban growth, concentration of business, administrative, political and social and emergency facilities and adaptation of centralized policy by successive governments in the past has resulted in rapid transformation of the traditional towns and society with creation of multiple problems, which are yet to be resolved. Earlier public spaces have been converted into parking lots, rivers systems into sewer lines and traffic congestion thereby creating environmental pollutions has become daily phenomenon.

2 min



Municipalities in Nepal have diverse characters in terms of area, population, density, topography and capacity and hence they present a diverse nature of challenges in urban development. New urbanism, livable settlements and smart cities have many common denominators: housing and living, economy and environment, transportation and mobility including smart people. Historical towns of Kathmandu valley of the past used to have many qualities of today smart cities. However, they have been under rapid transformation thereby destroying those features.

25 min



Any question, elaboration and explanation?

Sessional Plan

Module: Day-session: 1-

IV

Session subject: **Development control, planning norms and building** Time: 1h 30m

bye-laws

General objectives

The main objectives of this session is twofold:

[a] to learn about overall concept of development control; and

[b] to understand the prevailing planning norms and standards as well as building bye laws in Nepal and their limitations.

Specific objectives

At the end of this session, the participants will

- [a] understand the overall concept of development control in regulating urban growth of cities;
- [b] learn about planning norms and standards practiced in Nepal; and
- [c] comprehend the prevailing building byelaws and its various clauses including emerging issues in building construction and planning regulations.

Main contents of the session

Training/teachi ng activities	Time duration	Teaching materials	Remarks
Activity 1: Introduction of the topic	2 min	Development control, planning norms and hullding bye-laws Day-session I-II From 197(b)-550004,503055	This session basically deals with development control, planning norms and standards and building byelaws. It will cover both national cases and international experiences.
Activity 2: Specific objectives and expectation of learning by participants	2 min	Specific objectives At the end of this sension, participants with [2] understand the operationness of development control in regulating unbangeouslis of dises. [5] beam alone of basedy norm and transfer to practice in the participations. [6] (comprehend the proceding baseding toped participation of the vortice chance including where give to exercise baseding construction and describing any participations.)	At the end of this session, the participants will understand the overall concept of development control in regulating urban growth of cities, learn about planning norms and standards practiced in Nepal and comprehend the prevailing building byelaws and its various clauses including emerging issues in building construction and regulations.
Activity 3: Ask participants at least three different questions	5 min	What are you opinions on these issues? What type of planeing rigidations are building bytakes don't in Kingdi? Do you thin removagabilise in fitted hand feeling, were rise and inheatractive granishman, you planeing strategin and publishes. Whe provide generally do not follow heliding before experially in Kichinsonk, valley and other major close? In these attems way to registed building constructions and unboing possible better way settlers there halfing bytakes select?	Ask the participants views on various issues: what type of planning and building regulations are known to them? Municipalities in Nepal have facilities, amenities and infrastructure provisions as per planning norms and standards?, Why ordinary people generally do not follow building bye laws especially in big cities? And is there another way to regulate building construction and urban growth in Nepal/



The concept of development control is to regulate use and form of development as per planned scheme for development of land and buildings and any material change in the use of existing buildings or land. It forms an integral part of the planning practice. It intends to regulate the growth and development, character, fabric and personality of a city through regulations and guidelines aiming to achieve public health and safety, convenience, economic growth and provision of efficient amenities and facilities.

2 min

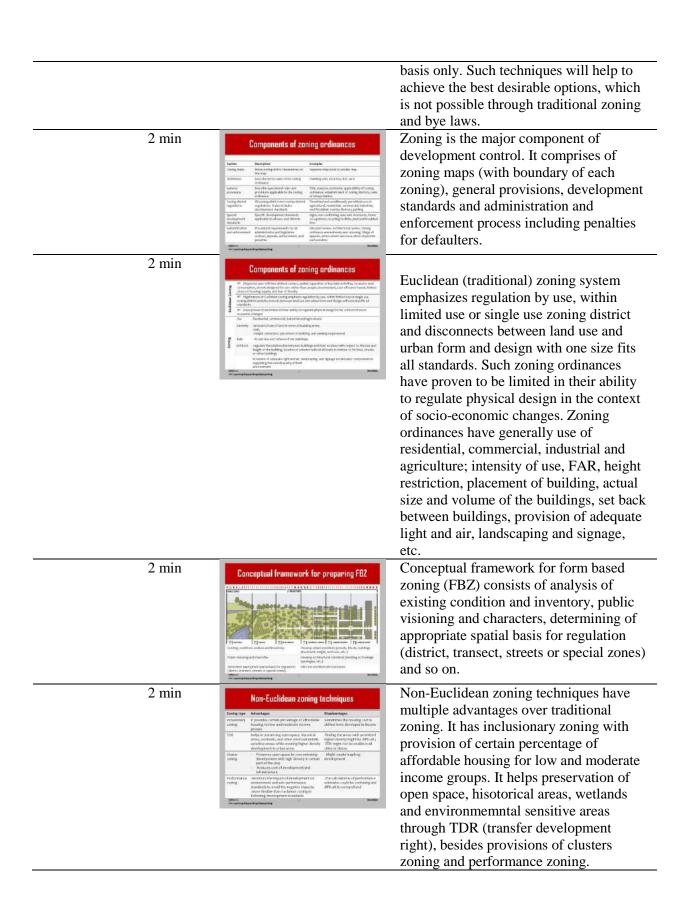


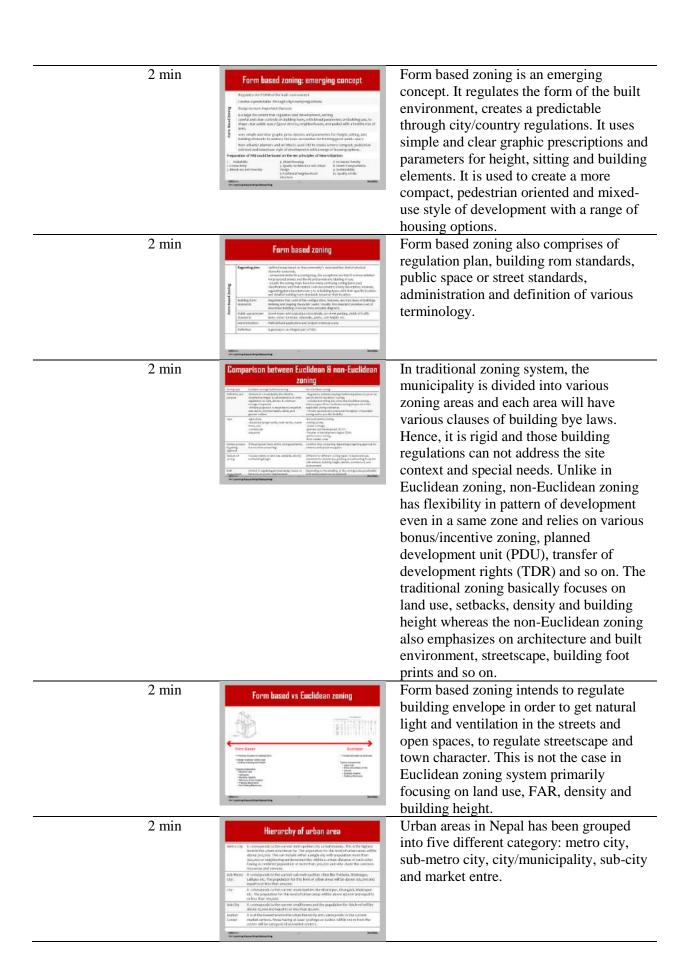
Development control often comprises of development plans that explains the objectives and how future developments are to be achieved. It also includes a set of planning and building regulations aiming to guide the city in a planned and orderly manner. Development control has basic elements of master plans (zonal plans and detailed development plans), land use and building use, ground coverage, FAR, set back, open space, height and number of story, parking requirement etc. for various developments on land and for various categories of buildings.

2 min



Development controls basically rely on planning regulations and building bye laws, both are legal documents and their various clauses are mandatory for all (individual and institutions). Construction works are monitored and defaulters are punished. Local plans and infrastructure provisions are carried out based on planning standards and norms, besides contextual study of the city. However, these mandatory regulations are statistics and can not address the dynamic nature of society, city and fast changing of lifestyle and city economy. Hence, instead of relying on those mandatory rules, urban design guidelines are often prepared to address the site context and present day needs. Though they are not mandatory, they are prepared under the consensus of participating stakehodlers and in many cases, they are linked with incentive mechanism to encourage individuals to follow design guidelines. For newly developed areas such as waterfront areas, land pooled area or special zoning areas such as world heritage zone, form based zoning is often used on site and context







For infrastructure norms and standards for Market Centre (above 50 shops), the road will be collector street and local streets with ROW 14m and 10m respectively. At least 1m setback is required and the footpath can be of 2m wide, if possible can have 1.5m wide cycle track in collector road. Such norms and standards have also been given for other infrastructures: physical, social and economic.

2 min



Building bye laws in the Kathmandu valley were formulated around 2034BS as a part of implementation of Physical Development Master Plan of Kathmandu Valley 1969. It was revised in 2050 aiming to regulate rapid urbanization and haphazard urban growth. Again, KVDA prepared building byelaws for municipalities and emerging towns within Kathmandu valley in 2064BS and many municipalities of the valley at present have refined this regulation to prepare each municipal's own. After the earthquake I 2015, the Ministry of Urban Development came up with a general building regulations in 2072 BS especially for those newly established municipalities.

2 min



The building bye laws of 2034 basically had prescriptive clauses of ground coverage and building height restriction with maximum ground coverage of 90% for minimum plot of 2 anna. However, provision of FAR along with the concept of light plan was introduced in 2050 BS bye laws. The 2064 BS bye laws added areas like Pashupati area, Narayan Hiti palace area by restriction construction around these settlements. The building bye laws of 2072 BS has minimu road width of 6m with setback of 1.5m and other provision targeting earthquake safety of the buildings.

2 min



In the revision of this bye laws in 2073, additional clauses under 14 have added targeting historic settlements of the Kathmandu valley. It has minimum conditions required for declaring any settlements as heritage settlements. As per this regulation, the allowed floor to floor height is 2.4m and maximum height of 35 feet including roof coverage.




This regulation requires 30-45cm height of plinth level with minim attic head room of 1.2m. The structure can be either traditional, confined masonry or hidden RCC frame structure. Windows shall be of odd numbers and shall have minimum width of 2' 6". In case of lattice window, it can not be bigger than 3' X 3'.

2 min



The roof can have only maximum of 33% of flat terrace and traditional struts to support roof projection up to 90 cm wide. Also, overhead water tank, solar panels and mechanical equipment shall not be visible from public spaces.

4 min




There are numerous urban activities going and the prevailing building bye laws simply fail to address them. For instance, haphazard vertical division of traditional houses and then renovation of part of them by creating new door and window openings by dismantling part of load bearing walls, addition of RCC floor on load bearing brick in mud mortar masonry walls, etc, are a common pheromone. They are responsible for increasing earthquake vulnerability, but the prevailing regulations cannot address such issues. In addition to these, the ordinary residential houses are being converted into schools, nursing homes and training institutes (mass gathering activities) without assessing their structural capabilities.

4 min



Important cultural spaces (bahal and bahis) have been converted into parking lot and local club buildings are built on the bahal space, all carried out by local club and the concerned municipalities. In other cases, commercial sign boards have almost covered the front façade of houses. The municipality is mainly concerned in collecting taxes rather than regulating such signage.

4 min



The weak enforcement of building regulations is clearly seen from construction of high rise structures even in the historic core areas. It is believed that more than 90% of the buildings in urban Kathmandu do not follow the prevailing building regulations. Such transformation is seen not only in increased building floors (and hence density) but has also been found in use



also from residential use to mixed used with commercial activities in the lower flowers and residential in the upper part of the buildings.

Weaknesses on planning regulations include lack of master plan, not following planning norms and standards while extending infrastructure. The prevailing building regulations have inadequate clauses to regulate change in building occupancy, urban signage and haphazard vertical division and renovation and reconstruction of them. The concept of urban design and form based zoning is missing in the development control of Nepal. It is not clear what sort of built form is intended from the prevailing building bye laws.

30 min



Development control prepared in Nepal is weak as it is not related to master plan and intended built form. Planning norms and standards shall be different for Tarai, Mountain and Hilly region municipalities. The concept of rom based zoning and urban and architectural design guidelines are missing in Nepal. These tools can better address the emerging numerous activities that the prevailing building bye laws simply fail to deal with,

2 min



Any question, comment and suggestion?

Sessional Plan

Module: Day-session: 2-I Session subject: **Successful urban design projects: international** Time: 1h 30m

case studies

General objectives

The main objectives of this session is twofold:

[a] to learn urban design approach adopted in waterfront development especially in preparation of master layout plan, development control and implementation technique; and

[b] to check the applicability of lessons learned from international best practices to Nepalese context in urban development at municipal level.

Specific objectives

At the end of this session, the participants will

- [a] understand the changing role and value of water body in urban planning and design;
- [b] learn about urban design approach, technique and strategy in waterfront development particularly in preparing master layout plan, development control and implementation; and [c] comprehend lessons learned from international best practices in the context of Nepal.


Main contents of the session

Training/teachi ng activities	Time duration	Teaching materials	Remarks
Activity 1: Introduction of the topic	1 min	Successful urban design projects International case studies Successful urban design projects International case studies Session 2-1 Fay: 49780-9532004-953855 Fay: 497781-9532022-953855 Exp. 497781-9532022-95385 Exp. 497781-9532022-95385 Exp. 497781-9532022-95385 Exp. 497781-9532022-95385 Exp. 497781-9532022-95385 Exp. 497781-953202-95385 Exp. 497781-953202-953202-95385 Exp. 497781-953202-95385 Exp. 497781-953202-95385 Exp. 497781-953202-953	This session basically deals with successful urban design projects implemented in abroad, at least taking two cases.
	1 '	SECURITY SEC	And 1 Cd
Activity 2: Specific objectives and expectation of learning by participants	1 min	Specific objectives At the end of this session, participants will [a] understand the value of water in present context; [b] learn the urban design approach, technique and strategy adopted in designing as well as in developing development control and institutional anaragement. [c] check the relevancy of urban design techniques in the context of urban area in Nepul.	At the end of this session, the participants will understand the value of water boy in the present context, will learn about urban design approach, technique and strategy in planning and designing waterfront areas, and will check the possibility of applying various lessons learned in the context of Nepal.
Activity 3: Ask participants at least three different questions	3 min	How do you design a large area? [a] How do you instate design of a large area, say neighborhood? [b] If given to design thour architects, each will produce one's swin design and swint below to the test design in the given energy. [c] What are design criteria, technique or approach to achieve the best solution?	Participants will be asked to share their views on the following specific issues: (a) How do you initiate design of a large area, say residential neighborhoods? (b) how to find out the best design among various design option for the same site and same requirement? and (c) what are design approach, criteria, technique to achieve the best solution?



Waterfront has been transformed due to multiple reasons. Waterfront redevelopment in many countries were delayed due to political debate over controlling waterfront development. With globalization of economy and labor, corporatization of cities, foreign direct invest provision all have transformed many industrial areas into a vibrant and lively areas. The earlier role and value of water body limited to transportation use has also been transformed. At present, waterfront has visual and aesthetic value, emotional and psychological values and real estate and recreation values, all used for public enjoyment, identity and economic development.

2 min



Two international case studies of waterfront development namely Battery Park City (BPC) in New York and Minato Mirai 21 (MM 21) in Yokohama, initiated in 1963 and in1979 respectively.

2 min



Both these waterfront projects have comparable land use activities: commercial and office spaces, parks and open spaces and roads and railways, though they have different site areas.

2 min



In each case, before development of waterfront areas, a broad level planning and design principles have set out. In the case of BPC, it intended not to be a self contained new town within the town, but a part of Lower Manhattan by learning from the existing areas, integrating with streets at grade level and emphasizing on streets and public spaces rather than buildings.

2 min



This photograph clearly shows the new development of BPC resembles with the surrounding existing areas and hence looks like a part of the whole Lower Manhattan rather than a newly developed distinct neighborhood.



In the case of MM21 too, there were also broad planning and design principles: a 24 house international cultural city, a 21st century information city and a humanistic city rich in water, greenery and historic relics.

1 min



It intended to create a lively town through development of superior urban infrastructure, urban activities, advance technology and so son, besides developing a network of water and greenery, open spaces and pedestrian ways.

3 min



Multiple master plans were prepared for BPC by different agencies to control over the land. Each architect prepared the master layout plan, which was different from each other in terms of land use activities, street network and open spaces locations including layout of buildings. None of them had acknowledge the site context, existence of water body and surrounding existing areas. The master layout plan on the right side was approved in 1969. It proposed three office towers at the lower end of the site and they were connected through sky bridges at different levels. All the proposed seven pods were internally connected through climate controlled system with horizontal and vertical internal circulation system. Such utopian design was very much appreciated at that time and was also published in numerous architectural journals. In the case of MM21, the earlier layout plan was revised with increased land area and the shorelines were designed considering the whole Tokyo Bay Area.

2 min



The proposed site in both cases were developed through land reclamation. These two coastal cities have long history of land reclamactions. Their patterns were different: extension of road network and hence the urban block by filling up the water body between different finger piers in New York and continuation of water canal and development of island for industrial uses. The urban blocks are different in the reclaimed land due to different land use.



Only one apartment building was built as per 1969 master plan at BPC. Even after 10 years of approval of master plan, none of the real estate company had shown interest in participating the construction as per 1969 master plan due to multiple reasons: global oil crisis of 1976, rigid nature of master plan requiring construction of whole seven pods, new typology of development, New York was not familiar, and no developers took risk, conflict between mayor and governor of New York. Later, a team of urban designers were hired to prepare another master plan. The team adopted urban design approach by emphasizing contextual study of the site, history of development of New York and focusing human rather than buildings. Urban blocks at BPC were formed by extending the significant road network of adjacent areas into the waterfront, with many of them ending as a cul-de-sac towards the water's edge. In the case of MM 21, two major road network linking the surrounding areas were significant. However, the internal road network especially pedestrian paths were planned to lead them towards the water's edges, all dedicated for public uses, greenery parks and promenades. As the newly developed areas mainly comprises of office and institutional uses, the proposed urban blocks are much greater than the surrounding residential fabrics.

2 min



An analysis of proposed urban block with blocks of the existing surround areas reveals that urban blocks at BPC have similar characters in terms of size and shape. However, in the case of MM 21, the proposed blocks are much bigger than the surrounding ones. Also, apartment buildings are placed around the courtyard with alignment of building lines with the streets at BPC whereas most of the building are kept at the centre with sufficient setback around the buildings at MM 21.

2 min



Comparision of BPC and MM21 reveals many things. In terms of area, BPC has 37,4 ha of land compared to 186 ha of land of MM 21. There is only 27 blocks and 40 street junctions at BPC against 39 urban blocks and 47 street junctions of MM 21. Eight existing streets have been continued

to the newly developed area at BPC against only four street continuation at MM 21. $\overline{2}$ min Street network at BPC has numerous Street patterns characters: mostly continued from the existing areas and leading towards the water's edge with cul-de-sac formation. To encourage pedestrian movement, street network at MM 21 has also emphasized straight pedestrian paths leading to water's edges. The major vehicular road near the water's edge has been kept underground to avoid pedestrian and vehicular traffic conflict. The placement of buildings on the plots 1 min Street characters has defined the street character and streetscape. Building facades on both sides of the street is clearly visible at BPC whereas the wider footpath continuous plantation with building façade at the background is the case at MM 21. 1 min Numerous streets at MM21 are designed Street pattern : MM 21 for pedestrian friendly with plantation, non-slippery stone pavement and street furniture. 1 min Both BPC and MM21 have diverse type of n space typolog public open spaces. Those public open spaces comprises of waterfront promenades, greenery parks, hard landscape areas and so on. 1 min BPC has created diverse type of public Variety of public spaces spaces along its water's edge: hard landscape in front of office complexes, greenery park in front of northern residential neighborhood and public spaces with stones, wooden bridges extended to water and trees at the southern neighborhood. Similar types of combination of plazas and 1 min Variety of public spaces: MM 21 greenery parks including waterfront promenades are planned at MM 21 too. Public plazas are created around the vicinity of commercial and office complexes whereas greenery parks and promenades along the water's edges.

1 min Variety of public spaces: MM 21	Such public spaces have also been equipped with various facilities such as fun park, museum and industrial era red houses conserved for public usage.
1 min Battery park city: greenery Park city: greenery	Greenery of BPC is not limited within the parks and promenades, but they have also been extended along the street network linking various activities.
1 min Battery park city: green parks	One can find extensive usages of such public open spaces by various age groups at different time period during working days as well as in holidays.
1 min Greenery spaces: MM 21	Similar type of huge open spaces with greenery and pavement can also be found at MM 21 and are being used for multiple activities by diverse age group as well as visitors.
1 min Waterfront promenades & green parks: BPC	Waterfront promenades at BPC are designed and detailed out connecting spaces at various levels so that people using those spaces do not disturb each other especially the visual aesthetic of water body. Those public spaces along the water's edges are also well connected with public spaces and greenery placed at various locations including the street network.
1 min Battery park city: waterfront promenade	One can see variety of spaces even along the waterfront promenades: some covered by trees and others open to sky. These spaces have also been equipped with street furniture and street lamps for using them at night.
1 min MM 2k waterfront promenades	Compared to BPC, waterfront promenades at MM 21 are less equipped with street furniture, as the local regulation prohibit use of furniture or any other obstruction along the pathway of pedestrians.





The delay in getting master plan approval for 1969 BPC was also due to requirement of taking approval from four other agencies outside the planning department. However, for 1979 BPC master plan, the process was simplified requiring no permission to be taken from outside agencies. Only for north neighborhood it required approval from two other agencies. In case of MM 21, in addition of public and private sectors, the third sector (mainly professors and researchers from academic institutions).

2 min



The urban design teams carried out detailed study of housing units of New York city built in different periods and came up with various design elements, detailing, material and colouring, exhibiting the city's identity. The team then developed a detailed urban design guidelines to regulate major streets and buildings. Such form based zoning has simplified the planning approval and enhanced developers' confidence.

1 min



Urban design guidelines include building setback, material requirement and detailing.

2 min



Coordination with private sector or real estate company is essential. In case of BPC, the office building complex located at the centre of the site was first developed. Two sites on both sides of the office complex had become ready for development. Then, the development of lower part of the master plan proceeded. In the case of MM 21, the government developed infrastructure and parks first to encourage private sector for participation in construction of buildings.

1 min



Construction of office complexes and schools in the first phase had encouraged private sector to invest in construction of housing buildings. In the case of MM 21, public buildings such as conventional centre and hotels were built in the first phase at prominent locations.



In order to make implementation smooth at BPC, the authority and urban design team worked in collaboration with private developers by issuing RFP (request for proposal) at convenient time, based on real estate market and vacancy rate. When there was recession, the public agency used to invest in infrastructure development such as road network and drainage construction, park building and so on.

2 min



In conclusion, water is a special type of land use and it has multiple values including real estate value on waterfront development. Waterfront areas need to be integrated with water body as well as existing surrounding areas in terms of land use, road network and open spaces. New development should be based on certain planning and design principles rather than desingers' personal whim. The public realm: waterfront promendades, greenery, public spaces and parks are the most important elements along with street network to be designed and regulated through formulation of urban design guidelines. Public agencies should work with private sectors and urban designers as per market condition for win-win situation.

30 min



Any question, suggestion or comment?

Sessional Plan

Module: Day-session: 2-

II

Session subject: **Urban design approach in land pooling**Time: 1h30 m

General objectives

The main objectives of this session is twofold:

[a] to make participants aware about land pooling and housing pooling;

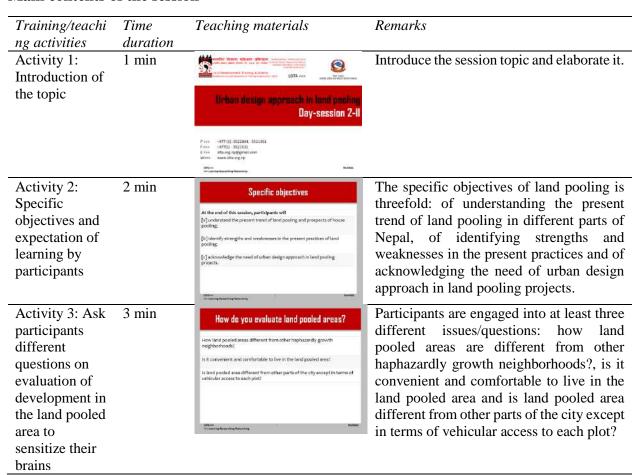
[b] to make participants understand their practices, strengths and weaknesses.


Specific objectives

At the end of this session, the participants will

- [a] understand the present trend of land pooling and prospects of house pooling in Nepal;
- [b] identify strengths and weaknesses in the present practices of land pooling; and
- [c] acknowledge the need of urban design approach in land pooling projects.


Main contents of the session





Land pooling practice is essential due to combination of reasons. First, the economic base of Nepal is shifting from agriculture to trade and services. Second, there is a rapid growth of major cities like Kathmandu valley in the past few decades. Third, huge mega projects like smart cities, outer ring road, international stadium construction, etc. are to be implemented through land pooling practices. Finally, this techniques can be applied into new development, post-earthquake housing reconstruction and regeneration of slums and squatter settlements.

3 min



Land pooling popularly known as land reordering, land reform, land readjustment, land regroupment or land consolidation has multiple features. It is a two tier urban development tool with win-win situation for land owners and government. It's a new way of public participation and land owner friendly development model, as there exists no displacement or gentrification.

3 min



All the lands are unified into a single one for planning purposes by developing road network and open spaces along with provision of service plots for sell to recover the cost of development. After deduction of land from each land owners, the serviced plots are returned to the original land owners. Though each of them receive plot area with deduction of land (based on contribution parameters), nonetheless, their land values will be much higher than the pre-land pooling time.

3 min



The developed land plot will have regular shape of land along with vehicular access to each plot. Moreover, the neighborhoods will have open spaces and other amenities

3 min



Land pooling process in Nepal can be grouped into three distinct phases. First phase (1975-1990) is basically a learning period (from site and services and guided land development program) and development of Acts such as Town Development Act 1988. The second phase (1991-2002) is consolidation and proliferation time with detailing out of implementation process as well as

period, municipalities have also started implementing land pooling projects. The last phase (2003 to now) is sophistication and upscale phase with amendment of TD Act in 2007to reduce 51% of landowners' consensus from 71% and need of min. 50 landowners. The town development directives 2005 requires allocation of 10% of service land for urban poor.

implementation of number projects. In this

3 min



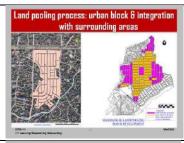
Land pooling at present implemented through three different ways. Its being implemented by Kathmandu valley development authority (KVDA) and municipalities. However, outside the Kathmandu valley, it is often implemented by town development committees with support from Department of urban development and building construction all (DUDBC). In cases, management committee is formed and site office is established. Users committee is also formed.

3 min



There are numerous good aspects of land pooling process practice in Nepal. The project is self-financed with creation of public assets in the form of street and open spaces. It also upgrades the existing cadastral maps and land registration records including increase in government tax. Local people prefer to have plots developed by public agency rather than by private sector. So far about 546.52 km of road (completed and ongoing LP projects) have contributed with total of 6,297 rop of land (road and open spaces) from LP projects.

3 min

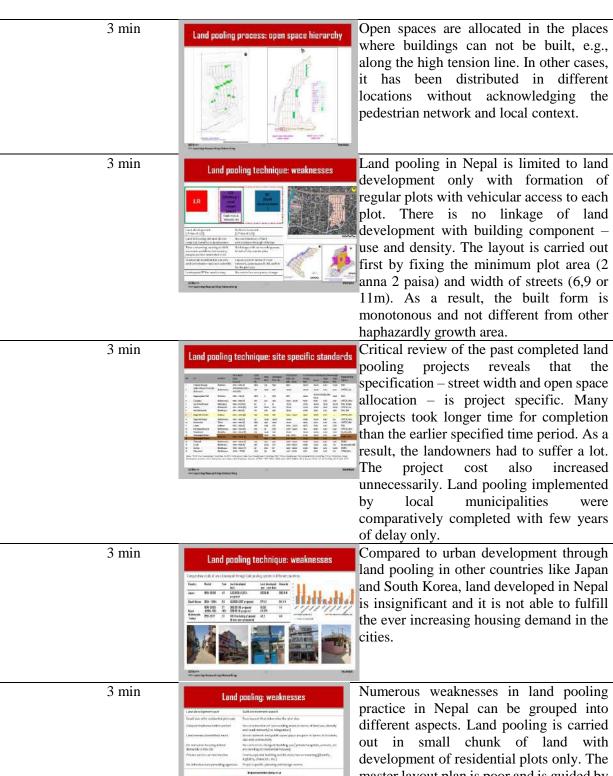


Land pooling technique practice in Nepal has also numerous weaknesses. Fist, the land pooled area is not well integrated with surrounding existing areas in terms of land use and road network. Second, urban blocks are mainly developed for residential uses only with different sizes and orientation.

3 min



Street networks are developed on grid-iron pattern with street junctions inadequate for vehicular movement. The urban blocks and street patterns have failed to acknowledge the local context and features (riverfront, etc.).



practice in Nepal can be grouped into different aspects. Land pooling is carried out in small chunk of land with development of residential plots only. The master layout plan is poor and is guided by plot size and fixed street width. Almost all the implemented projects were delayed by many years. Only land owners were benefitted from the projects. So far, private sector is not allowed to implement the project. Also, due to absence participation of infrastructure providing agencies, the opportunity of integrated infrastructure development is not realized.

increased

were

Many residential buildings are now being converted into schools and health centers in those planned areas at present. Land were developed by private sector too 3 min Land development: public vs private sector in the past but limited to plotting only. Land pooled by public agency was much better in terms of increased land value because it had allocation of streets and open spaces. Outside the planned area, the land value is nearly half the price of planned area. The implication of land pooling is also 3 min Land pooling technique: impacts seen in demographic change. In case of Nayabazar land pooled area, about 64% were migrants, moved to the area from Kathmandu valley and outside. Also, many local farmers have changed profession from agriculture to retail, workshop and other service sector. In the pooled area, there is lacking of cultural amenities like temples and cultural facilities. At policy level, infrastructure providing 3 min agencies are required to involve in LP process. Private sector is also to be included. Also need to engage central, province and local governments in LP process by ensuring equal sharing of development gain among all participating agencies. In terms of planning and design, urban design approach is required with formation of urban and architectural design guidelines. Finally, scale of the land pooling project should be increased with mixed land use and other public amenities. Land pooling is an opportunity to build a 3 min balanced, inclusive and disaster resilient community, besides solving problems of the surrounding areas. Urban design approach is essential in master layout plan and its scale should be increased with active participations of infrastructure providing agencies, different levels of governments and private sector. 30 min Question answer session

Sessional Plan

Module: Day-session: 2-

III

Session subject: **Municipal sustainable development goals, disaster** Time: 1h 30m

risk reduction and climate change

General objectives

The main objectives of this session is twofold:

[a] to explore relationship between sustainable development goals, disaster risk reduction and climate change adaptation at municipal level; and

[b] to explore DRR policies and strategic action plans at municipal level in Nepal.

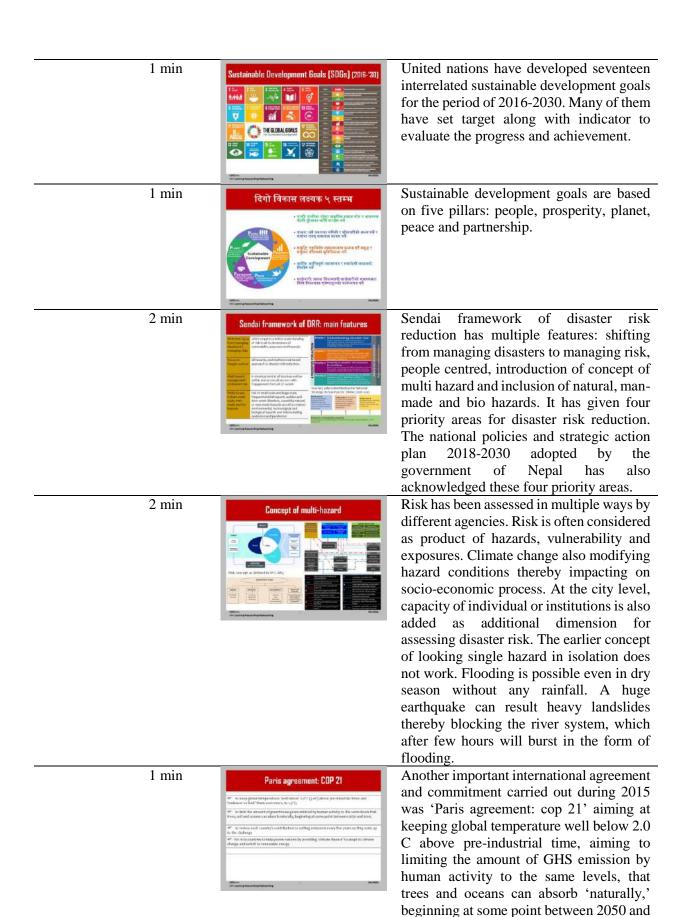
Specific objectives

At the end of this session, the participants will

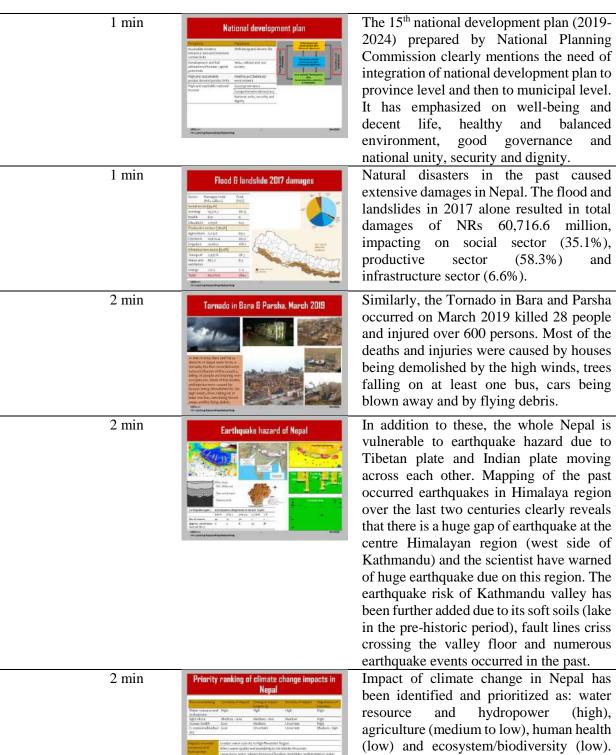
- [a] understand the interrelationship between sustainable development goals (SDGs), disaster risk reduction (DRR) and climate change adaptation (CCA);
- [b] learn about impacts of disaster and climate change on various aspects in Nepal; and
- [c] comprehend the localizing SDGs, DRR and CCA at municipal level through formulation of strategic action plans, establishment of institutional set up and enacting new legislation.

Main contents of the session

Training/teachi ng activities	Time duration	Teaching materials	Remarks
Activity 1: Introduction of the topic	1 min	works from strong strong and the strong strong and the strong str	This session basically focuses on municipal sustainable development goals, disaster risk reduction and climate change adaptation.
Activity 2: Specific objectives and expectation of learning by participants	1 min	Specific objectives As the and of this sension, participants with	The participants will learn the interrelationship between sustainable development goals (SDGs), disaster risk reduction (DRR) and climate change adaptation (CCA). They will also explore about impacts of disasters ad climate change on various aspects in Nepal before localizing national SDGs, DDR and CCA policies and program at municipal level.
Activity 3: Ask participants at least three different questions	3 min	What are you opinions on these issues? What are the interreptionship between not already development guide (SOCA), therefore in what too (SOCA) and charter having adjustment (SOC). Wellined plans, programs and profit is for SOCA, PROFIT will CAT here here prepared had been been been been therefore the source and making landers of the making the source and making landers are making landers are making landers. Interviol. In management of the checky play a role in implementing those plans, programs, and push and a source plans are all push and a source plans. The checky play a role in implementing those plans, programs, and push and a source plans are all push and a source plans.	Participants will be asked to shed their views on certain issues: (a) what are the interrelationship between sustainable development goals, disaster risk reduction and climate change adaptation? (b) how to localize national plans, program and policies of SDGs, DDR and CCA at province and municipal level? And how can municipality effectively play a role in implementing those plans, programs and policies?



2100.



(low) and ecosystem/biodiversity (low). The impact of water resource has been found as greater water scarcity in high mountain region, affected water quality and availability in the middle mountain and caused more water related diseases in the churia/terai region.

balanced

and

(high),

2 min Disaster ranking in Nepal [1971-2017] The control of the c

Again, epidemic caused death of 16,598 people between 1971 and 2018 whereas earthquake alone killed 9,771 persons in the same period. Flood affected 3,726,261 family and landslides affected 559,347 family in the same period. Flooding also caused damages of 230,900 houses in this period.

Study of disaster between 1971-2017

reveals that earthquake ranks the first devastating duster in terms of human loss,

However, flood comes the first ranking while taking livestock loss. Again, drought is the most damaging disaster in terms of

floods.

followed by landslides and

loss of farm land.

Frequency of disaster events (1971-2016)

Critical review of past disaster events reveals that the months of April-May and July-August are most vulnerable time due to frequent occurrence of different types of disasters mainly landslide and flooding. In the month of dry season (April - August) the incidence of fire has been found frequent.

Man-made disaster vs natural disaster events
8 impacts [1971-2017]

***Considerate Sales S

The impacts of natural disaster is far more than man-made disaster. In between 1971-2017, about NRs. 7,110,086 million was lost due to natural disaster against NRs5,157 million due to man-made disaster in the same time. In the same period, about 23,525 events related to natural disaster took place but it was only 3,949 events took place as man-made disaster.

2 min

2 min

1 min

Hazard geographical prevalence & seasonal risk

| State Physical Prevalence | Seasonal Physical Physic

Some hazard types are geographical prevalence and have seasonal risk. For instance, flood is generally occurred in Terai region during monsoon period (June – September). Landslides often occurs in the hills and mountains during monsoon period. Similarly, fire (forest) take place during dry season.

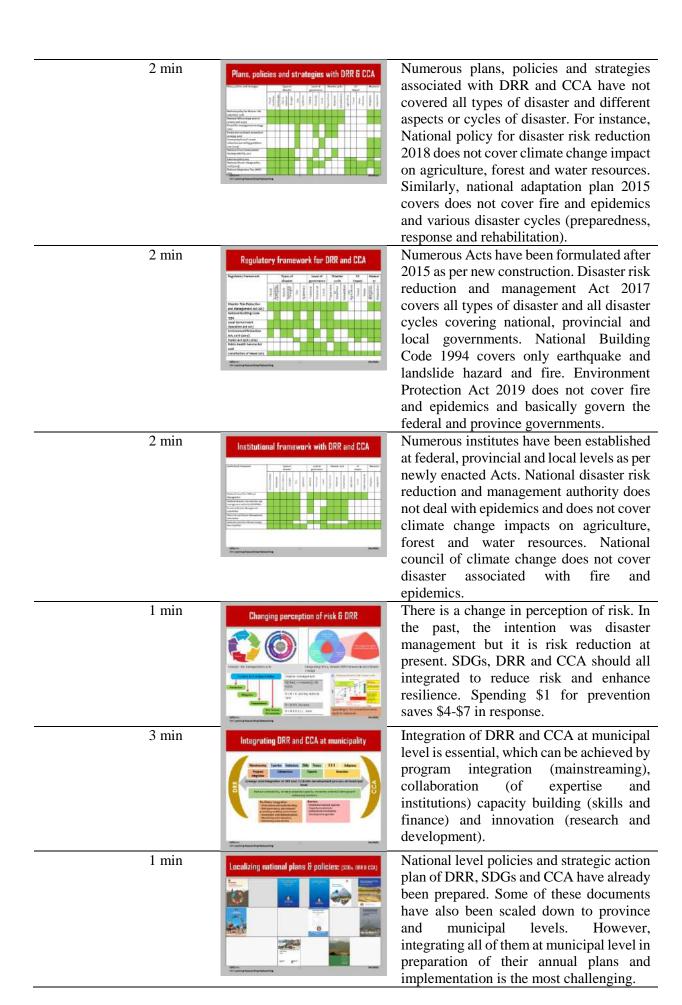
2 min

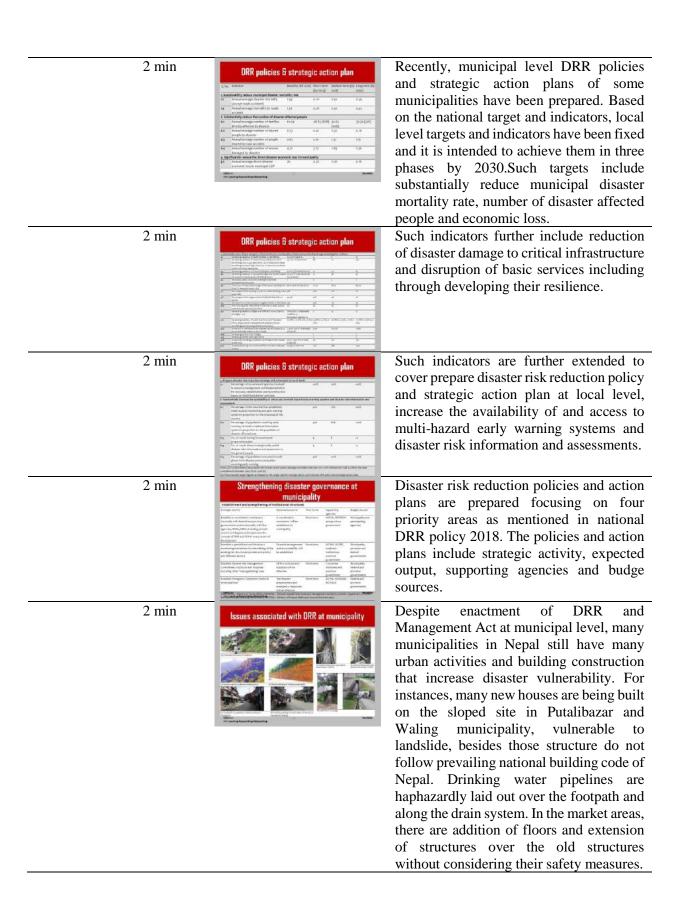
Disaster events and their impacts are disproportionately distributed over different provinces in Nepal. Among all disaster events that took place between 1971 and 2016, about 22% of the total events took place in Province 3 whereas the share of Karnali province is just 8%. Regarding the death, Province 3 covers 33% of the total death followed by Province 1 (13%) and Province 2 (12%). However, in terms of affected people,

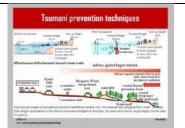
Province 2 accounts 39% of total affected people in the same period.

1 min Climate change has high impact on water resources. Among them, the risk of glacier lake outburst flood (GLOF) is high. A disastrous GLOF occurred at Dig Tsho Glacier Lake on 4 August 1985 in the Langmoche valley of Khumbu region in eastern Nepal causing serious damage to nearly completed Namche the Hydropower project, washed away big area of cultivate land, bridges, houses including livestock and inhabitants along its path downstream. Flooding caused by climate change 1 min frequently occurs thereby causing huge damages in property and loss of lives in Nepal. Flooding has also been occurred in the urban centres too in the recent past. Mountainous regions are more vulnerable 1 min than the corresponding lowlands regarding landslide. More than 60% of the total population of Nepal falls in the moderate to high vulnerability categories. Overall, lack of adaptive capacity is the biggest cause of vulnerability. Impacts of climate change on agriculture, 1 min forest and gender can be observed through community's experience on shifting of patterns. vegetation reduction production and supply of timber and nontimber forests products, creating favorable environment for pests, diseases and invasive species to emerge, spread and encroach the agriculture land, forestlands and other pasture land. The impact of climate change has also seen 1 min Climate change impact: health in health sector affecting disease pattern, food and nutrition, water source depletion and natural disaster. There is a growing risk of malaria, kalaazar and Japanese encephalitis outbreak particularly in subtropical and warm temperature regions of

Nepal.







Risk reduction requires intervention not only in construction of houses and infrastructure but it also lies on planning phase and land use allocation. For instance, to prevent from tsumani, residential use can be kept far away from the sea side with construction of evacuation centre, park, coastal disaster prevention forest, coastal break water and sand beach between residential area and the sea.

1 min



Sustainable development is not possible without disaster risk reduction and climate change adaptation. Integration of disaster risk mitigation components and techniques as well as climate change adaptation is essential in urban development process at municipality. National level programs and policies have been prepared for SDGs, DRR and CCA, however, their localization at municipal level is yet to be carried out, except in few cases. Above all, adaptation of those policies and strategic action plans in daily life activities as well as in planning and selecting ward level projects is essential at municipal level.

30 min



Any question, suggestion or comment?

Sessional Plan

Module: Day-session: 2-

IV

Session subject: **Post-earthquake housing reconstruction in urban** Time: 1h 30m

historic core area and rural region

General objectives

The main objectives of this session is twofold:

- [a] to learn about post-housing reconstruction model prosed for historic core area and rural region; and
- [b] to understand strengths and weaknesses of those models proposed for core area and rural region of Nepal.

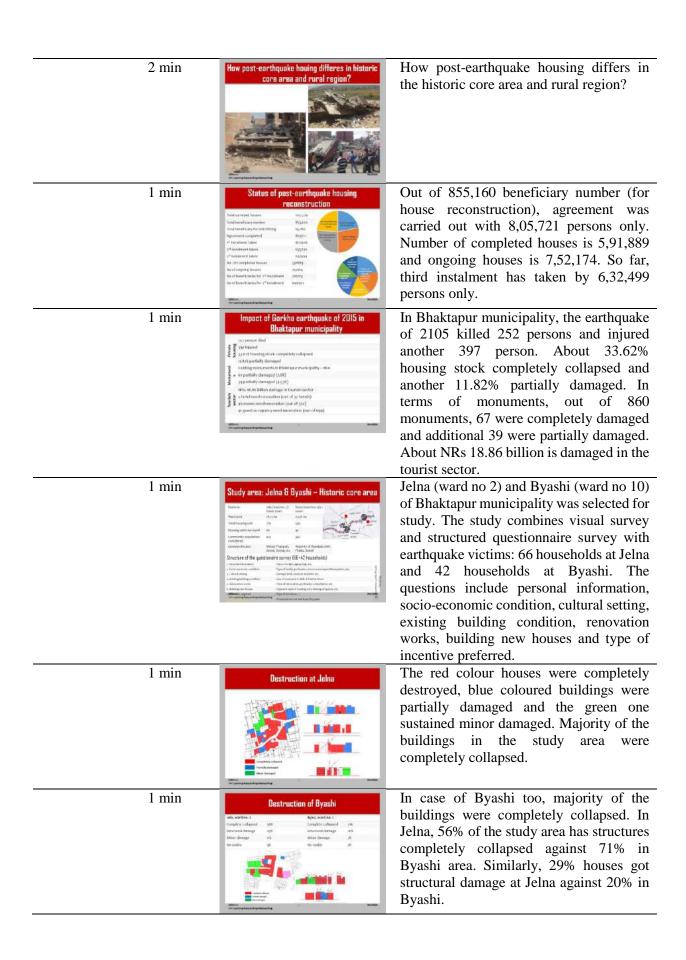
Specific objectives

At the end of this session, the participants will

- [a] understand the level of damages in the historic core area and rural region;
- [b] learn various post-housing proposal proposed specially for the historic core area including their strengths and weaknesses; and
- [c] comprehend the post-earthquake housing reconstruction process in rural area and their merits and demerits.

Main contents of the session

Training/teachi ng activities	Time duration	Teaching materials	Remarks
Activity 1: Introduction of the topic	1 min	Post-earthquake housing reconstruction in urban historic core area & rural region Day-session 2-IV	This session focuses on post-earthquake housing reconstruction in urban historic core area and rural region of Nepal.
Activity 2: Specific objectives and expectation of learning by participants	1 min	Specific objectives At the end of this resion, participants will [a] understand the level of damages in the historic core area and in rural areas. (b) learn various proposal proposal specially for the historic core area mulcular their remains and varieties. [c] of ill understand the pool-earthquake housing reconstruction process in varieties are and their merits and dements.	The participants will learn many issues associated with post-earthquake housing construction in Nepal. They will be familiar with level of damages in the historic core and rural region. They also learn on various proposed post-houing construction model for the historic core area as well as in the rural regions. After critically reviewing them, the participants will be clear regarding their multiple strengths as well as weaknesses.
Activity 3: Ask participants at least three different questions	2 min	What are the important aspects to be considered in post-warthquake housing?	Ask participants to brainstorm on the issues: what are the important aspects to be considered in post-earthquake housing?







In the world heritage site of Kathmandu durbar square, many temples and buildings were collapsed or partially damaged. Impacts on cultural heritage are numerous: destruction of tradiontal streetscape, disturbance in procession, jatra routes and celebration of rituals and festivals.

1 min



Impact of earthquake has also been observed on livelihoods of the people. There has been cases of loss or decrease in income from small scale business, rent and job including loss of workshop and decrease in number of visiting tourist. Expenses increase for rent and basic services. Many farming households find it difficult to shift to other professions.

1 min



Impact of earthquake is also seen on health, education and psychology, as the earthquake victims spent many months or year in temporary shelters, covered by CGI sheets.

1 min



Numerous issues and problems associated with historic core area include narrow lanes with inadequate light and ventilation, tiny elongated plots and multiple ownerships of land and houses. In such a situation, it would be difficult to build a safer and health buildings. There are some plots having frontage less than 8 feet wide.

2 min



Numerous issues emerge for postearthquake hosuing reconstruction process. Everybody agees on need of conservation and townscape of historic core area but no one knows what features or characters of the core area need to be conserved. There is a doubt if fast reconstruction and cost effectiveness can be achieved in the owner driven approach focusing on individual houses construction at piecemeal process. It is not clear how to incorporate energy efficient components and integrated infrastructure development in newly reconstructed neighborhoods.

2 min



Right after the earthquake, Maya foundation, a local non-profit organization initiated Pilachhen Reconstruction and Tourism Project. The site comprises of 82 houses inhabitated by mainly Maharjan community engaging in agriculture, wood and stone carving and cloth weaving. The proposed plan comprises of individual house construction with lower floor for

guest and galleries and upper one for owners' residents. The whole construction cost has been divided into four sections: 25% cash payment, 25% cash or kind support, 25% volunteer support and remaining 25% through bank financing. The total number of floors is three and half 1 min nstruction: Pilachhen in Lalitp story with traditional character: brick expose façade with wooden door and window and some part of sloped roof. Various façade views have been prepared 1 min Reconstruction: Pilachhen in Lalitpu to make owners familiar about the place after reconstruction. 1 min The proposed construction technology was Reconstruction: Pilachhen in Lalitou RCC frame structure with proposed estimated cost of NRs 3,200/sq. ft. of area. It is estimated that for a construction of a house would cost about NRs 50.4 lakh over 1 anna land. 1 min So far, many new houses have been built at Pilachhen area of Patan. Though the newly built houses are mainly in the street side and slightly different from the earlier proposed one, nonetheless, they have followed some guidelines such as brick exposed façade, cornices between two floors and wooden door and windows. 2 min The Kathmandu metropolitan proposed to rebuild the earthquake historic core damaged of Kilagal, Kathmandu through the concept of house pooling. The site comprises of 80 houses mostly inhabited by maharjan, gopals and dongol communities, based on agriculture and animal husbandry. The proposed design is single monolithic structure with lower floors for commercial uses and uppers spaces for owners. It is assumed that rental from lower commercial uses

will cover the development cost.



The proposed building structure one single monolithic unit with RCC frame structure. It's a five story unit with shops and housing units planned around the inner courtyard. The estimated cost is about NRs. 500 million and each household will bear on an average of NRs6.8 million. It is also proposed to take government's loan of NRs250 million with an interest rate of 2% annually.

2 min




The proposed redevelopment strategy for Jelna and Byashi, two historic core areas of Bhaktapur municipality is "communitybased reconstruction" approach. Safer and cost effective housing units in these neighbourhoods in the reconstruction process can be achieved through combining small plots into one single lot for space planning and building design purposes. It has multiple benefits and is a win-win situation for each households. Sharing a common staircase among multiple households result in significant increase in habitable spaces compared to individual house construction on each plot. Such increase in inner space depends on the individual plot size and shape to be combined.

2 min



While combining only two plots at "Jela," the habitable spaces on ground floor as well as on first (and typical) floor increases by 136% (i.e., 1.36 times). This figure goes up to 171% on ground floor and 211% on each typical floor if four plots are combined into one unit for planning purpose. Similarly, about 5.7 times extra space on ground floor and 34.31% in each typical floor can be achieved at "Byasi" while combining two plots. Upon combining four plots into one unit, as better as 10.80 times on the ground floor and 41.83% extra space can be generated. In addition to these, the circulation will be comfort and convenient and the available rooms will be of better shape and size with improved natural light and ventilation.

1 min



Study of various houses built in different political periods (Malla, Rana and post Rana period) confirm that they are gradually changes in architectural design yet the unifying elements exist. Original Malla period houses in Bhaktapur have opening in the front façade less compare to

houses building in the Rana and Post-Rana period. While analysing the ratio between façade area and opening area only, it ranges from 2.4:1 to 4.8:1 for Malla period houses, which are gradually decreasing in the subsequent periods: 3:1 in Rana period houses and 2:1 to 2.3:1 in recent houses. Another special feature of houses in Malla period is dominating roof. It covers about one fourth of the total height of the houses, which is significantly decreasing in the subsequent periods. While modifying the original houses in the course of property division and addition or extension of houses, these quantitative features are not given due respect. In the renovation works on houses in Malla and Rana periods, more openings are created for better light and ventilations. Such increase in opening might also be due to division of properties

Based on these principles, a street façade design for reconstruction of houses at Byashi has also been proposed.

1 min



2 min



1 min



The proposed financial strategy is to take loan and grant from the central government in a bulk. Soft loan from the government is also to be taken. Partial support from donor agencies is also possible, as the scheme is based on conservation oriented development. It is also proposed to provide different forms of incentive for those house owners willing to build a single house by combing plots and sharing circulation space. It is expected that Bhaktapur municipality prepare urban design guidelines and facilitate the construction and building permit work.

However, this concept has not been implemented. At present, many new houses are being built in both Jelna and Byashi areas on individual plots. In some cases, the earlier original plots are divided and new houses are built in each divided part. However, one can see the differences in scale proportion, building detailing and texture of the materials between the old existing houses and newly construction along the same street façade.

Caritas Nepal, a non-government organization supported the National

Reconstruction Authority in rebuilding many thousand houses in Dolakha, Sindhupalchowk and Kavrepalanchowk districts of Nepal. This shelter program has components of livelihood improvement too. Those newly built houses can be grouped 1 min Bulung, Dolakha into different categories. Based on construction technology, houses with load bearing walls with either cement mortar in brick or mud mortar in stone have significant number compared to RCC frame structure. Again, in term of number of rooms, most 1 min Balthali, Kavrepalanc houses have two room single floor structure but there are few house of single room and single story and some of them are two roomed two story structure with attic floor. Progress of shelter reconstruction in 1 min Dolakha and Sindhupalchowk is high compared to Kavrepalanchowk. 1 min Caritas Nepal team first sensitize the earthquake victims by explaining about the projects and roles to be played by the team and beneficiaries. They also distributed educational information, communication (IEC) materials by placing signage boards at various locations. Then, the team build capacity of the beneficiaries and masons and carpenters for earthquake resilient construction. Only after building capacity, they are used in reconstruction of demonstration houses, which are given to the most vulnerable beneficiaries, as per community and ward recommendations. Earlier, it was formed different community 1 min Formation of community institutions organizations: shelter committees, shelter Formation of community institutions & their regular med community reconstruction group, committee and advisory committee. In each committee, the earthquake victims (beneficiaries) have been included.



Mason trainings are carried out while building demonstration houses so that the participants could get real life experience.

1 min



In addition to these, the beneficiaries are also given technical support and facilitation to ensure time submission of paper and receive of grants.

1 min



Addition support rendered to them include cash for work program for debris removal and road maintenance, transportation support, water tanks, drinking water system (brining in water for construction as well, tarpaulins, which ultimately helped them to build their houses smoothly with cost effectiveness, quality and timely completion. People are able to build earthquake resistant houses using largely local construction materials and human resources as demonstrated in model houses

1 min



To carry out all these activities, Caritas Nepal established its offices in each district as well as in the construction site. They also hired local residents as social mobilizer for better communication. Caritas Nepal's technical team has supported beneficiaries in many ways: helping layout in the site, supervising construction at foundation, DPC and roof levels, besides checking the quality of construction

2 min



Pre-earthquake housing typology in these settlements clustered are around community spaces. Semi-covered veranda is the family gathering place and working area. It is the buffer space between community space and private space inside the house. These community spaces either private ownership or shared ownership connects the housing units around them. In some cases, neighbors living backside use this community space as a passage. The existing houses before the earthquake were generally of two story plus attic space on the top. They used to have two bays and were occupied by joint family. Verandah on the ground floor and balcony on the first



floor were essential elements of building architecture.

Most of the built houses are of two room load bearing wall, single structure, selected from Design catalogue, prepared by Government of Nepal. The social mobilizers visit door to door level of beneficiaries to assist them in selection of design typology, calculation of cost estimate and making them aware about NRA's policies and guidelines as well as on earthquake safer construction.

2 min



However, the reconstruction approach has focused on safer construction of individual house only rather than considering community at settlement scale. Focus on individual house taking reference from readymade design typology has failed to acknowledge numerous salient features of community spaces, socialization patterns and lifestyle of the community in mountain topography. The earlier joint family is being dispersed into two or three families by building separate houses in the farm land or in the front courtyard. Newly built houses mainly of single story with two rooms. While selecting the site for new houses, only flat land is considered. In other cases, earlier damage houses and temporary sheds are being converted into animal shed, storage and kitchen is some cases. All these activities have negative consequences in many ways.

2 min



Haphazard building new houses and converting earlier units into animal shed and kitchen has disturbed the earlier socialization pattern and linkages of different hierarchy of spaces. It has resulted in close proximity of kitchen, toilet and animal shed thereby impacting on family health and hygiene. There is a loss of farm land reducing family income. The newly built form does not reflect the local culture and identity of pre earthquake period.

2 min



Individual newly built house may be earthquake safer but in many cases, it does not fulfil their lifestyles, space requirements and future needs. Preearthquake houses are of two bays and more than two story. Two bays are generally divided by wooden post thereby making spaces more flexible for different uses in different time period. However, the



newly built house unit mainly of two rooms are rigid and encircled by stone walls. They are small in size and can not be used for multiple activities. As a result, most of the families are forced to carry on household activities in different units: kitchen in temporary shed, and sleeping in the newly built unit. In other cases, the newly built space is also being used for sheltering animals. Most of the newly built houses do not have veranda on the ground and balcony on the first floor, which are necessary for socialization and drying out agriculture product.

Housing unit along with outdoor toilet and animal shed including a small farm land (front or back side of house) altogether form a complete house in these agriculture based society in pre-earthquake period. Toilet and animal shed including farm land are often at lower land. Such layout of building unit – separation of toilet and animal shed from house (kitchen) - has been found logical from health and hygienic condition. Community spaces clustered around 4-5 houses in different locations are connected to pedestrian network. The veranda is the key working space, also used for socialization with neighbours and at the same time visually controlling toilet and animal shed and the front community space.

1 min



Some of the buildings constructed in Balthali need site analysis due to sloped ground. They are vulnerable to landslide. A two story single room RCC house is under construction in Balthali. Few buildings are also built along the edge of the ridge. There may be chance of addition of storey in these RCC structure in future with increased family members. Some new houses were built adjacent to the existing stone masonry structure. It is not clear how foundation was layout in the new house without hampering the foundation of attached structure. Building two structures different mass and construction technology by attaching each other is vulnerable to 'pounding effect' during earthquake shaking. Some newly built houses have inadequate detailing. For instance, wooden bracing is missing between wooden battens below CGI sheets in the roofs. Similarly, some houses lack



1 min



wooden tie to connect wooden floors with stone masonry. Such cases have been found both in Bulung and Balthali.

Numerous issues mentioned above: building site, pounding effect, natural light and ventilation, foundation of new structure without disturbing the existing adjacent house need to be considered in future projects. Also, the pre-earthquake period housing typology and built form should be studied.

Numerous lessons can be drawn from this session. First, the post-housing reconstruction in the historic core area should be 'community driven approach' with considering the planning at settlement acknowledging level, the historic townscape, socialization space lifestyle of inhabitants. Caritas Nepal's innovative approach in community mobilization, staffs allocation at site and districts, facilitation in grant collection, building construction and material supply along with inclusion of livelihood programs in the shelter construction has yielded a very good results. However, adaptation of ready-made design from catalogue has destroyed earlier townscape, vernacular architecture and lifestyle of villagers.

30 min



Any question, comment or suggestion?

Sessional Plan

Module: Day-session: 3-I Session subject: **Urban design guidelines and incentive mechanism** Time: 1h30 m

General objectives

The main objectives of this session is twofold:

[a] to make participants aware about urban design guidelines and incentive mechanism;

[b] to make participants understand on different form of incentive mechanism practices in Nepal.

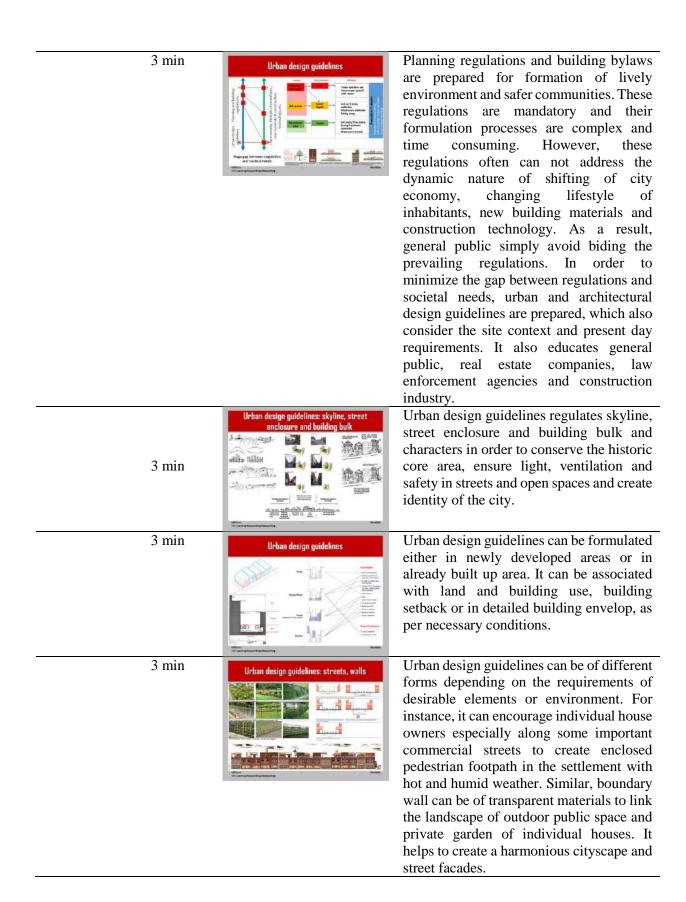
Specific objectives

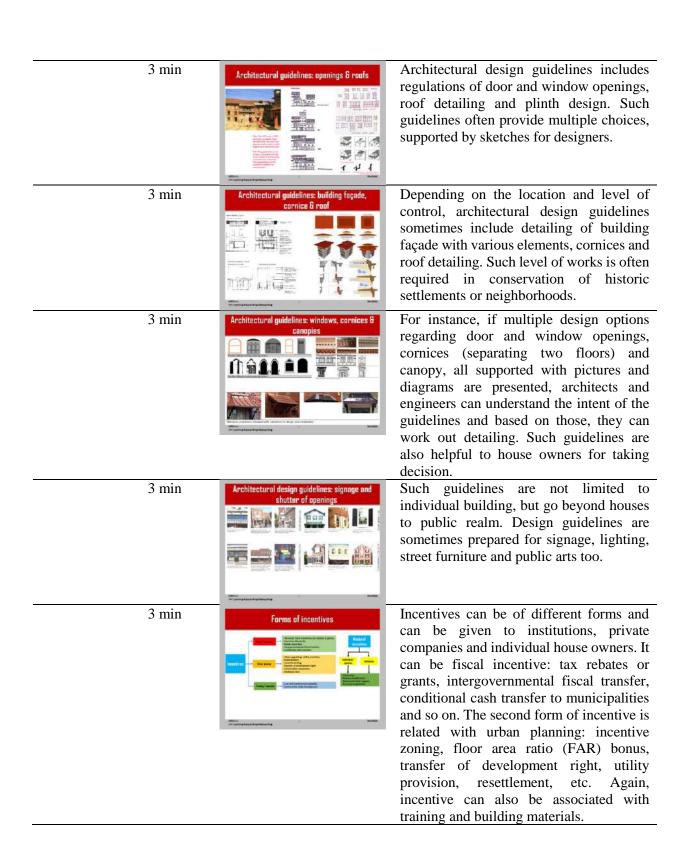
At the end of this session, the participants will

- [a] understand the importance of urban and architectural design guidelines in urban development;
- [b] learn about different forms of incentives, practices by different public agencies; and
- [c] know the required design guidelines and incentive mechanism.

Main contents of the session

Training/teachi ng activities	Time duration	Teaching materials	Remarks
Activity 1: Introduction of the topic	1 min	Urban design guidelines and incentive mechanism Day-session 3-1 From 1978-1-552004, 5932051 From 197781-553522	This session is about urban design guidelines and incentive mechanism, which are interlinked.
		Elso little on profit graditions Whose little organic Better of the profit graditions Better organical technology Better organical technology Better organical technology	
Activity 2: Specific objectives and expectation of learning by participants	2 min	Specific objectives At the end of this session, participants will [a] understand the importance of urban and architectural design guidelines in the bandwise process. [b] I can about different forms of incentives, practices by different public agencies in Nepal; [c] some examples of proposed urban design guidelines and incentire.	The specific objectives of this session is threefold. First, participants will understand the importance of urban and architectural design guidelines in urban development. Second, they will learn about different forms of incentives, practiced by different public agencies and last, they will identify the required urban design guidelines and incentive mechanism.
Activity 3: Ask participants at least three different questions	3 min	Specific objectives Vity planned areas are not so much different from haphacardly growth areas in Negati Building bytims are hardly changed but our exclety, lifecyle and economic base of the Cites are rapidly changing? Vity ordinary people in most cases do not follow building bytims? **Construction of the Cites are constructed by the construction of the Cites are cases and the construction of the Cites are constructed by t	Sensitize participants asking few questions: why planned areas are not so much different from haphazardly growth areas?; why building bylaws do not frequently modified with fast changing of lifestyles, economic base and societal needs? And why in most cases, the prevailing building bylaws are not followed?







Incentive practice at present in Nepal is limited. Incentive mechanism is yet to be developed for protection of agriculture land and public open spaces, shifting of business activities from the historic core and urban centres to peripheral areas, improvement of infrastructures amenities and retrofitting of vulnerable houses. Similarly, newly developed area through land pooling, integrated infrastructure provision and new housing construction require incentives developers and individual house owners to get desirable built environment.

3 min



Nonetheless, numerous mason trainings have been organized in different parts of Nepal especially after the 2015 earthquake. Such trainings have also been given to technical persons for assessing vulnerable structures and their retrofitting.

3 min

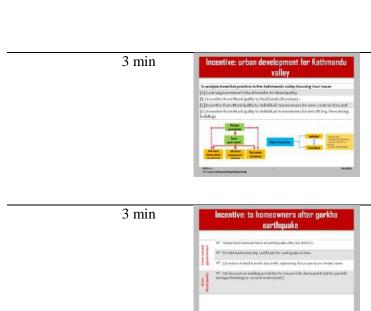


There used to be financial incentive given by central government to individual house owners rebuilding or renovating their houses in the preserved monument subzone within world heritage site in Kathmandu valley. Such incentive includes 50% royalty in purchasing woods and 10% of cost incurring for cornices. Some municipalities like Bhaktapur also encourage individual house owners for conservation of historic townscape by providing 100% materials cost used on visible facades and 75% of wooden costs for roof, doors and windows. However, this amount applicable for historic core area only has been reduced to 35% in postearthquake period. In the past, GTZ/udle used to provide 10%-90% subsidy for construction or renovation of public monuments with commitment contribution from users group as well as from municipality.

3 min



There is incentive of FAR bonus to real estate companies willing to build planned development in the Kathmandu valley. For instance, there is a FAR of 2 in planned residential subzone for individuals; however, real estate companies willing to develop the planned area will get FAR of 3.



Incentive has been given from central government to municipality through fiscal transfer. Moreover, there used to be some financial incentive from central government to municipalities for conservation of historic settlements. In addition to these, individual and real estate companies are getting incentives from municipalities.

In the post-earthquake period, both central government and municipalities gave different forms on incentives to earthquake victims. There is a waive of land revenue tax in 18 earthquake affected districts, besides providing 35% waiver in land transfer tax while registering the property on female name. Similarly, many municipalities gave heavy discount on build permit fee for earthquake victims while rebuilding new houses.

Issues to be considered for incentive mechanism

As incortec related to and see plan is soming is available need to work and for the properties of the source of the sourc

However, there are still many issues to be considered. No incentive exists to land use plan and zoning, which is essential for earthquake vulnerable cities in Nepal. Many masons and technical persons were trained after the earthquake; however, there has been no mechanism to ensure that they would be hired in post-earthquake reconstruction. Many of them have been migrated into different countries. Incentive becomes ineffective if the benefit is nominal and the formality of receiving the incentive is lengthy.

Incentive for newly built houses in Bhaktapur

- outling should be less in WH and CM CB.
- fluiding should be less in WH and CM CB.
- fluiding should be less in WH and CM CB.
- fluiding should be less in WH and CM CB.
- fluiding should be less in WH and CM CB.
- fluiding should be less in WH and CM CM.
- fluiding should be less in WH and CM CM.
- Contraction Completion for WH and CM.
- Contraction Completion for WH and CM.
- Fluid from should be an aboverted in Auditing Servin Seation.
- Fluid from should be an aboverted in Auditing Servin Seation.
- Any per lest in should present in Auditing Servin Seation.
- Any per lest in should present in Auditing Servin Seation.
- Any per lest in Seating Seating

Bhaktapur municipality has been giving financial incentives to individual house owners who follow the prevailing building bylaws in world heritage site and old city core zone. At present, it gives 35% of the cost of building materials exposed to outside (bricks, tiles and woods).

Incentives for newly built houses in Sankhu


- Tree rudding Pernit, No
- Bioconta Discontar for building
- pernit of building
- pernit

Shankarapur municipality has also started giving incentives to individual house owners rebuilding their houses in the historic core area. Building permit fee for earthquake victims is made free and a grant amount of NRs 100,000 is given to owners building houses as per prevailing building regulations in the historic core area. National Reconstruction Authority (NRA) also provided additional NRs 50,000 for building houses in a traditional way in the core area.

3 min

3 min

3 min



The municipality has been emphasizing building materials (exposed brick façade, cornices and wooden door and window) for giving incentives. It is yet to formulate architectural design guidelines that define vernacular architectural characters, scale, proportions and texture.

Urban design and architectural design guidelines are essential to address the societal needs, site context and multiple design options, besides planning and building regulations. Urban design guidelines should be linked with different forms of incentive mechanism to encourage real estate developers and individuals. They can be effectively applied to newly developed area as well as already built up area.

White copy good not considered the desired of the consecutive of the considered in exclusions to reconstruct the consecutive and included for the adoption.

Who are all activities that disappended as each of the choice applied to reach developed sease and the absorb both up as no chapending on the level of regulations of building and of dean growth.

Question-answer session



Sessional Plan

Module: Day-session: 3-

II

Time: 1h30 m

Session subject: Urban design techniques in public infrastructure

design and implementation

General objectives

The main objectives of this session is twofold:

- [a] to make participants aware about urban design approach in revitalization of traditional pond in Lalitpur metropolitan city;
- [b] to learn how to ensure active participation of local community into planning and implementation process.

Specific objectives

At the end of this session, the participants will

- [a] understand the urban design approach in revitalization of a traditional pond in Lalitpur metropolitan city;
- [b] identify the historical value to be conserved and present day needs to be incorporated into master plan and detailing; and
- [c] learn how to ensure active participation of local community into planning and implementation process.

Main contents of the session

Training/teachi ng activities	Time duration	Teaching materials	Remarks
	1 min	Urban design and implementation Urbastructure de sign and implementation Day-session 3-II	This session is about urban design techniques in public infrastructure design and implementation.
		# 200 +377(1)-5532064,-5523051 # 277(1)-5532064,-5523051 # 2500 - 18ta Copy (10) grad Com Whom work little angle 10 ###################################	
	1 min	Specific objectives At the end of this sealon, participants will [-] understand the other design approach is neveralization of a traditional proof is calling continguith and the other design approach is neveralization of a traditional proof in calling continguith and other design approach day needs to be become or the translet plan or and design. [-] [Sum have the entering a charge of designs. [-] [Sum have the entering a charge of this path in all commandity forting form day and improvementation process.	The main objectives of this session are threefold. First, it elaborates urban design approach adopted in revitalization of a traditional pond in LMC. Second, it identifies historical values to be conserved and present-day needs to be incorporate into master plan and detailing. Third and last, it demonstrates engagement of local
			community into planning and implementation process.



Ask participants on few issues to sensitize them. First, discuss on how to initiate urban design plan for revitalization of traditional ponds. Second, ask them how to convince municipality, ward office and local community on the proposed design whereas two master plans have already exist, prepared by different agencies? Also, discuss with participants regarding how to ensure best design option that is acceptable to all stakeholders.

1 min

Why pand & public open space are significant?

Segistance of Pood residiation

- part of Matagration make influsive tables yellow - beth again

- part of Matagration make influsive tables yellow - beth again

- separate lated as in the the bay sign, may approximate part (justle);

- community attachment and public sentiment.

Segistance of open space

- spall outside lated to the sentiment of t


Ponds are significant: part of malla period water infrastructure (heritage), landmark, socio-cultural values, special land use (micro climate effect) and public space, a special land use, community attachment and public sentiment. Similarly, public open is also essential in rapidly urbanizing and haphazardly growth area.

1 min



The study method combines quick literature review and historical background of the pond and surrounding areas, field visit and measurement taken including series of discussion with communities and municipal staffs. Urban design approach includes study of history of pond and its transformation, contextual study of surrounding areas, consultation with stakeholders, case study of public open space and other ponds in the Kathmandu valley including construction led by users committee.

1 min



Nhu Pukhu (new pokhari) located at Lagankhel Bus Park in ward no. 5 of Lalitpur Metropolitan City (LMC) is believed to be built during Malla period. Centrally located near the present Lagankhel Bus Park, this traditional pond is not easily visible as it has been circled by buildings from three sides.



There has been some master plans for revitalization of Nhu Pukhu prepared by different agencies in the past. Centre for Integrated Urban Development (CIUD) also proposed a master plan for this area in the past. The focus was on a singular use, i.e., ground water recharge. The detailing includes plantation around the pond area and development of multiple wells on east side for effective ground water recharge. Nonetheless, this master plan has missed many issues associated with the historical values of the pond as well as the present day potential of developing responsive



public spaces with diverse usages. The approach adapted focused on the pond area only without looking the complex in the context of immediate surrounding and larger development framework.

Another master plan for Nhu Pukhu was also recently developed by Lalitpur metropolitan city itself. Like the previous one by CIUD, this plan also inadequately surrounding context, addressed the historical development of the pond and sentimental values of the communities. The master plan simply consists of development of brick and stone stepping around the water body using cement mortar. The plan intends to design based on the existing ground situation rather than identifying the original level and position of walls and stepping around the water body.

1 min



Urban design approach consists of first contextual study, history of the pond and present day needs through consultation with local people, ward officials and municipal staffs. Second, it establishes planning and design principles and based on that a master plan with detailing is prepared.

1 min



Within 500 m of radius, many landmarks structures exist around the pond. Lagankhel Bus Park, the transportation node is about 200 m distance, north-side whereas famous Sapta Patal Pukhu with Ashok stupa is about same distance on east-south direction. Thus, Nhu Pukhu is easily accessible from different parts of the Kathmandu valley. It has huge potential to link with 'Sapta Patal Pukhu' and greenery areas around presently occupied by Nepal Army. Planning and design of the pond needs to consider the surrounding context.

2 min



'Nhu Pukhu' (New Pond) measuring 110.2 m X 84.5 m (approximately) is at present enclosed from three sides with built structure. Only the west side is fronting to the street. Local vegetable market and nursery act as the northern edge whereas there is a brick boundary wall of Nepal Electricity Authority Office on the south side. The eastern edge of the pond is being occupied by shops with ward office (ward no. 5) along the east side and office buildings (such as hospitals and District



Court House) across the road. Immediate land use on the north side of the pond constitutes commercial activities and on the west side is commercial and institutional activities. The water body itself is dirty. Boundary of the pond is not clearly visible and steps around water body are uneven. There is no clear cut boundary of water body and steps around the water body.

Ponds are not only important and integral part of traditional water network system but they are also the most prominent element of landscape of the Kathmandu valley. The traditional water network system comprises of 'Rajkulo' (royal canal, ponds, acquirers and sunken stone waters spouts and wells in a sequential way

Most of the ponds are not natural but manmad with some specific purpose. Based on their location and use, ponds of the valley can not basically grouped into three types. First, ponds located on the upstream (like 'Nhu pokhari' of Lagankhel) of the settlements collect rain and surface water to recharge the aquifers, to subside flood in the habitat during downpours and to irrigate during dry seasons. Second, some ponds built inside the settlements are relatively smaller in size. They collect storm water to recharge local aquifers. They are used for cleaning and washing purposes, besides for duck farming and animal husbandry. The third typology of ponds are located on downstream of the settlements built primarily for controlling flood and landslide in the downstream of settlement.

2 min



However, with destruction of traditional water network system, the functional role of the pond has gradually becoming less significant. In the past this pond has been under transformation especially in three different ways. First, this pond area was encroached while widening the road on the west side. The debris of the road construction plus any type of household or construction wastes were simply thrown into the pond especially on the west side.



The second phase of transformation is characterized by massive encroachment of the pond's peripheral areas. Storage space was created by using CGI sheets on the top step of the pond on southern edge, adjacent to NEA office. This space was later converted into helping desks (for writing application and typewriting, etc.) for those customers coming to the District Court located across the road on the east side. Peripheral space on the north side was converted into open vegetable market using temporary construction of post and CGI sheets.

2 min



Again, the peripheral space on the west side, after widening of the road was used for parking three wheeler, taxis and buses. The remaining eastern edge was rented for private sector by building a single story structures. Thus the pond's peripheral was enclosed through built structures thereby cutting the physical, visual and psychological access to water body from surrounding areas.

2 min



The third phase of transformation is the cleaning of the water body, dismantling of temporary structures and fixing the edges through installing iron bar. Encroachments around the pond periphery has caused pollution of pond water and intensification of dumping of debris. As the pond was full of debris, dozer was used partially to take out some of the debris and to level the dumping on the steps around the pond.

2 min



While visiting the site on April 2019, the pond was found full of muddy water with confusing spaces in the form of steps around the water body. All of its three edges have been encroached buildings on two sides (north and east) and road extension on the west side. The stepping around the water body in four sides were not uniform and they were full of weeds. Construction and household wastes can be seen around the corner covering water in the south-west and south-east corner. One can find weeds around all sides. It was difficult to see even the construction materials used for stepping.



The ward office hired some workers to clean the debris of the earlier structures as well as removal of weeds. By June 2019, the shape of the water body along with surrounding steps are visible. Users committee with representatives from ward office, local people and business community was formed to regulate construction work as well as supervision work so that the financial transparency and sense of ownership can be achieved.

2 min



The size of the water body and the cross section of each side was measured with horizontal and vertical dimensions of each steps in all directions. As there was no uniformity and height of the steps were not uniform throughout the length and width. This was mainly due to haphazard dumping of debris. Stepping were improved over debris after levelling them and new stone masonry walls were built on west side and part of the east side on adhoc basis. Average dimensions of stepping in all sides were measured. There has been provision of rain water harvesting on the west side. A concrete pipe with a storage tank exist on the west side, which is connected through pipes to the nearby 'Sajha building.' While building a new high-rise with provision of basement floor, the local people opposed such construction citing negative implication of natural water flow to and from the pond. A consensus was reached between local people and building owners that the latter party would build a rain water harvesting system to drop all collected rain water from Sajha building to Nhu Pukhu.

2 min



Based on the measurement of the ground condition of the pond, the phase-I activity was proposed along with architectural detailing. design and This implementation should not hamper the overall master plan development. As per site condition, it was proposed to clean the pond's water, build 3'6" wide platform around the water's edge at the lowest level, and then construct a sloped wall along with 3'0" platform benefit the water. Its intention was allow visitors stay at the lower platform by putting their legs inside the water. Moreover, the proposed platform also help to protect children falling down into water. All the debris and

litters will be deposit along this space and it would be easy to clean them. Such tasks do not affect in preparation of master plan. The phase – I work activities roughly consume allocated budget of NRs. 5 million by the end of the fiscal year (June-July, 2019). Hence, the following three major activities were proposed. (a) Site clearance on the lower level of the pond by removing water (1m deep) and sludge (0.5m); (b) Putting one layer of brick along with base and earth ramming below the water level to protect children falling down on water body; and (c) Construction of inclined wall around water bound in the lower level using lime mortar and brick work and pavement of flag stone on the platform of the lowest level.

1 min



While cleaning the deposit inside the water body and clearing the original inclined boundary wall in the lowest level, the situation was found much different than what was assumed in preparation of cost estimate. First, the volume of debris below water even to clear the inclined wall was much more than expected. Second, the water body on the west side was covered by debris more than 2 feet wide. All those garbage were removed to clear the inclined walls encircling water body. Third, the existing levels of different steps were not the original one but created by dumping garbage on ad-hoc basis at different time period. On the south side, the original level of different steps was identified by digging part of the section of the west side stepping. It was found 15 feet wide platform and 8 feet wide (top level) with inclined walls of 7' 6" in difference in each

1 min



The second level of inclined wall on the south side was rebuild with some design modification, maintaining the original elevation and shape. Along the inclined walls, a public space is created at alternative location by recession the inclined wall inside the wall. For better linkages, brick steps were also planned at alternative level. Traditional materials and construction technology were employed for rebuilding the damaged portions of the pond. For instance, a layer of black cotton soil over inclined walls, use of lime surkhi for brick and stone bonding and use of



bricks and stones (available in the site) further confirm the adaptation of conservation strategy for revitalization of historical pond.

After contextual study of the site and cleaning of the debris from water and around the peripheral area including series of consultation with various stakeholders, some important urban design principles were established before preparing master plan for revitalisation of the pond. It has basically three principles: Retain historical evidence/reminisces wherever possible; create meaningful/responsive public spaces with activities/facilities to attract and engage people (value added activities); and cost effective design and detailing and incremental/phase wise construction.

1 min



The original water edge of the pond needs to be retained by removing the covered debris especially on the west side.

1 min



The historical evidence or reminisces available in the pond especially the width and height of the stepping on the south side should be retained wherever possible. Moreover, the original water edge has also to be protected by removing the debris from water body on the west side.


1 min



There has been permanent encroachment of pond areas on the north and east sides which can not be regained. Only on the south and east side, there have been larger spaces around the water body. If the cross sectional width existed at present on south side is drawn around all sides, then half of the streets on west sides should be within the pond and the existing nursery and vegetable markets on the north side were built on the pond's space. Though there exist single story shed and ward office, then can be removed when necessary, as ownership lies to Lalitpur metropolitan city. Hence, the first position made is to retain the original position and height and width of steps on the south side of the pond only. Thought there are adequate set back of the pond on east side, continuation of stepping of the south side towards east is not possible due to

variation in levels on the setback on east side.

1 min



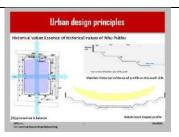
In order to retain the remaining evidence of the historical pond of Nhu Pukhu, the original edges of water body is identified by removing about 2' of debris from water body on the west side. While studying similar size of ponds in other parts of Kathmandu valley, it has been revealed that most of the ponds do have platform in all four directions projected towards the water body from the central point, which was also found at Nhu Pukhu. So, this central platform will be restored in all direction in the master plan. The stepping spaces around the water body in all sides are being filled up with debris dumped in the past. Stone retaining walls were built on the east and west sides without any foundations.

2 min




Historical values can be retained and promoted in three different ways in this project. It can be incorporated into planning and designing of public spaces, in selecting building materials and defining construction technology to be adopted. Responsive public spaces can be achieved through combination of many things. Variety of spaces need to be created for diverse activities associated with public (with free spaces access), disaster management perspective, ecological conservation point of view contemporary usages. Cost effectiveness can be achieved through balancing cutting and filling materials, use of natural elements as building materials (bricks and stones) and reusing the available materials in the site.

2 min



The inclined sloped walls at different elevations on all sides has functional meaning as it ensures maximum rain water collection. Similar detailing has also been found at Bhajya Pukhu (with similar purpose) in Bhaktapur. Thus, the bowl shaped profile of Nhu Pukhu will be conserved. As mentioned earlier, the water's edges and profile of stepping on south sides will be retained in their original shape and size. As the setback of pond around water body will not be uniform in all four direction, it is decided to maintain the balance of space and activities across



both horizontal and vertical axes through asymmetrical means.

There are four levels of steps on the setback of the pond on south side. If the platform at the lowest level is considered 0', then there are three levels: +6', +12' and +18'. However, such levels are not available on the three sides due to encroachment and dumping of debris in the past. On the north sides, only two levels are available: +0' and +6'. In the case of east and west sides, the available two levels are of +0' and +12' only. Hence, continuation of platform is possible only on the lowest level (0' level only). Again, the platform on the south side will be comparatively wide against the other three sides. As the visitors movement around the peripheral areas are essential, four corners spaces are designed as 'transitional spaces' so that there would be continuous movement of visitors around all sides of the pond. Again, there would be three welldefined access to the pond: east and west side and the third one is proposed to link directly to the vegetable market on the north side. As vegetable market is essential for the local communities, which is also a means of attraction of visitors, so it was decided not to dismantle the existing vegetable and nursery markets but to redesign them by integrating with pond's spaces.

2 min



Above mentioned various conceptual ideas are further developed to prepare the master plan. Public spaces are created on north and south sides through various means: extra stepping of different heights, recessed spaces and transitional spaces at each four corners to make smooth movement of visitors at different levels. Moreover, these spaces are also equipped with streets furniture and other facilities to engage people longer time within the pond premises. These are the two spaces where the water views can be best obtained with minimum disturbance. Another major activities are planned on the east and west side spaces adjacent to streets. On the west side, the available flat land is minimum and this space has been dedicated for physical fitness activity. There would be provision of few bicycle parking too. Similarly, the spaces on the east side,

comparatively large (after demolition of the existing row of sheds including present ward office) are proposed to develop as 'flexible spaces' for multiple activities at different time period. This comprises of open spaces for emergency situation, storage of emergency kits (at the south-east corner), public toilet (on the north-east corner) and information displace stand adjacent to public toilet. Bicycle parking has also been planned in this side too.

2 min



Among the four sides, the southern part will be more active, as it has multiple activities proposed. To save the space and budget, the existing boundary wall (brick) of NEA will be screened through greenery cripplers placed on iron and bamboo posts. To break of monotonous, the entire wall are divided into sub spaces with different design for cripplers. On the uppermost platform, there will also be street furniture (semi-covered) of different design for privacy and feeling of personal space. The corner spaces will have well-defined umbrella for socialisation and protection of rain and sun. The middle platform on the south side is planned for not only movement around the water body but also created public spaces in the form of recessed walls and steps of different heights and materials. Those public spaces will be equipped with mobile charging facilities using solar power and dustbin with different pots. To avoid children falling into the water, street lighting has been lined up at lower height thereby creating a sort of barrier between the lowest level platform and water body. Even with increase of water level, these lamps will not be affected.

2 min



The middle platform on the south side is planned for not only movement around the water body but also created public spaces in the form of recessed walls and steps of different heights and materials. Those public spaces will be equipped with mobile charging facilities using solar power and dustbin with different pots. To avoid children falling into the water, street lighting has been lined up at lower height thereby creating a sort of barrier between the lowest level platform and water body. Even with increase of water level, these

lamps will not be affected. Another important activity proposed on the north side is the mini open theatre utilizing the stepping proposed to have direct access to the vegetable market. It is assumed that the existing vegetable market will dismantle and redesign with more integration towards the pond area with provision of restaurants (terrace level) on the first floor. The central platform extended towards water body can act as a stage with continuous stepping in front will help to carry out small functions.

2 min



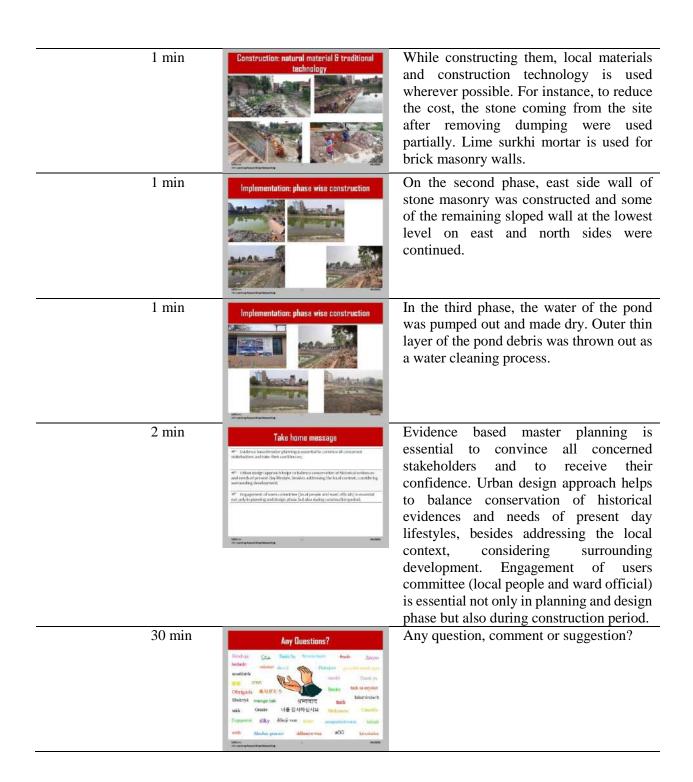
On the west side, there would be only two levels connected with a stairway divided into two levels. From the mid-landing, it is connected to the platform at level +6' on the south side. As the available flat space at the upper level is narrow in width, instead of the boundary wall, only soft boundary in the form of short steel post is proposed. Moreover, the floor level is kept as pedestrian footpath level. However, this space will have combination of tiles and greenery and those tiles will be porous for better ground water recharge. Physical fitness equipment is proposed here so that the street users and nearby communities would be benefitted. There are spaces for parking few bicycle. One can see a good panoramic view including water body from this side. The existing trees will be retained an adjusted in design. There will not be a visual prominent or well-defined entry point from this side due to lack of adequate space. It will merge gently with the footpath and street.

In fact, the conceptual master plan was finalised after series of presentation at ward level as well as at the municipality with different stakeholders.

1 min



As this is a multi-year project replying with annual budget allocated by the Lalitpur metropolitan city, the work has to be carried out phase wise. In the first phase, some part of the lower sloped walls and stepping on the lower part on the south side were constructed.



Sessional Plan

Module: Day-session: 3-

III

Session subject: **Debt financing for municipal infrastructure** Time: 1h30 m

development

General objectives

The main objectives of this session is twofold:

[a] to make participants aware about debt financing and public private partnership method for municipal infrastructure construction;

[b] to make participants understand on demand and supply of municipal infrastructure in Nepal as well as case of construction of pedestrian overhead bridge construction in Kathmandu valley.


Specific objectives

At the end of this session, the participants will

- [a] understand about debt financing and public private partnership (PPP) for municipal infrastructure provision;
- [b] learn about demand and supply on urban infrastructure in Nepal; and
- [c] review the case of pedestrian overhead bridge construction in Kathmandu valley with contractual agreement with private sector.

Main contents of the session

Training/teachi ng activities	Time duration	Teaching materials	Remarks
	1 min	Peter financing and public private development Page 197 (b) -552004 -553055 Fig. 9-377 (b) -552004 -553055 Fig. 9-37 (b) -5520	This session discuses on debt financing and public private partnership (PPP) for municipal infrastructure development in Nepal.
	2 min	At the end of this resision, participants will [a] understand debt financing and public private partnership for municipal instantiant time provision; [b] learn about demand and supply on unban infrastructure in Hepat. [c] to review the case of pedestrian over head bridge construction by Self-mentals welley.	At the end of the session, participants will understand debt financing and public private partnership for municipal infrastructure provision in Nepal, learn about demand and supply of urban infrastructure in Nepal and review the case of pedestrian overhead bridge construction in Kathmandu valley.



Urbanisation in Nepal is not largely due to an economic structural transformation. It is mainly because of combination of four extensions reasons: (a) of town's geographical area, (b) increase in the total number of towns, (c) natural growth rate of population and (d) rural-urban migration. have mostly Urban areas grown haphazardly, expanding over flood-prone areas, and agriculture has remained the main economic activity in most areas. urban Moreover, growth has not transformed adequately potential production sectors in the hinterlands. While considering the old 58 municipality only, one municipality in the mountain region covers about 25,909 sq, km area whereas the corresponding figure is just 1,173 in Tarai region. In hills, one municipality covers about 48 km diameter with area of 2,272 sq. km.

2 min

Uneven investment in municipality			
Managerty	Alcohol incl	Physiotics storody	Capital suppositions in Affa powing Arts
Studiolist.	50.96	1,040.06	1.16(60)
Dallery.	2136	2775.91	\$9,700
Margos	3.9	1100/8	505,318
fareix :	536	319177	1792.066
Morrano	536	11.50172	3,007,004
Kathananda	0.0	10,000 05	19912
Lebe	95.18	12,346.41	358000
Dharm:	10.36	1,96.65	395,630
Yyen	3,79.300	3021t	85.2W
Grisher	2(7.9)	117.0	65.300
Distance	142.0	905 14	290211
Dhirgeli	900.73	7650	19(39)
Hatenbonger	11124	125.17	57300
American	198.86	118,37	27 948

Infrastructure development is the backbone of city planning and design, defining the quality of life of city dwellers. Access to various amenities and facilities by all groups is essential. There are wide variations in terms of population density and per capita investment (as well as per sq. km. area) among the cities in the same ecological belts (and development region) as well as across different ecological and development regions (considering old 58 municipality and their earlier boundary). Banepa municipality has only 5.56 sq. km area whereas Triyuga municipality covers 319.88 sq. km. In terms of population density, Amargadhi having 160.00 person per sq. km is the least dense city against the most dense Kathmandu with 20,289.00 persons per sq. km. Similarly, Triyuga invested just NRs. 251,230.00 per sq. km. of area (the lowest investment) compared Bhaktapur, invested NRs. 44,452,440.00 (highest) in 2013 according to municipal's total expenditure (including administrative expenses). Such inequality is also observed in terms of per capita investment: Lekhnath spending only NRs. 11,000.00 (minimum) compared to NRs. 29,000.00 in Dhulikhel (maximum).



At present, per capita urban infrastructure investment in Nepal is about \$13, compared to \$17 in India, \$116 in China, \$127 in South Africa and \$391 in the UK. For low income country like Nepal, 7.5% of its gross domestic product (GDP) needs to be invested in urban services: 4.2% for investment and 3.3% for maintenance and operation. However, Nepal's present investment in urban infrastructure is just 0.8% of its GDP, compared to 5.7% in India and 9.3% in China. It is inadequate even for meeting the required operation and maintenance costs of core urban services, let alone for financing the additional requirements of civic services and other urban infrastructure. India is annually investing at least \$50 per capita (average) for urban infrastructure.

2 min



For the same level of investment, Nepal needs to invest \$166.50 million per year for its 4.50 million urban population (considering only 58 municipalities). Another rough estimate calculated by Town Development Fund (TDF) reveals the needs of NRs. 41 billion for urban infrastructure. Nepalese municipalities invested nearly NRs. 1,128,288 million as 'capital investment' in basic services (such as road, drainage and water supply) in the fiscal year 2005-'06. On average, municipalities incurred NRs. 344,380.00 for 'capital investment' in every square kilometre improvement (total municipal area of 3,276.28 sq. km.). Between 1990 2003, Nepal's private foreign investment as a percentage of GDP only grew by 0.3% in aggregate. This minor increase in private sector financing was not sufficient to offset the impact of a decline in public infrastructure spending in the last 17 years. The declining levels of capital and recurrent expenditures have also affected kev infrastructure greatly development in Nepal. Finally, low levels of investment also had an impact on the overall quality of infrastructure. The global competitiveness report 2008-'09 ranked Nepal among the lowest South Asian countries in overall infrastructure quality.




Generally, the municipal sources of funds comprise of taxes (property, license fee and entertainment tax), users charges (water, sewerage and drainage, etc.) and lease income (rental from land, building and market) including grants from the central government. Such conventional financing techniques are often insufficient meet the funding required for infrastructure development. Even if tax defaults are low and user fees are collected, municipal's own revenues are often not sufficient to fulfil the demand of infrastructure provision and services. These local bodies vary substantially in their revenue basis and tax administration capacity, and their service delivery potentials and the scope of services provided are diverse.

2 min



2 min



There was about only NRs 5 billion per annum for capital infrastructure investment in Nepal some 10 years back (when there was only 58 municipalities), However, the demand was about NRs 45 billion per year thereby making gap of NRs 40 billion per year.

address this gap, the Town Development Fund (TDF) since its inception in 1987 has been providing technical and financial supports through grants, soft loans and loan with the support of the Government of Nepal and various donor agencies. Municipalities in Nepal are still highly depended on grants from central agencies. During fiscal year 2005-'06, about NRs. 2.470 billion have been transferred to municipalities with NRs. 1.9 billion from the then Ministry of Local Development alone. Department of Urban Development and Building Construction contributed NRs. 130.6 million and Road Board Nepal about NRs. 137.9 million. Town Development Fund contributes accounts about NRs.293.8 million. Since the basic services (roads, water supply, health facilities etc.) are provided by the central government, limited room is left for local bodies' initiative to approach TDF, a financial intermediary. The scope of TDF's loan operation in total local government spending is still negligible (11% in 2005, declining to 3.5% in 2009) and does not at all bridge the fiscal gap to meet the development requirements of the



municipalities. All these have caused huge resource gap between supply and demand of urban infrastructure

While analyzing the borrowing capacity for loan of the old 58 municipalities based on their revenues and expenditures, it has been found that only 24 no of municipality can borrow more than NRs 10 million per year, another 27 no of municipality has capacity of borrowing NRs 5 million the rest 7 municipalities can borrow less than NRs. 5 million per year.

So, it is very much clear that municipalities need to see alternative method besides the debt financing for infrastructure provision such as public private partnership. It is estimated that about 30% of the investment requirements would have to be met through market engagement in the form of PPPs or debt financing.

The infrastructure needs are dynamic and therefore changing over time in line with the socio-economic advancement of a nation. TDF shall play a multiple roles to sustainable infrastructure ensure development thereby enhancing quality of life of urban dwellers. It shall expand its funding sources with supports from various donor agencies as well as government of Nepal. Municipalities in Nepal need technical assistance to improve borrowing capacity and management of infrastructure assets. Capacity of both TDF and municipalities need to enhance in project identification, priority, planning & development including implementation and post construction operation and maintenance. In addition to these, provincial and central governments' grants to municipalities should also to be enhance.

2 min



2 min



2 min



PPP means an arrangement between government statutory or entity government owned entity on one side and a private sector entity on the other, for the provision of public assets and/or related services for public benefit, through investments being made by and/or management undertaken by the private sector entity for a specified period of time, where there is a substantial risk sharing with the private sector and the private sector receives performance linked conform payments that (or


benchmarked) to specified, predetermined and measurable performance standards.

2 min



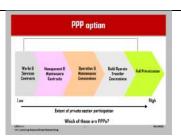
The key of PPP is to harness private sector's profit motive, by incentivizing them to provide better quality service and earn reasonable return. PPP does not necessarily increase user tariffs. Money for PPPs comes from private sectors but the public sector still can play a lot of meaningful role.

2 min



PPPs come in many shapes and sizes. It can be successfully used in different sectors: power, transport, urban, education, health and so on. Private sector can participate through several ways: performance/management contracts, leases and concessions (BOT, BOOT, BOO, DBFO, etc. – designing, building, financing, own, operation, maintenance and transfer)

2 min



PPP has multiple option. It can vary from works and services contracts to full privatization with maintenance and management contract, operation and maintenance concessions and operate transfer concessions. Involvement of private sector will be low in works and services contracts but will be high in full privatization.

2 min

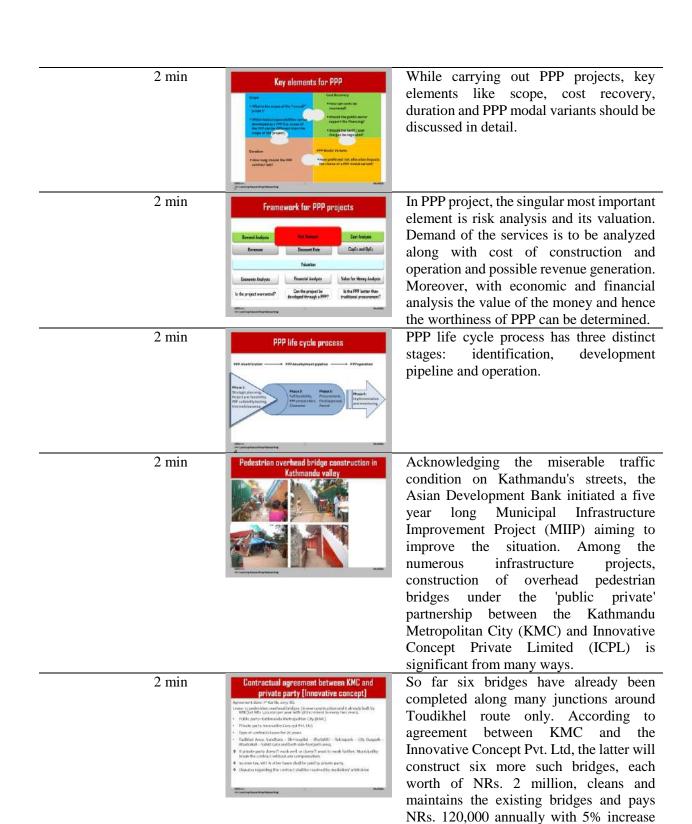


PPP project can be of different type and nature. They may be financially free standing projects such as Toll Roads, bridges, telecom services, port projects. They may also be projects where government pays for services. For instance, roads built by private sectors but the government pay the shadow tolls against performance. In UK, prisons, education, health services, defense related services belong to this type. Projects sometimes may be of hybrid nature.

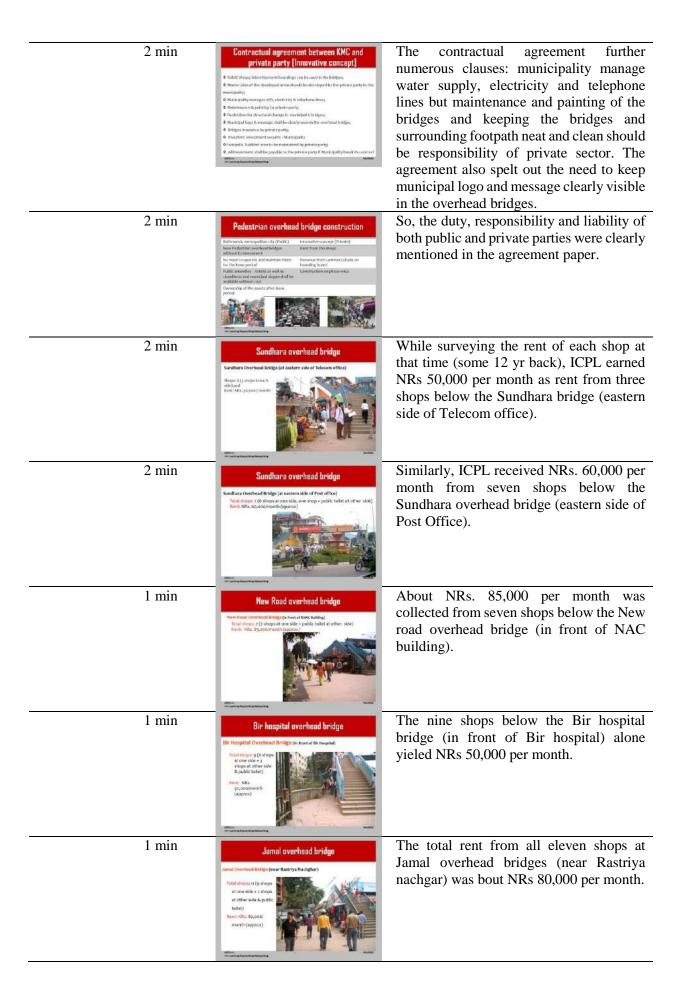
2 min



PPPs have some pre-requisite condition. The public entity should have the enabling authority to transfer its responsibility: enabling legislative and policy framework or an administrative order to that effect. Engagement with a private partners should bring in value for money. The instrument of transfer is the contract or concession agreement.



of royalty per year to KMC in lieu of allowing commercial display in removable boards and shutters below the bridges.





The eleven shops below Bhotahity overhead bridge (in front of Durbar high school) provided NRs. 80,000 per month for the private sector.

2 min



The KMC has simply failed to conduct detail feasibility study and financial calculation while dealing with ICPL. The latter party earns nearly six million each year: more than NRs. 3,00,000 just from the forty-four shutters and around NRs. 1,50,000 - 2,00,000 from the commercial boards but pays only NRs. 1.20,000 to KMC. On the issue directly related to pedestrian comfort neither the ICPL is interested to keep bridges and the surrounding areas neat and clean without street vendors and beggars nor does the KMC enforce the private party to do so. One can always find bridges full of scattering of paper, cans and bottles and other small pieces of rubbish together with formation of puddles on the stairs during rainy seasons. Moreover, extension of commercial activities from lower part to the upper parts of the bridges including occupying of almost half of the spaces by vendors and beggars have made pedestrian movement inconvenient but promoted commercialisation of public spaces. People have lost the sense of orientation while using the overhead bridges at the Ratna-park junction due to blockages of road view by the commercial boards.

2 min



Though the objectives of the recently constructed overhead pedestrian bridges at different location in central Kathmandu to smoothen vehicular traffic and to ensure safe pedestrian crossing on busy streets are fulfilled in a narrow sense, it has introduced new set of problems of narrowing down the existing street sidewalks (footpaths), making pedestrian movement pattern inconvenient and degrading the unique streetscape scene. It is possible to meet the same objectives through effective traffic management including control of illegal encroachment of sidewalks and integrating transport planning and land use activity in broader context giving pedestrian movement network first priority as pedestrians always prefer to take visible short route at grade (street) level in their trips.

Debt financing is necessary for basic infrastructure provision in municipalities in Nepal. Public private partnership is another technique of building infrastructure for win-win situation on both parties (public and private); Project appraisal and financial calculation should be done effectively for successful implementation of PPP projects, which is not the case for pedestrian overhead bridge construction in Kathmandu valley

26 min



Any question, comment or suggestion?

Sessional Plan

Module: Day-session: 3-

IV

Session subject: **Municipal planning process and implementation of** Time: 1h30 m

projects through community participation

General objectives

The main objectives of this session is twofold:

[a] to study municipal annual planning process, and

[b] to study implementation of projects through community participation

Specific objectives

At the end of this session, the participants will

[a] understand the annual municipal planning process

[b] learn about implementation of projects through community participation and its multiple advantages.

Main contents of the session

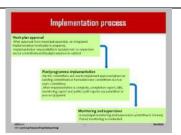
Training/teachi ng activities	Time duration	Teaching materials	Remarks
Activity 1: Introduction of the topic	1 min	white form short street The street short stre	It is important to understand the municipal annual planning process and implementation of projects through community participation.
Activity 2: Specific objectives and expectation of learning by participants	2 min	Specific objectives At the and of this section, participant with Distriction of the remotive (after mig precose.) Distriction of professed after one precision of professed according to the section of the se	The main objectives of this session is twofold: to understand annual planning process in municipality and to apprehend implementation of projects through community participation.
Activity 3: Ask participants at least three different questions	3 min	What are you opinions on these issues? How manageditio propose their aread programs? What are the benefits of engaging consecrables to any beneficials and prodector.	Participants will be sensitized through discussion over how municipalities prepare their annual programs? And what are the benefits of engaging communities in implementation of projects?
	2 min	Waling municipality's organization chart (**data generative of the control of th	After restructuring of the state as per 2015 new constitution, there are seven provinces and 293 municipalities with 753 local units. Based on the size and capacity of the municipality, the organization chart differs from one to another. Nonetheless, there are many sections like administrative,



legal, finance, urban development, etc. are common to all types of municipalities.

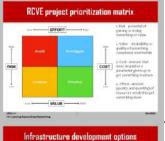
There are seven basic steps to be followed for preparation of annual municipal plan. In the first and second steps, the municipal budget is determined around Dec. - Jan. Ward level meeting and community consultation take place in the third step around Mar-Apr. In step four, each ward priorities plans from the listed/submitted plans and finalize it. In step 5, municipality review all the plans received from different wards and prepare a final list by combining all the plans received and prioritizing them. Municipal sections can also prepare the plans based on their past experiences. In the step six, municipality presented the plans to municipal assembly for approval during the month of June. Municipal assembly approves the list of plans in step seven around July each year.

2 min



After approval from municipal assembly, an integrated implementation work plan is prepared. Implementation responsibility is handed over to respective committees and budget advance realized. The approved plan or program is ward implemented through completion report, bills, monitoring report and public audit reports are submitted to process payment. A municipal monitoring and supervision committee is formed for periodic monitoring.

2 min




Municipality and wards can use RCVE (risk, cost, value and effort) technique to prioritize projects submitted from communities and wards.

3 min



Municipalities at present can implement development projects in different ways. First, the infrastructure projects approved by municipal council have budget allocation and will have no problem for implementation. Municipalities receive conditional grants from province central government implementation of specific programs. Also, municipalities can sometimes approach to Town Development Fund for debit financing for financially viable project. In addition to these, municipalities





This project was selected by local community and then Karyabinaya municipality. Bungamati Area Reconstruction and Development Council (BARDeC) and neighborhood (tole) committees were formed. Community users' committees were oriented. The was structure damaged dismantled. Another NGO known as Centre for Integrated Urban Development (CIUD) was also involved.

2 min



UN-Habitat and CIUD supervised the dismantling of the 'Ta falcha,' collected the usable materials such as carved wooden post and door or window frames and panels, bricks and stones. The quality of construction work was also checked. Part of the 'Saula' library was used as site office. During the construction work at both sides, the local communities had shown more concern and interest by acquiring more information about design and detailing as well as by suggesting design solutions.

2 min



Minor modifications in design of public rest houses (open wooden colonnades at the corner of the ground floor was shifted to the center by making solid wall at the corner and slight change in alignment of window opening on the ground and first floors) were made to make the structure safer against earthquake.

2 min



scheduled to complete was construction work within four months, starting from March 2017. Most activities were completed as per proposed schedule. however, various activities associated with output 2 were delayed by a week due to combination of heavy rains during the months of March and April, local election held on 14th May 2017 and ritual of ground breaking ceremony to be carried out only on auspicious time and day. Searching good quality of wood in the market and traditional type of clay roofing material also consumed almost one week. The frequent raining in the months of May and June also hampered the construction work. All these events delayed the completion work by almost two weeks.



BARDeC and local people. Besides these, frequent rains and local elections also

hampered the construction work. Many workers took leave from the work to plant rice in their field in the months of May and June.

3 min



For the reconstruction of public rest house at Machchendra Bahal, the estimated total cost came out to be NPR 7,385,885.12 About 25% (10% by direct community contribution in kind and 15% for reusing the materials of the dismantled structure) of this amount, i.e., NPR 1.846.471.28 was estimated to be contributed community's side. The remaining 75% amounting NPR 5,539,413.84 would be supported by UN-Habitat. The estimated total construction cost for revitalization of De Pukhu at Kota Tole was equivalent to NPR 2,546,928.00. In this project, 10% of the total cost was expected through community's contribution in Combining both these two demonstrating projects, the estimated total construction cost came out to NPR. 9,932,813, equivalent to US\$ 91,328. Out of this total cost, community's contribution would be 21.16% equivalent to **US\$ 19,319** and the remaining 78.84% (equivalent to US\$ 72,009 would be contributed by UN-Habitat.

2 min



Engagement of user's committees of local people in planning and implementation of infrastructure project has multiple benefits. As they were engaged from concept to completion, they took the sense of ownership and actively contributed in reconstruction work. The total construction cost has significantly reduce due to their contribution. As local people were engaged in the reconstruction, they also got job at lease for the short term. Quality control was possible. Above all, the local communities built a relationship with ward office and municipal staffs.

3 min



Numerous lessons can be learnt from this session. Present municipal planning process allows direct engagement of local people through ward in identifying their needs/desires in the form of projects. Municipality can select the projects based on local needs, balance development and socio-economic benefits of citizens. Finally, active community participation in infrastructure development have multiple

benefits and should be encouraged in future too.

30 min

Any Questions?

The property of the

Day 4 Review of municipal works and preparation of group exercise

Sessional Plan

Module: Session: 4-I & II
Session subject: **Sharing of review of municipal projects and** Time: 1h30 m

discussion

General objectives

The main objectives of this session is twofold:

[a] to share planning, designing and implementation of different types of municipal projects;

[b] to compare those implemented projects with urban design approach and techniques to find out the gaps and improvement possibility.

Specific objectives

At the end of this session, the participants will

- [a] learn different types of municipal projects: planning, designing and implementation including post-construction management;
- [b] share among participants on various issues and problems faced during the development process; and
- [c] observe those already implemented projects from urban design perspective and realize the areas for improvements.

Training/teaching activities	Time duration	Teaching materials	Remarks
Activity 1: Each participant will share experience of municipal project implementation	@5 min	Meta card and fixing in the brown paper	While sharing the experience of municipal project implementation, focus will be on (i) planning, designing and implementation process, (ii) problems faced and issues raised and (iii) agencies involved, budget allocation and related legislation.
Activity 2: Categorization of projects and issues and problems faced	10 min	Grouping of meta cards as per projects and issues	All the meta cards can be grouped as per nature of the project (physical, economic, social, etc.) and the issues/problems faced during development process. Those issues might be associated with weak planning, lack of community participation, failure of individuals to follow building bye laws and National Building Code, cost override, delay in implementation and so on.
Activity 3: think of those identified issues and problems from urban design perspective	25 min	Meta cards grouped and fixed over larger brown sheets	Discuss, brainstorm and facilitate on how those problems and issues raised during the development process could have been addressed through urban design approach, techniques and strategies.

Activity 4:	10 min	Identify the lessons to be learned from
Lessons learned		the past mistakes and proposed
		recommendations for the future
		municipal project design and
		implementation.

Day 4 Discussion on possible sites, issues and detailing of the project for group exercise

Sessional Plan

Module: Session subject: **Discussion on possible sites, issues and**

detailing of the project for group exercise

Session: 4: III - IV Time: 1h30 m (each

session)

General objectives

The main objectives of this session is twofold:

[a] to find out possible project for group exercise; and

[b] to prepare a check list for each exercise for site visit

Specific objectives

At the end of this session, the participants will

[a] come us consensus for possible projects for group exercise;

[b] develop check list for each project; and

[c] understand the parameters to be observed during site visit

Training/teaching activities	Time duration	Teaching materials	Remarks
Activity 1: Brainstorming and discussion over development of possible projects for group exercise	@20 min	Writing over brown paper	Discuss over possibility of developing a project for group exercise based on the earlier categorization of various municipal activities/projects as per their nature and features.
Activity 2: Group formulation and refinement of discussion towards finalization of projects for group exercise	@10 min	Writing over brown paper	Divide the whole participants into 4-5 groups, each group comprising at least 4-5 participants. Ensure that each group is balanced in terms of gender and educational background (architect, draft person, engineers, overseers, etc.) Develop at least four-five different type of projects for group exercise. Make sure each project for group exercise is relevant to municipality and has activities that resembles to municipal activities.
Activity 3: Finalize the possible projects for group exercise	@30 min	Writing over brown paper	Possible projects for group exercise might be of different natures: [a] Master layout plan preparation of any proposed land pooled area, (b) pedestranization of mixed use area (existing one) through improvement of footpaths, instalment of street furniture and public amenities (street lighting, dust bins, signage, street marking, etc.), (c) development of public open spaces by

improving	g linkages, linking with surrounding
buildings providing water, p activities groups, features, (neighbor design g mechanis Activity 4: Assign @30 Writing over the group with min brown paper project wl project of group exercise base on individual interest, educational background and work experience Development on 'pedestrian's continuous pedestrian's differently floor use light and characters.	g public amenities such as drinking public toilet, furniture and other to engage people of different age and (d) identification of salient heritage values of historic districts rhoods) and formulation of urban guidelines along with incentive and for conservation of townscape. The ment of important check list for each thile visiting site in next session (Day instance, to carry out group exercise stranization of mixed use area' check be: width of the footpath and its us network, available facilities for in, safety and security condition, by of using foot path by blinds and by able persons, linkage with ground of buildings on both sides of streets, and ventilation on streets, street is and so on. Also, ensure the list of data and other information required

Day 5 Site visit, observation, mapping and discussion

Sessional Plan

Module: Session: 5-I-II
Session subject: **Site visit, observation, mapping and** Time: 1h30 m (each

discussion session)

General objectives

The main objectives of this session is twofold:

[a] to gather information as per check list and to note down site specific situation; and

[b] to make oneself familiarize of the site context for group exercise

Specific objectives

At the end of this session, the participants will

[a] gather adequate information of the site for group exercise;

[b] take not of site specific information and data through different means; and

[c] understand the site context and major issues and problems.

Training/teaching activities	Time duration	Teaching materials	Remarks
Activity 1: Visit the site along with check list and maps	@30 min	Writing over note paper and plot on the map. Also take pictures	Each group with visit the site along with check list and maps. Each member of the group observe the study area focusing on the aspects mentioned in the check list, take pictures, note in the map and draw other information as necessary.
Activity 2: Note down site specific issues and problems	@20 min	Writing over note paper and plot on the map. Also take pictures	Each member will not only rely on the check list but also take note of site specific issues and problems, talk with local people and visitors for extra information.
Activity 3: Discuss with other members of the group and teacher whenever necessary	@20 min		Discus with other members of the group and teacher on various issues during site visit in order to get maximum contextual knowledge.
Activity 4: Familiarize with site context and various issues to be addressed	@20 min	Writing over note paper and plot on the map. Also take pictures	Each member of the group makes the site context familiar by collecting sufficient information through different means and noting them.

Day 5 and 6: Group exercise and discussion and preparation for presentation

Sessional Plan

Module: Session: 5/6: III-IV/I-IV Session subject: Group exercise, discussion and preparation Time: 1h30 m (each

for presentation session)

General objectives

The main objectives of this session is twofold:

[a] to identify the major problems and issues associated with the given site; and

[b] to propose key solutions and recommendations in the form of master plan, guidelines and policies.

Specific objectives

At the end of this session, the participants will

[a] understand the major problems and issues associated with site;

[b] develop a framework for addressing those issues and problems by combining the information of the site and knowledge gained from previous various lectures from Day 1 and [c] propose some key solutions along with recommendations.

Training/teaching	Time	Teaching	Remarks
activities	duration	materials	
Activity 1:	@30	Meta card	Familiarize the site context by mapping and
Critically review	min	and brown	writing various information collected during
the information		paper	site visit over maps so that all information are
collected from site			available in a collective way for all
			participants in the group.
Activity 2: Develop	@20	Meta card	Each participant can develop a separate
a framework based	min	and brown	framework based on personal observation and
on site context and		paper	understanding of the site context.
knowledge gained			
from lectures in			
previous days			
Activity 3:	@20	Meta card	Each participants can develop a conceptual
Brainstorming	min	and brown	plan along with solutions for the identified
among group		paper	problems and issues. Brainstorm among
member			themselves on each issue and problem.
Activity 4: Finalize	@20	Meta card	Finalize the conceptual plan and other
the conceptual plan	min	and brown	detailing by incorporating views by
along with other		paper	respecting views and ideas of each
detailing			participants through intensive discussion and
			consensus building. Also, prepare final
			presentation materials.

Day 7: Group presentation and discussion

Sessional Plan

Module: Session: 7: I-III

Session subject: Group presentation and discussion Time: 1h30 m (each

session)

General objectives

The main objectives of this session is twofold:

[a] to carry out group exercise and present their outcome; and

[b] to share the presentation done by each group and to discuss over their proposals and solutions.

Specific objectives

At the end of this session, the participants will

- [a] able to come out with solutions of various problems and issues identified in the given site;
- [b] develop the capacity of working in a team; and
- [c] able to understand others presentation and commenting on them.

Training/teaching activities	Time duration	Teaching materials	Remarks
Activity 1: Set the regulations for presentation: allocated time, use of media and presentation format, if needed	@50 min	ppt presentati on along with using meta card and brown paper	Depending upon the number of group, they can be assigned the presentation time plus discussion time. If time does not allow, it is not necessary to make presentation by all members of the group, as it's a group presentation. A general format can be given to them as they need to focus on understanding of site context, preparation of framework, data analysis and synthesis, problems identification before drawing conclusion and proposing key recommendations. For clarity, they can be allowed to use multiple media: pp presentation along with paper presentation over brown sheets.
Activity 2: Encourage active participation of members of other groups in question- answer session.	@30 min	ppt presentati on along with using meta card and brown paper	Facilitate the question-answer session by encouraging some questions from other groups. Also make sure that members of other groups also attend the presentation. For that if necessary, submission can be taken before starting the presentation.
Activity 3: Encourage each group by commenting on their presentation on various issues and problems.	@ 5 min	ppt presentati on along with using meta card and brown paper	Facilitate each presentation by quickly commenting on their strengths and weaknesses on various issues during presentation itself so that the participants can develop confidence level.
Activity 4: Make overall comments and review over all presentation	@5 min	ppt presentati on along with using	Its always recommended to make overall comments over presentation at the end of all presentations by the facilitators.

ī	meta card
8	and brown
I	paper

सत्र योजना

मोडुलः अर्वन डिजाइन (Urban Design) सत्रः २८

समय ९० मिनेट

विषयः कार्य योजना, प्रशिक्षण मूल्याङ्कन तथा समापन

साधारण उद्देश्यः यस सत्रको अन्तमा सहभागीहरुले सिकेका कुरालाई आफ्नो कार्यक्षेत्रमा कसरी कार्यान्वयन गर्ने बारे कार्ययोजना तयार भएको हुनेछ।

निर्दिष्ट उद्देश्यः सत्रको अन्तमा सहभागीहरुले

- सिकाई कार्यान्वयन गर्ने बारे कार्ययोजना तय गर्न सक्नेछन् ।
- समग्र प्रशिक्षणको सिकाई उपलब्धी मूल्याकङ्न गर्न सक्नेछन्।
- प्रशिक्षण कार्यक्रमको औपचारिक रुपमा समापन हुनेछ।

सत्रका मुख्य विषयवस्तुः


- कार्य योजना तयार
- प्रशिक्षण अपेक्षा पुनरावलोकन
- प्रशिक्षणको संक्षेपीकरण
- प्रशिक्षण पश्चात जानकारी
- प्रशिक्षण मूल्याङ्कन
- प्रशिक्षण समापन

प्रशिक्षण – सिकाई क्रियाकलाप	अवधि	प्रशिक्षण – सिकाई सामाग्री	कैफियत
कियाकलाप १ सहभागीहरूको ध्यानाकर्षण सहभागीहरू सबैलाई उठ्न लगाउनुहोस् ।	५मिनेट		
 सवैलाई ताली वजाउन लगाउनुहोस् र ध्यानाकर्षण गर्नुहोस् । 			
क्रियाकलाप २ सत्रको नाम, उद्देश्य र विषयवस्तु	५मिनेट	स्लाइड	पावर प्वाइन्ट स्लाइड
 सत्रको नाम, उद्देश्य, विषयवस्तु र समय अविध वताउनुहोस् । 		प्रस्तुति	

प्रशिक्षण – सिकाई क्रियाकलाप	अवधि	प्रशिक्षण – सिकाई सामाग्री	कैफियत
 क्रियाकलाप ३ विषयवस्तु सम्बन्धी सहभागीहरुको बुझाई सहभागीहरुलाई तपाईहरुले कार्य योजना तयार गर्नुभएको छ कि छैन भनी सोध्नुहोस् । कार्य योजनामा के के राख्रुपर्छ भनी सोध्नुहोस् । सहभागीहरुबाट आएका कुराहरुलाई मिलान गर्दें विषयवस्तु अगाडि बढाउनुहोस् । 	५मिनेट	प्रश्न उत्तर	
 क्रियाकलाप ४ कार्ययोजना तयारी सहभागीबाट आएको वुँदालाई समेट्दै अव हामी कार्य योजना वनाउंछौ भनी कार्य योजनाको फाराम प्रस्तुत गर्नुहोस् प्रत्येक सहभागीले आ आफ्नो कार्ययोजना तयार गर्न लगाउने । कार्य योजना वनाउंदा किम्तमा ६ मिहनाको लागि गर्न सिकने योजना वनाउनुहोस भनी भन्नुहोस् । यस कार्य योजनाको अनुगमन हुने छ भनी वताउनुहोस् । 	१५मिनेट	समूह छलफल	न्यूज प्रिन्ट, मार्कर, मास्किङ टेप, कार्ययोजना फाराम (अभ्यास पत्र)
 क्रियाकलाप ५ कार्ययोजना प्रस्तुतिकरण कार्ययोजना प्रस्तुत गर्न लगाउनुहोस् । प्रस्तुतिकरणमा केही थपघट गर्नु पर्ने भए गर्न लगाउनुहोस् । यो योजना लेख्न मात्र नभै कार्यान्वयन गर्नुपर्छ भनी वताउनुहोस् । 	१४मिनेट	लघु प्रवचन	
कियाकला ६ सत्र संक्षेपीकरण	५मिनेट	लघु प्रवचन	
 क्रियाकलाप ७ सत्र मूल्यांकन यस सत्रमा राखिएका निर्दिष्ट उद्देश्यहरु हासिल भए कि भएनन् भनेर थाहा पाउनको लागि सहभागीहरुलाई निम्न प्रश्नहरु गर्नुहोस् । कार्ययोजना भनेको के हो कार्ययोजनामा के के विषयहरु हुन्छन् अहिले तयार गरिएको कार्ययोजनामा के के िक्रयाकलापहरु राखियो 	५ मिनेट	लघु प्रवचन	

प्रशिक्षण – सिकाई क्रियाकलाप	अवधि	प्रशिक्षण – सिकाई सामाग्री	कैफियत
 क्रियाकलाप ८ प्रशिक्षणको पश्चात जानकारी र मूल्याङ्कन सहभागीहरुलाई प्रशिक्षण पश्चात्को फाराम वितरण गरी भर्न अनुरोध गर्नुहोस् । सहभागीहरुलाई प्रशिक्षणको मूल्याङ्कनको लागि तयार गरिएको प्रशिक्षण मुल्याङ्कन फाराम वितरण गरी भर्न लगाउनुहोस् । सहभागीहरुलाई आवश्यकता परेमा फारामहरु भर्न सहजीकरण गर्नुहोस् । प्रक्षिणको संक्षेपीकरण र अग्रसम्बन्ध प्रशिक्षकले प्रशिक्षण अवधिभर छलफल भएका विषयवस्तुहरुलाई संक्षिप्त रुपमा स्मरण गराउनुहोस् । सहभागीहरुबाट आएको अपेक्षाहरुको पुनरावलोकन गर्दै प्रशिक्षणमा समेटिएका र नसमेटिएका विषयवस्तुहरूको जानकारी गराउनुहोस् । सहभागीहरुलाई संक्रिय सहभागिताको लागि धन्यवाद दिदै प्राविधिक सत्रहरु समाप्त भएको भन्दै अव यस पछि समापन कार्यक्रम हुनेछ भनी सत्र अन्त्य 	१४मिनेट		फारामहरू
गर्नुहोस्। कियाकलाप ९ समापन कार्यक्रम अतिथिहरुलाई आसन ग्रहण गराई प्रशिक्षणको प्रभावकारीताको बारेमा बढीमा दुई जना (एक जना मिहला, एक जना पुरुष) सहभागीहरुलाई आफ्नो विचार राख्न लगाउनुहोस् । अतिथिहरुबाट प्रशिक्षणको समापन मन्तव्य व्यक्त गर्दै प्रशिक्षण कार्यक्रम समापन भएको घोषणा गर्न लगाउनुहोस् ।	१४मिनेट		

प्रस्तुति सामग्री (पावरप्वाइन्ट स्लाइड)







निर्दिष्ट उद्देश्यहरु

यस प्रशिक्षणको अन्तमा सहभागीहरुले

- अर्वन डिजाइन र यसको क्षेत्रको बारेमा सहभागीहरूलाई सक्षम गराउन;
- सहभागीहरूलाई अर्वन डिजाइनरहरूको भूमिका बुझाउन
- स्मार्ट र जिवन्त शहरको विभिन्न सुविधाहरू सिक्ने र काठमाडौं
 उपत्यकाका ऐतिहासिक शहरहरू स्मार्ट रहने योग्य शहरका
 लागि योग्य छन् वा छैन भनेर जाँच गर्ने।

LDTA>>>
>>> Learning-Researching-Networking

MoFAGA

MoFAGA

निर्दिष्ट उद्देश्यहरु

यस प्रशिक्षणको अन्तमा सहभागीहरुले

- विकास नियन्त्रणको समग्र अवधारणाको बारेमा सिक्न र प्रचलित योजनाको मान्यता र मापदण्ड बुझ्नका साथै नेपालमा Bye laws बनाउने र उनीहरूको सीमितता बुझ्ने।
- स्थानीय तह स्तरमा शहरी विकासमा नेपालको सन्दर्भमा
 अन्तर्राष्ट्रिय उत्तम अभ्यासबाट सिकेका पाठहरूको उपयोगिता
 जाँच गर्ने।

LDTA>>>
>>> Learning-Researching-Networking

MOEAGA

अपेक्षा संकलन

प्रशिक्षणका विषयवस्तु

- Introduction of urban design and its scope
- Livable city/smart city design and its major components (pedestrian friendly neighborhood, mixed use, etc.)
- Development control, planning norms & standards and building bylaws
- Successful urban design projects international case studies
- Urban design approach in land pooling
- Municipal sustainable development goals, disaster risk reduction and management and climate change

LDTA>>>
>>> Learning-Researching-Networking

MoFAGA

>>> Learning-Researching-Networking

प्रशिक्षणका विषयवस्तु

- Post-earthquake housing reconstruction in the urban historic core and rural areas
- Urban design guidelines and incentive mechanism
- Urban design techniques in public infrastructure design and implementation
- Debt financing for municipal infrastructure development
- Municipal planning process and urban design approach for selection of projects

LDTA>>>
>>> Learning-Researching-Networking

MoFAGA

प्रशिक्षणका विषयवस्तु

- Sharing of review of municipal projects & discussion
- Discussion on possible sites, issues and detailing of the project for group exercise
- Site visit & discussion
- Group exercise & discussion
- Group presentation & discussion

LDTA>>>
>>> Learning-Researching-Networking

MoFAG


प्रशिक्षण विधि


- मिष्तिस्क मन्थन, समुह अभ्यास, लघुप्रवचन, प्रश्नोत्तर आदि । हरेक दिनको अन्तमा दिनभर छलफल भएका विषयवस्तुको संक्षेपीकरण गर्ने ।
- दोस्रो दिन पहिलो दिन संचालन भएका गतिविधिको पुनरावलोकनबाट सत्र शुरुवात गर्ने ।
- व्यवहारिक अभ्यासको लागि आवश्यक फाराम अभ्यास सिटहरु तयार गर्ने ।

LDTA>>>
>>> Learning-Researching-Networking

MoFAGA

	समय ता	लिका
०६२० – ०६७०	१ घण्टा	चिया र नास्ता
0090-0620	३० मि.	अधिल्लो दिनको पुनरावलोकन
0900 - 9030	१घ३० मि	पहिलो सत्र
१०३० – १०४५	१५ मि.	चिया विश्राम
१०४५ – १२१५	१घ३० मि	दोश्रो सत्र
१२१५ – १३१५	१ घण्टा	दिवा भोजन विश्राम
१३१५ – १४४५	१घ३० मि	तेश्रो सत्र
१४४५ –१५००	१५ मि.	चिया विश्राम
१५०० – १६३०	१घ३०मि.	चौथो सत्र
LDTA>>> >>> Learning-Researching-Networki	ng	MoFAGA







Specific objectives

At the end of this session, participants will


- [a] understand the emergency of urban design profession acting as a bridge between architecture and urban planning;
- [b] comprehend the scope of urban design;
- [c] learn various elements of urban design; and
- [d] realize the future prospects of urban design in Nepal

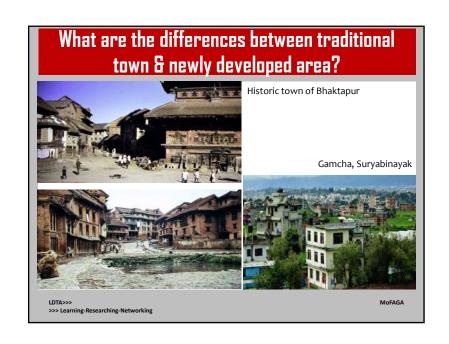
LDTA>>>
>>> Learning-Researching-Networking


MoFAGA


How do you evaluate the planned areas? | International Content of the Property of the Propert

How do you evaluate the planned areas? Sinamangal town planning Gongabu town planning MoFAGA MoFAGA

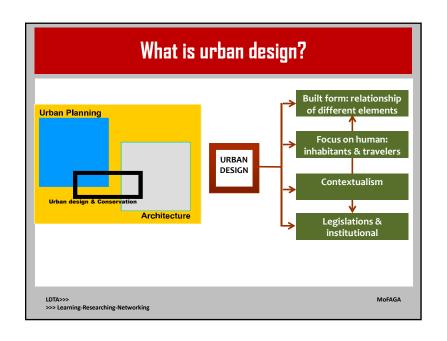








Differer	ices in three set	tlements
Historic town	Planned area	Haphazard growth area
Holistic planning & design & innovative built form: Buildings, streets and public squares are integrated in design:	Limited to plotting with vehicular access to each plot only. Relationship lacking among different elements	Haphazard built form without any well-defined relationship among different elements
Focus on people: Socialization space, public/ community infrastructure	Focus on parceling of plots rather than people or community	Focus on individual plot or house rather than community
Norms and institutions: Social/community bonding through celebration of festivals, rituals and cultural belief with guthi system	Building bylaws but weak enforcement	Building bylaws but weak enforcement
Contextualism: Locally available building materials and construction technology	Absence of contextualism	Absence of contextualism
LDTA>>> >>> Learning-Researching-Networking	24	MoFAGA







Failure of modern architecture and urban planning Dead city – streets mainly for vehicular traffic and buildings with blanks walls; Wastage of energy and resources – living, working and shopping places are far away and not possible without cars; Public space as waste or no man's lands - Spaces between buildings and other open

- spaces created for community are not functional and people do not use them;

 Social crime increases the built form and streetscape encourages such activities;
- Anti-urbanism and anti-humanism city or built form;
- Architectural zoo many distinct buildings but without coherent, visual and functional relations.

LDTA>>>
>>> Learning-Researching-Networking

MoFAGA

Multiple definition of urban design

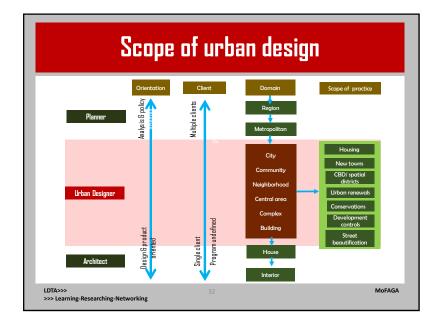
- Designing cities without designing buildings [Jonathan Barnett, 1982]
- Second order design [R. Varkki George, 1997]
- Involves enabling but not authoring the built environment 'Robert Shilbley, 1982]
- To create built environment by policies, programs and guidelines rather than by blue prints that specify shape and location in details [Kevin Lynch, 1982]
- Process of designing and shaping forms, shape an character to groups of buildings, to whole neighborhoods and the cities, towns and villages
- Focus on 'human component linking physical development with socio-cultural and economic activities;
- Comprehensive entity comprising urban plans, development control and implementation mechanism;
- Research and analytical based.

LDTA>>>
>>> Learning-Researching-Networking

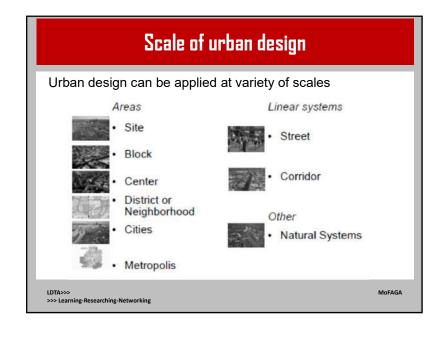
MoFAGA


Urban design: 2nd order design | Victor Des



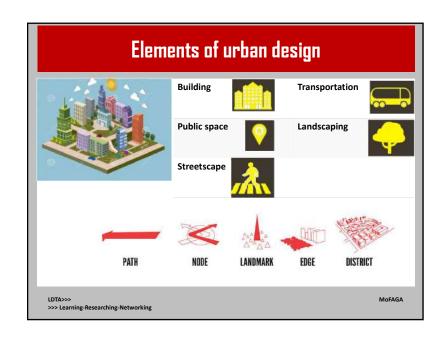


	<u> pi</u> i	anning	
Aspect	Architecture	Urban design	Urban planning
Focus	Individual building/ structure	Public space and community facilities	Land use and transportation
Domain	Private	Public	Public
Client	Single	Single/Multiple	Multiple
Scale	Local site/building specific	Local or urban/city level	Urban/regional leve
Volume	3D	3D	2D
Development control	Building code/ act bylaws, etc.	Urban design guidelines	Planning laws, zonings, etc.
Implementation	Private sector	Public/private partnership	Public sector






















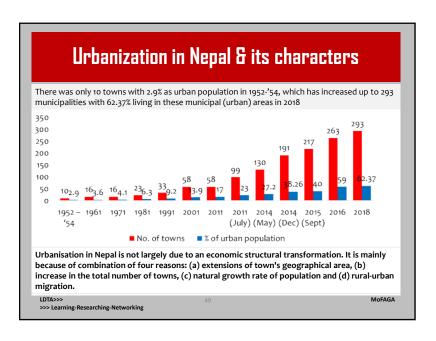






At the end of this session, participants will: [a] understand the diverse nature of municipalities (and provinces) of Nepal; [b] learn about various principles of urbanism, livable cities and smart cities including their components and relates them to the historic towns of Kathmandu valley; [c] possibility of converting existing cities, towns or settlements into livable and smart

What are you opini	ons on these issues?
What is the impact on urban developmen provinces in Nepal?	t due to diverse nature of municipalities and
Are historic settlements of Kathmandu va	lley livable and smart cities?
Is it possible to improve the existing settle	ements up to smart cities?
LDTA>>> >>> Learning-Researching-Networking	8 MoFAGA

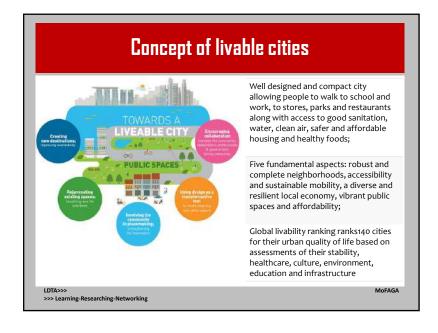


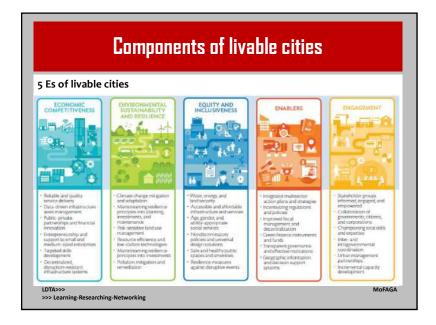
Province	Largest	Smallest	Largest	Smallest	Largest	Smallest
	Population		Area (sq. km)		Pop density (p/sq.l	km)
Province 1	Biratnagar	Madi	Triyuga	Damak	Biratnagar	Solo Dudhkunda
	214663	14470	547-43	70.86	2787.83	38.62
Province	Birjung	Saptakoshi	Bardibas	Gaur	Birjung	Nijgadh
2	240922	21131	315.57	21.53	1824.2	122.08
Province	Kathmandu	Jiri	Kamalamai	Bhaktapur	Kathmandu	Jiri
3	975453	15515	482.57	6.89	19726.05	73-43
Province	Pokhara	Rainas	Pokhara	Rainas	Pokhara	Dhorpatan
4-Gandak	426759	18527	464.28	71.97	919.18	117.63
Province	Ghorai	Swargadwari	Sitganga	Siddharthanagar	Siddharthanagar	Sitganga
5	156164	30940	610.43	36.03	1761.94	71.05
Province 6-Karnali	Birendranagar	Thuli Bheri	Aathabiskot	Raskot	Birendranagar	Thuli Bheri
o-Narfiall	100458	8370	560.34	59-73	409.93	19.86
Province	Dhangadi	Badimalika	Bungal	Mahakali	Tikapur	Badimalika
7	147741	16818	447-59	56.84	650.58	60.93

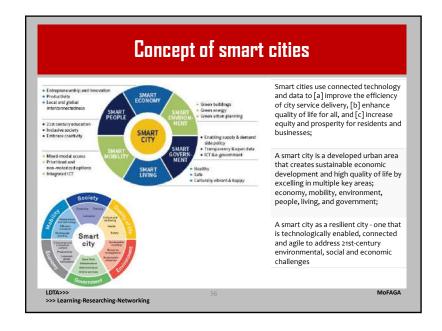
Particulars	Province	Province	Province	Province	Province	Province	Province
i ai ticulai s	1	2	3	4-Gandaki	5	6:Karnali	7
No. of municipality	49	77	45	26	37	25	34
Total municipal area (sq. km)	8448.65	6753.78	5488.38	3808.55	6863.6	6014.74	6615.24
Avg. municipal area	172.42	87.71	121.96	146.48	185.50	240.59	194.56
Radius (km)	7.41	5.28	6.23	6.83	7.68	8.75	7.87
				S. S		70	1-7

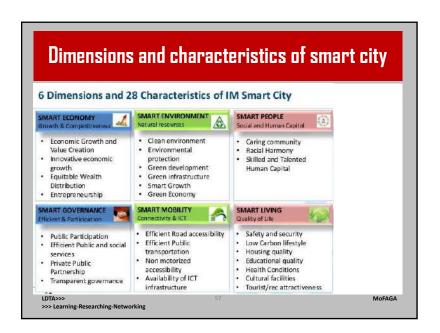
Particulars	Provinces							Total
	1	2	3	4 (Gandaki)	5	6 (Karnali)	7	
Total population	4,534,943	5,404,145	5,529,452	2,735,661	4,114,184	1,623,602	2,552,517	26,494,504
Area (s. km)	25,905	9,661	20,300	22,585	17,318	71,873	19,539	147,181
Total budget (billion)	35.936	29.3885	35.616	24.023	28.09	27.283	25.066	1315.16
Capital (billion)	18.878	14.961	21.773	15.908	16.624	21.254	11.715	314
Per capita budget (NRs in million)	0.792424513	0.54381405 4	0.644114462	0.8781424	0.6827599	1.6803995	0.9820111	4.9638974 ⁻ 8
Per capita capital expenditure (NRs in million)	0.416278661	0.27684305 3	0.393764156	0.5815048	0.4040655	1.3090647	0.4589587	1.185151456
Per sq. km investment (NRs in million)	138.7222544	304.1972881	175.4482759	106.36706	162.20118	37.960013	128.28702	893.56642
Per sq.km capital expenditure investment (NRs in million)	72.8739625 6	154.8597454	107.2561576	70.43613	95.992609	29.571605	59.957009	213.342754 8




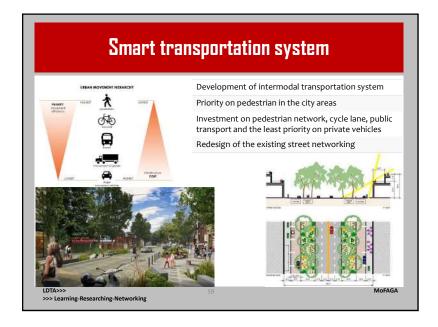




















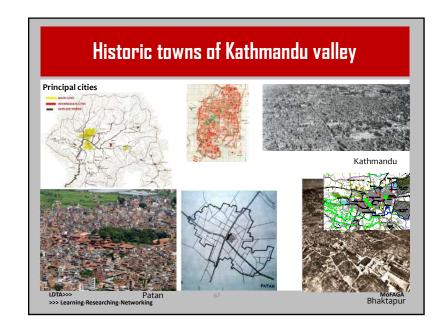





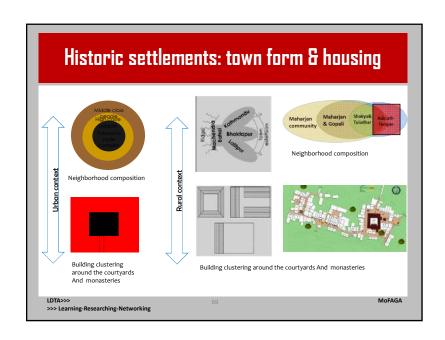




































ddhanya-waa

aitäh

Muchas gracias

>>> Learning-Researching-Networking





köszönöm MoFAGA

Specific objectives

At the end of this session, participants will:

- [a] understand the overall concept of development control in regulating urban growth of cities:
- [b] learn about planning norms and standards practiced in Nepal; and
- [c] comprehend the prevailing building bye-laws and its various clauses including emerging issues in building construction and planning regulations

LDTA>>>
>>> Learning-Researching-Networking

MoFAGA

Development control: concept

Control of use and form of development as per planned scheme for

-development of land and building (erection or alternation of buildings and engineering works) on, above or under ground and

-any material change in the use of existing buildings or land, which may or may not involve construction operation

The mechanics through while entire process of urban development is regulated to achieve the objective of promoting overall benefit of the society and creating a distinct image of the city.

Forms an integral part of the planning practice

Me chanism place for maintaining standards through the concept of zoning, covenants and other forms of regulating agreement to guide developers and beneficiaries

Growth and development, character, fabric and personality of a city, formulation of the development control should satisfy the basic requirements of the [a] health, [b] safety, [c] convenience, [d] economy and [f] amenity

LDTA>>>
>>> Learning-Researching-Networking

MoFAGA

What are you opinions on these issues?

What type of planning regulations and building bylaws exist in Nepal?

Do you think municipalities in Nepal have facilities, amenities and infrastructure provision as per planning standards and guidelines?

Why people generally do not follow building byelaws especially in Kathmandu valley and other major cities?

Is there other way to regulate building construction and urban growth better way rather than building byelaws alone?

LDTA>>>

>>> Learning-Researching-Networking

Development control

ent plans

A report explaining the objectives and how future developments were to be achieved in relation to the maps delineating zones for various land uses and building densities within the city

A set of planning and building regulations

Development control takes into account the social, political and economic context of its area of operation,

Purpose of development control is to guide the development of a city in a planned and orderly manner.

Components of development regulations

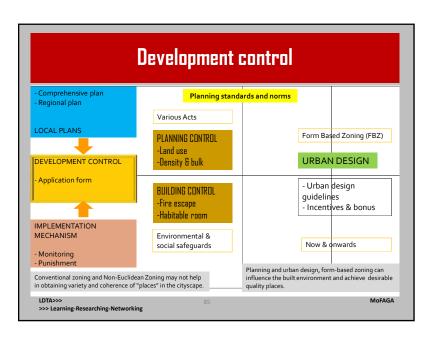
velopment egulations Master plans, zonal plans, detailed development plans

Land use, usage of buildings, ground coverage, FAR, set backs, open spaces, height, nos. of storey, parking requirements, etc. for various developments on land and for various categories of buildings

Town Planning Legislation and the municipal Building Bylaws are the main instruments based on which schemes can be notified and development control regulations can be enforced.

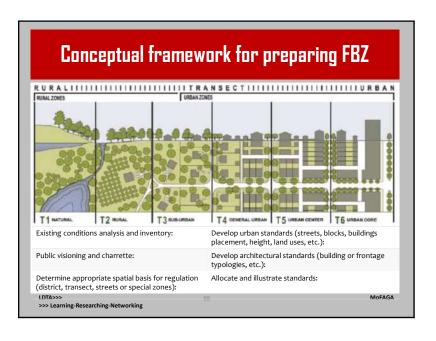
LDTA>>>
>>> Learning-Researching-Networking

84



		Components of zoning ordinances
oning	consumpt	rsed uses with few distinct centers, spatial separation of key daily activities, excessive land ion, streets designed for cars rather than people, inconvenient, cost-effective transit, limited nousing supply, and fear of density.
Euclidean Zoning		nature of Euclidean zoning emphasis regulation by use, within limited use or single use trict and disconnects between land use and urban form and design with one size fits all .
Euc	# Have economic	proven to be limited in their ability to regulate physical design in the context of socio- changes
	Use	Residential, commercial, industrial and agricultural
	Intensity	-Amount of use of land in terms of building areas; -FAR; -Height restriction, placement of building, and parking requirement
nn.	Dulle	
guii	Bulk	- Actual size and volume of the buildings;
guino2	Bulk Set back	
guino7		- Actual size and volume of the buildings; -regulate the relationship between buildings and their location with respect to the size and height of the building, location of exterior walls at all levels in relation to lot lines, streets,

Components of zoning ordinances Section Description Examples Zoning maps Show zoning district boundaries on Separate map book or pocket map Definitions Describe terms used in the zoning Dwelling unit, structure, lot, yard ordinance Describe operational rules and Title, purpose, authority, applicability of zoning General provisions provisions applicable to the zoning ordinance, establishment of zoning districts, rules ordinance of interpretation Zoning district All zoning district and overlay district Permitted and conditionally permitted uses in agricultural, residential, commercial, industrial, regulations regulations. It also includes development standards and floodplain overlay districts; parking Specific development standards Signs, non-confirming uses and structures, home Special development applicable to all uses and districts occupations, recycling facilities, bed and breakfast standards Site plan review, architectural review, zoning Administration Procedural requirements for all and enforcement administrative and legislative ordinance amendments and rezoning, filings of appeals, enforcement and revocation of permits reviews, appeals, enforcement, and penalties and penalties LDTA>>> MoFAGA >>> Learning-Researching-Networking

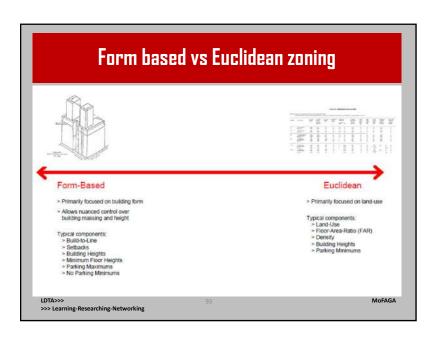


Non-Euclidean zoning techniques		
Zoning type	Advantages	Disadvantages
Inclusionary zoning	-Provides certain percentage of affordable housing for low and moderate income groups	-Sometimes the housing cost is shifted from developer to buyers
TDR	-Helps in preserving open space, historical areas, wetlands, and other environmentally sensitive areas; while creating higher density development in urban areas	-Finding the areas with permitted higher density might be difficult; -TDR might not be enable in all cities or states
Cluster zoning	-Preserves open space by concentrating development with high density in certain part of the site; -Reduces cost of development and infrastructure	- Might create leapfrog development
Performance zoning	-Monitors the impact of development on environment and sets performance standards to avoid the negative impacts; -More flexible than Euclidean zoning in following development standards	-The calculations of performance estimates could be confusing and difficult to comprehend

	Regulating plan	 -defined areas based on the community's vision and the kind of physical character is desired;
Form Based Zoning		- somewhat similar to a zoning map, the exceptions are that it is more detailed for proposed streets and blocks and avoids any labeling of use; - usually the zoning maps have too many confusing zoning (land use) classifications and their related code document is overly descriptive; whereas, regulating plans have between 3 to 10 building types with their specific location and detailed building form standards based on their location.
	Building form standards	Regulations that control the configuration, features, and functions of buildings defining and shaping the public realm. Usually, this standard provides a set of annotated building cross-sections and plan diagrams.
	Public space/street standards	Street types with typical junction details, on-street parking, width of traffic lanes, street furniture, sidewalks, paths, curb height, etc.
	Administration	Well defined application and project review process
	Definition	A glossary is an integral part of FBZ.

Form based zoning: emerging concept Regulates the FORM of the built environment Creates a predictable through city/county regulations Design is more important than use is a legal document that regulates land development, setting careful and clear controls on building form, with broad parameters on building use, to shape clear public space (good streets, neighborhoods, and parks) with a healthy mix of uses simple and clear graphic prescriptions and parameters for: height, sitting, and building elements to address the basic necessities for forming good public space New urbanist planners and architects used FBZ to create a more compact, pedestrian oriented and mixed-use style of development with a range of housing options. Preparation of FBZ could be based on the ten principles of New Urbanism: 4. Mixed Housing 7. Increased Density 1. Walkability 2. Connectivity 5. Quality Architecture and Urban 8. Smart Transportation 3. Mixed-use and Diversity Design 9. Sustainability 6.Traditional Neighborhood 10. Quality of Life Structure MoFAGA >>> Learning-Researching-Networking

Comparison between Euclidean & non-Euclidean zoning		
Zoning type	Euclidean zoning/traditional zoning	Non-Euclidean zoning
Definition and purpose	-Division of a municipality into districts, classified by height & use limitations, & other regulations for bulk, density & minimum acreage of a parcel; - Primary purpose is to separate incompatible uses and to promote health, safety, and general welfare	- Regulatory patterns varying traditional pattern of parcel- by parcel, district- by district zoning; - Includes everything else other than Euclidean zoning. Various types of non-Euclidean zoning are pre-set in the applicable zoning ordinance; - Primary purpose is to overcome the rigidity of Euclidean zoning and to provide flexibility
Туре	-Agriculture -Residential (single family, multi-family, mobile home, etc) -Commercial -industrial	-Bonus/incentive zoning -Overlay zones; -cluster zonings; -planned unit development (PUD) -Transfer of Development Rights (TDR) -Performance zoning -Form based codes
Review process & getting approval	If the proposal meets all the zoning standards, it is not time consuming	Could be time consuming depending on getting approval for variance and special exception
Feature of zoning	Focuses mainly on land use, setbacks, density and building height	Different for different zoning types-includes land use, standards for streetscape, parking, actual building footprint with setback, building height, density, architecture, and environment
Built environment	Limited in regulating physical design based on the socio-economic requirements	Depending on the detailing of the zoning codes, predictable built environment can be achieved



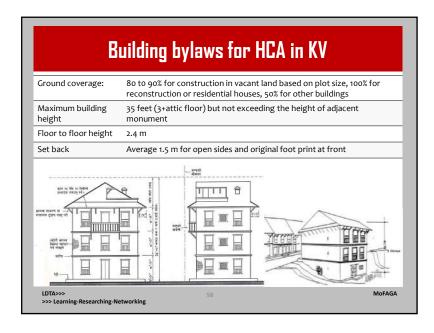
	Olenni	ina nani	me and at	and and s	s: market centre
	PIHIII		MS anu su	anuarus	s: market centre .
_			HIDEOLOGIC CONTRACTOR OF THE C		
No	Types of infrastructure	Nome	Standards	Source	fl.
	Propries Infractructure Possit	Collector street and Local Street	Attw Serous Prorpets Cycl	Now that had bested that	
		201100 10111 00 10111 10111	Treat		
		3	Contentor 14 1 2 1.5	2	
	West Supply	Decipios	Control to 1 and 1 and 1 and 1 and 1	Witness Widow Waller Supply And	
				Sertator (war help, 200.	
			acceptability within 100 meters its minutes	Parison settlement Planning and People, South Alling, 2002	
_		On the pacificial with saying race	1601E	Construction will be 1912 Section.	
	Santation/Saverage	Processarial		100	
		Principles of public laterage (PL)	Equationatries/ bath house for 2 manuscramer	Name Address of Factors and	
	Management	Coneitius Cester with bis his: Front (Go Go) Digester, Go) St	Communal Collection May distance to disposal point < 300m from the		
		oraga Tami)	market parter	- Duction Text Sec	
		Compact Plant at household wile:			
	Searchy	Electricity Supply System Brough	party exercisty coverage	Construence within Print Section,	
	10006507/1	netione god Attenuative energy (panels, settery	23 West Sone How a Septem	1813	
	- 1	capacity 154H)			
	Tele-communication	Community Telephone Szorti (CTS)	L CTS per merhal capter (Standard booth)	Crisin with with Hill Section, 1953	
	Socie infrastructure	I IV-IV		The second second	É
	Soutetiene yestudien	Prinary/basic level	1.per 2000 propulation at a simance of 6.4 - 0.8	Preparation of Linear Planning Manual 2007	
-	regit mattation	Day reads Part	to (5.2 ha per she) Liper 1000 population (5.06 ha per she)	February Street, 2001	
	Open Space	E.3 % of the total area		Hanes Selfamont Physing and	
	Paris	Insignace took Path (serving surrounding settle ments)	Law 200 population (2.4 fa per obs)	Dream South Wires 2000	
ii.	Community Cester	Community hallding incouning	1 community center per market center (il.2 lie)	Contration with Philippolos, 2007	ĺ
	decurity	Satery Palice Paid	0.1 ha per manust carner	Martin Plan of Tallity (City 2001)	
	Sconneck lettermerbee	FROM FIRM	4.4 ma per matrict samer	Committee banking one	
1	Hatpapper	Twicz z week (open arres) Urganistiel meet merket with cots storage facility	II I he per oht	Marke Navy Dulis, Eath Seekgroom Advanty (ASA), 2001	
1	Farring Space	Public fishing Space (Two Tores)	Lawring in for one market server (5.2 ha)	Ferrola Please Laboura, 2002	
	CONTRACTOR OF THE PARTY OF THE	Four lithester)	The state of the s	1110-2010/2010/19-20	
	_	manual control of the		-	
	DTA>>>		95		MoFAGA

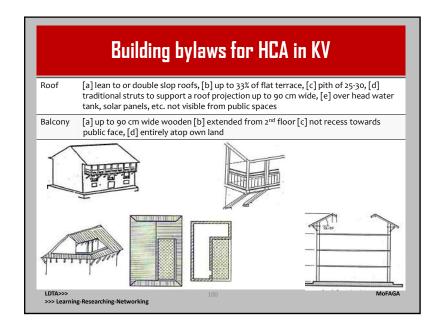
	Hierarchy of urban area
Metro city	It corresponds to the current metropolitan city i.e Kathmandu. This is the highest level in the urban area hierarchy. The population for this level of urban areas will be above 300,000. This can include either a single city with population more than 300,000 or neighboring settlements/cities within a certain distance of each other having a combined population of more than 300,000 and who share the common resources and services.
Sub Metro City:	It corresponds to the current sub metropolitan cities like Pokhara, Biratnagar, Lalitpur etc. The population for this level of urban areas will be above 100,000 and equal to or less than 300,000
City	It corresponds to the current municipalities like Bharatpur, Dhangadi, Bhaktapur etc. The population for this level of urban areas will be above 40,000 and equal to or less than 100,000.
Sub City	It corresponds to the current small towns and the population for this level will be above 10,000 and equal to or less than 40,000.
Market Center	It is at the lowest level in the urban hierarchy and corresponds to the current market centers. Areas having at least 50 shops or outlets within 100 m from the center will be categorized as market centers.
LDTA>>>	94 MoFAGA Researching-Networking

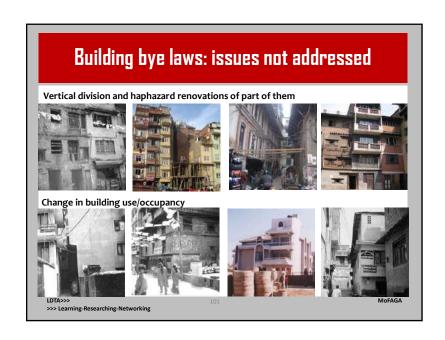
1	Building bylaws	Rationale	Purpose
2	Building byelaws 2034 BS	Master plan 2069 BS	As a part of implementation of Physical Development Master Plan of Kathmandu Valley 1969
3	Building byelaws 2050 BS	Rapid expansion and haphazard building construction in Kathmandu valley	To regulate haphazard and uncontrolled building construction
4	Building byelaws 2064 BS	To complement Kathmandu Valley Development Plan 2020	To regulate zoning requirements and to manage future urban growth of the city
	Building byelaws, 2072 BS	Gorkha earthquake of 2072 BS	To ensure safer building construction and city development


Modification of building byelaws		
S.N.	Building byelaws	Provisions introduced
1	Building byelaws 2034 BS	- Basically prescriptive clause of ground coverage and height restriction only with maximum ground coverage of 90% for minimum plot of 2 anna.
2	Building byelaws2050 BS	- Provision of FAR (floor area ration) introduced to regulate ground coverage and building height; - The concept of light plan is introduced to regulate the height of the building; - Earlier minimum plot size of 2 anna 1
3	Building bylaws 2064 BS	- New land use map based on latest map was introduced; - Modification on regulations basically associated with Narayan Hiti Palace area, setback from the river and introduction of Apartment housing; - Pashupati area was added and voids greater than 1.5 m X 1.5 m were made exempted from FAR calculation
4	Building byelaws, 2072 BS	- Minimum road of 6 w wide for construction of new houses. However, the technical committee can recommend and approve it within 4m in case of geographical constraints. For such newly constructed roads, minimum setback from the road edge must be 1.5 m; - Every road should be made 5 m for existing buildings constructed already along the road having less than 4 m wide; - Main road connected to land plots should be at least 8 m wide in plotting; - Maximum ground coverage allowed for residential building on plot 250 sq.m is 70%, which will be only 60% for plots greater than 250 sq. m. Average building setback for keeping windows is 1.5 me from previous provision of 1m only.

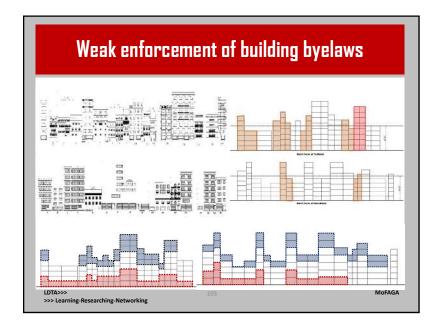
В	uilding bylaws for HCA in KV
Plinth level	30-45 cm in general but not exceeding 90 cm in line with adjacent houses
Apron	30-45cm high and up to 75cm wide in line with neighboring houses within own property line
Structure	Traditional, confined masonry or hidden RCC frame
Attic head room	1.2m min
Window opening	Windows shall be of odd numbers. Traditional windows are possible to install at attic but only one panel window shall be installed on the ground floor. For other odd number of windows, minimum width of 2' 6" in each bay shall be maintained. The ratio of width and height of longer windows and door shall be 1:15 to 1:2. In the case of lattice window, such windows shall not be bigger than 3feet x 3 feet.
LDTA>>> Learning-Researching-N	PRICE TO BE SEED OF THE SEED O









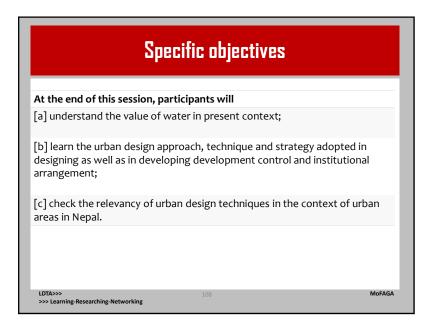


Planning regulations	Building byelaws
Lack of Master plan/development plan	What to achieve is not known
Planning and building norms are combined into a building byelaws	Inadequate control over change in building use
	No control over vertical division and haphazard renovation and reconstruction
Not clear what sort of urban form intend to achieve	No control over urban signage control
UD is missing	Hardly any guidelines on building material, construction technology and colouring
The concept of FBZ is far away	

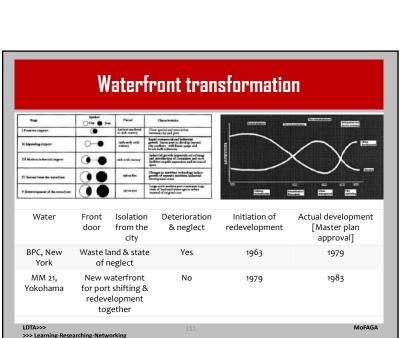
Development control prepared in Nepal is weak as it is not related with master plan and intended built form; Population requirement is different to become a municipality is different for terai, mountain and hilly regions but the planning standards and norms have same for all three regions; The concept of form based zoning and urban and architectural design guidelines are missing; The prevailing building byelaws have numerous weaknesses and general people have violated many clauses whereas the concerned municipalities have been found weak in enforcement and punishing the defaulters MoFAGA **Solventing-Researching-Networking**




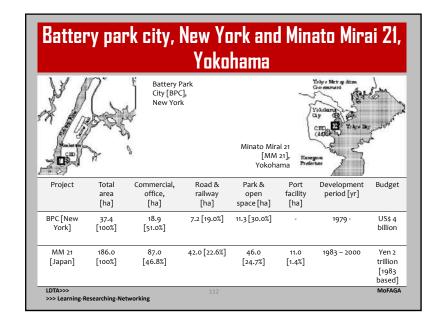












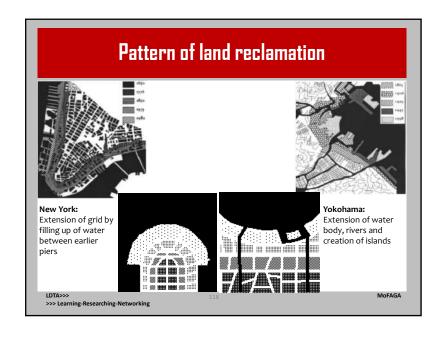


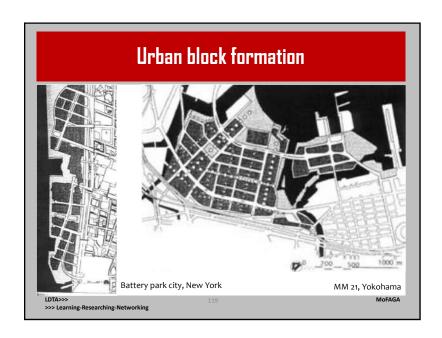







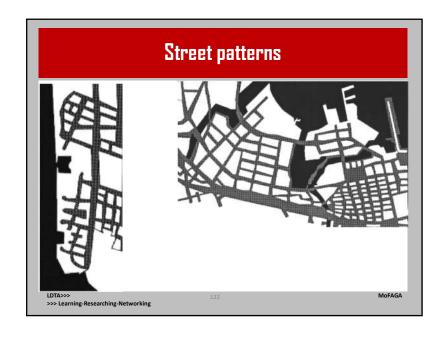










	areas	Ī
	ui Gua	
Elements	BPC [New York]	MM 21 [Yokohama]
Site area [ha]	37-4	186
No. of urban block	27	39
Buildings in urban block [Max. no. & Min. no.]	5 max. 1 min.	4 max. 1 min.
No. of urban block [proposed/existing] – per sq. unit area	7 [proposed] 9 [existing surrounding area]	15 [proposed plan] 56 [existing surrounding areas]
No. of building in a block [proposed/existing]	7/9	17/57
No. of block with direct water view	15	14
Street junctions	40	47
No. of existing continued	8	4
No. of non-continued street	2	3






























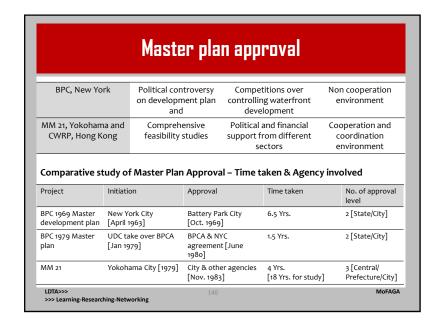


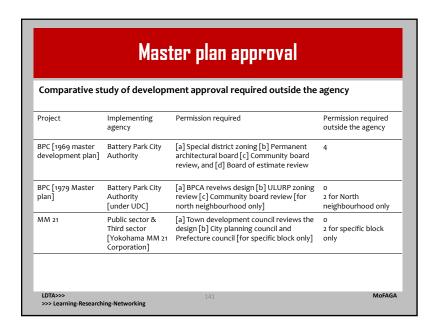













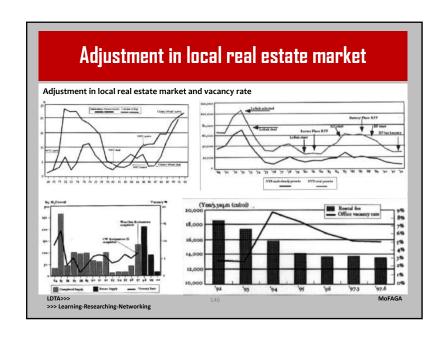












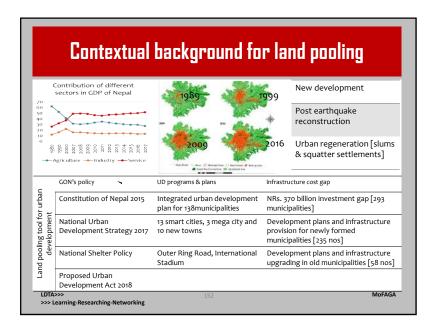
Water is a special land use and has multiple values including real estate value; New area development should be designed in an integrated way by linking land development, public spaces, street network and open space hierarchy and buildings altogether, which is not the case in land pooled areas in Nepal. The proposed built form should be based on design principles established based on the study; Development of diverse public spaces along the water's edge and providing direct well defined public access to link them; Desirable built environment is possible through formulation of urban design guidelines; Public agencies should work with private sector for the best results. MOFAGA MOFAGA

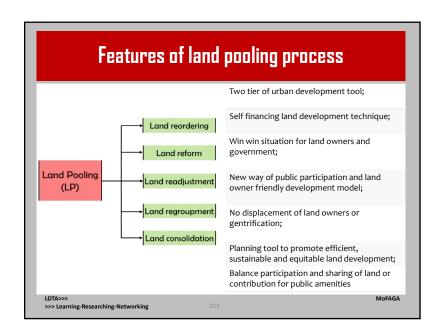


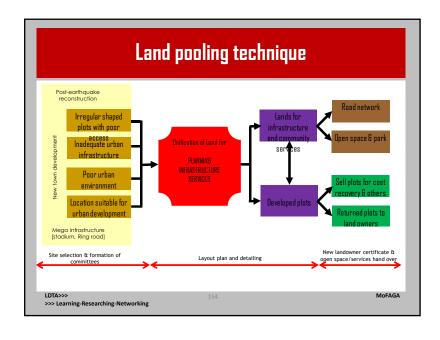


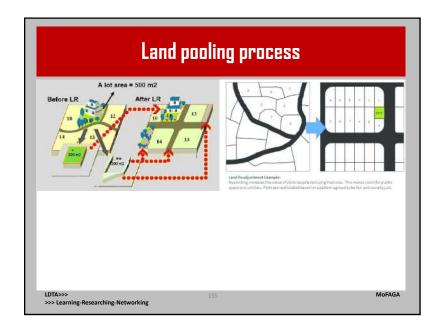
How do you evaluate land pooled areas? How land pooled areas different from other haphazardly growth neighborhoods? Is it convenient and comfortable to live in the land pooled area? Is land pooled area different from other parts of the city except in terms of vehicular access to each plot? LDTA>>> LDTA>>> LEDTA>>> LEDTA>> LEDTA>>> LEDTA>>> LEDTA>>> LEDTA>>> LEDTA>> LEDTA>> LEDTA>>> LEDTA>> LEDTA> LEDT

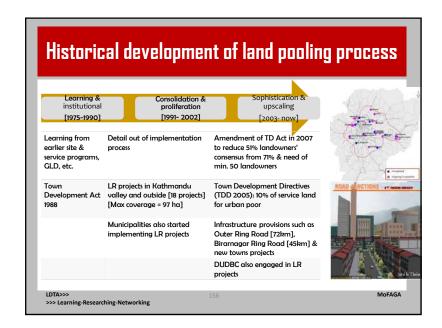
At the end of this session, participants will [a] understand the present trend of land pooling in different parts of Nepal; [b] identify strengths and weaknesses in the present practices of land pooling; [c] acknowledge the need of urban design approach in land pooling projects. **DTA>>> **DTA>>> **SEET** **MOFAGA** **MOFAGA**

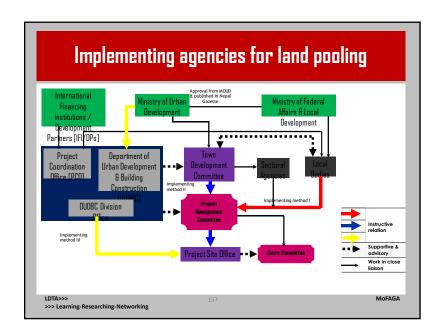


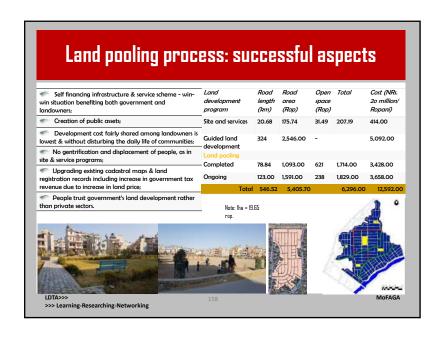


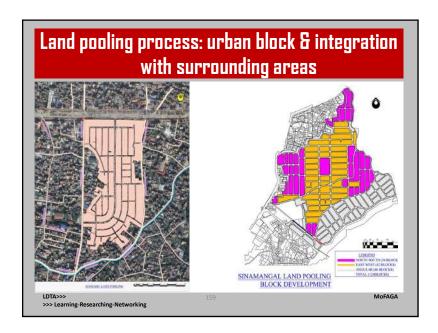


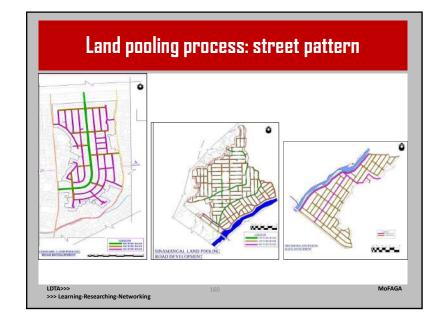


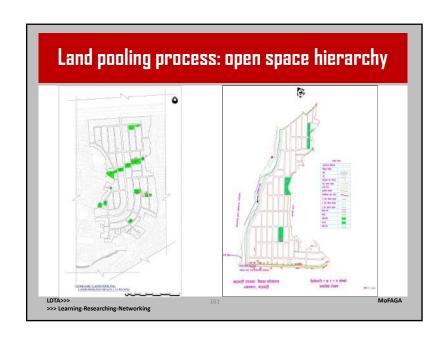


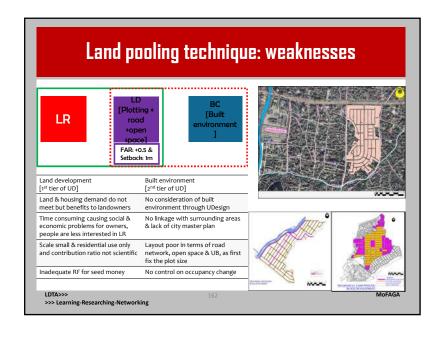


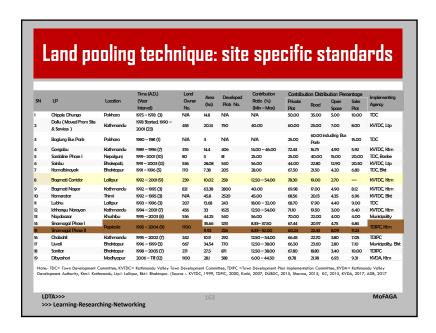


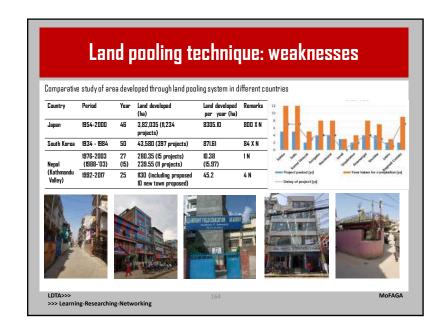















La	and pooling technique: impacts	
Demographic change	Agriculture to urban use: Nayabazar land pooling: 36% local & 64% migrants [54% from KV & 46% outside valley];	
Occupation change	Before LR, 95% on agriculture but after LR, they changed into Retails, workshops & other SMEs [low level education]/ sold piece of land and open new business, buy taxi and rent the space;	
Built environment	- No unifying elements over buildings built in different time period: different plinth height, material, colour and architectural style - Open spaces yet to be fully utilized; - Absence of temples, art and cultural facilities; - Conversion of open spaces into temple, paved and other activities by Users Committees	
Land value	Increases many times [3-10 times]	
LDTA>>> >>> Learning-Researching	Networking 167	

Land development: public vs private sector Particulars Kamerutar, Bungamati Madhyapur Bhaisepati, Nagar, service land, land, Madhyapur Karya Vinayak Thimi(A-Z pte (Vibor Bank) Itd) Project area 75.6 ha 24.97 ha 153.26 ha 3.30 ha (approx.) 2005-17 1993-105 2006-16 2010-15 2005-107 Land parcel 4,400 As per law Open space 4.57% 12.90% 2.2% As per law Road network 23.2 km road 22.89% Contribution 45% Land price before/ NRs.0.25-2/ NRs.0.6-0.8 / NRs. 2.4-3.6 / NRs 2.4-4.0 / NRs 3.2-4.8 / NRs 25.6after development NRs. 11.2 -64 NRs.28.8-35.2 NRs 12.8-14.4 NRs 25.6-27.2 (per rop. in million) 2.85-3.65 times 6-8 times Increased land price 32-45 times (approx.) Land cost outside 45-50% 50-60% cheaper 40-50% 40-50% cheaper 40-50% Undeveloped Govt. loan @12% Govt. loan @ land sell interest and land 12% interest Note: 1ha = 19.65 rop. LDTA>>> >>> Learning-Researching-Networking

La	nd pooling technique: recommendations
	F3
	Engage infrastructure providing agencies;
_	Encourage private sector participation;
olicy level	Provide adequate size of Revolving Fund ;
<u>icy</u>	■ Engage Central, Provincial and Local Governments in large scale LR projects;
Pol	Ensure equal sharing of Development Gain between all participating agencies including landowners;
g	 Use Urban Design approach for layout plan, land use and density;
Planning & design Ievel	 Prepare planning standard and guidelines for infrastructure provisions including urban design and architectural guidelines & link them to incentive mechanism wherever necessary;
Planni	Enhance capacity of implementing agencies and educate landowners;
a a	■ Increase the size and scale of LR project;
Scale	Diversify the use of LR techniques for variety of usages other than residential use only.
.DTA>>>	168 MoFAGA

Take home message LP model having implication beyond the project site can be successfully applied for achieving balanced, inclusive and disaster resilient community in new development, post-disaster reconstruction and urban regeneration; Integration of land development and built environment through Urban Design Approach is desirable; Master plan and development framework at Regional/city level is required to implement LP project at city/local scale. MofAGA ***NofAGA***




W>>>

www.ldta.org.np

>>> Learning-Researching-Networking







MoFAGA

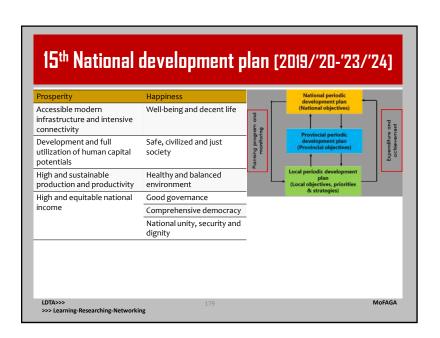
What are the interrelationship between sustainable development goals (SDGs), disaster risk reduction (DRR) and climate change adaptation (CCA)? National plans, programs and policies for SDGs, DRR and CCA have been prepared but how to localize them at province and municipal levels? How can municipality effectively play a role in implementing those plans, programs and policies? DDTA>>> LOTA>>> LOTA>> LOTA>



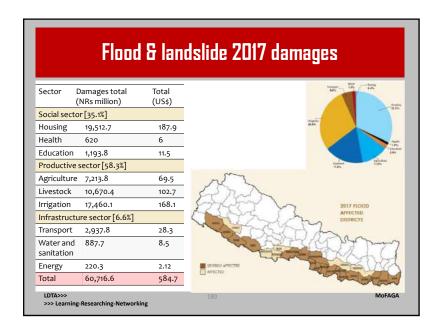





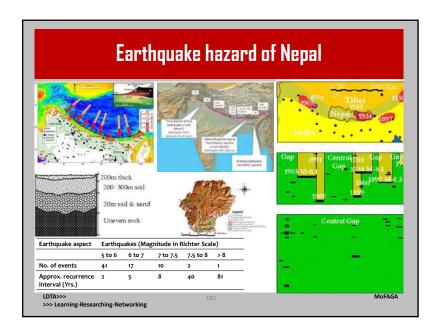


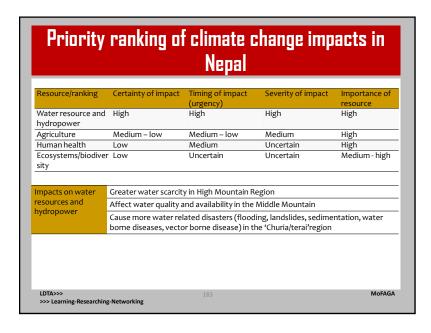


To keep global temperatures 'well below' 2.0°C (3.6F) above pre-industrial times and 'endeavor to limit' them even more, to 1.5°C; to limit the amount of greenhouse gases emitted by human activity to the same levels that trees, soil and oceans can absorb naturally, beginning at some point between 2050 and 2100; to review each country's contribution to cutting emissions every five years so they scale up to the challenge; and for rich countries to help poorer nations by providing 'climate finance' to adapt to climate change and switch to renewable energy MOFAGA ***Shearning-Researching-Networking**



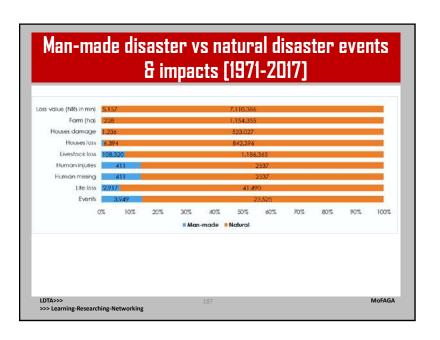


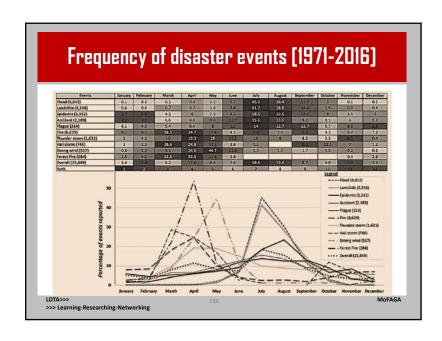




Disaster	Year (loss of		D	isaster by type	
ranking	human)	Human loss	Livestock loss	Farm lost (ha)	Property loss (in mln)
First	2015	Earthquake	Flood	Drought	Earthquake
	(9,276)	(9,719)	(543,214)	(465,901.7)	(706,0581.00)
Second	1993	Landslide	Earthquake	Flood (275,364.31)	Flood
	(1,889)	(6,024)	(516,353)		(15,747.62)
Third	1999 (1,450)	Flood	Landslide	Hailstorm	Hailstorm
		(5,026)	(11,073)	(133,481.9)	(2,732.85)
•			epidemic, the bi		; (b) Fire killed 21,893

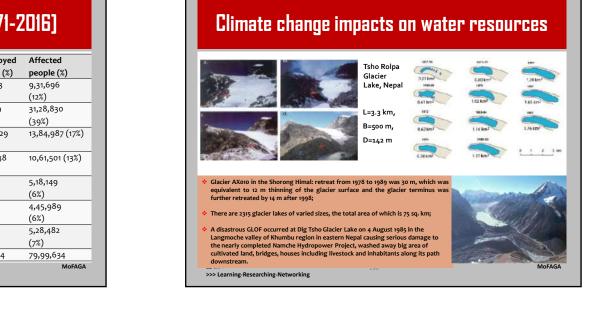
				[1071	20101	
		ecom	JMIC IU	ss (1971	-2010]	
Disaster	No. of			Human loss		Houses
type	incidents	Death	Missing	Injured	Affected family	damaged
Fire	12,694	1,755	- IVIISSII Ig	2,176	265,962	90,044
Lighting	2,143	1,780	129	3,235	7,758	1,000
Landslide	3,729	5,141	191	2,053	559,347	34,094
Wind storm	298	21	-	95	1,718	1,279
Flood	4,368	4,628	87	615	3,726,261	230,900
Epidemic	3,474	16,598	-	44,992	513,409	0
Avalanche	3	17	4	7	1	0
Snow storm	7	97	7	0	10	0
Hailstones	134	9	-	24	3,407	157
Earthquake	175	9,771	-	29,142	890,995	982,855
Cold waves	438	563	-	83	2,441	0
Others*	1,134	626	13	919	3,214	2,461
Total	28,597	41,006	431	83,341	5,974,523	1,342,790
Average	608	872	9	1,773	127,118	28,570
g NEOG N	40TIA 2019 (# 6		-	ze, animal attack and oth		




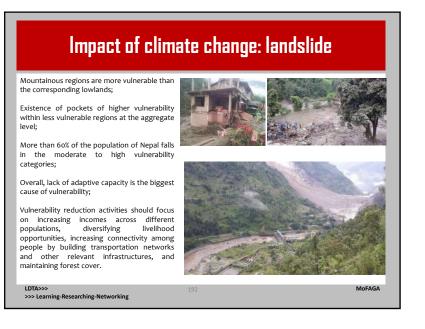


risk									
Hazard type	Geogrpahical prevalence	Season							
Flood	Terai (sheet flood), Middle Hills	Monsoon period (June – September)							
Landslide and landslide dam breaks	Hills, Mountains	Monsoon period (June – September)							
Glacier Lakes Outburst Floods (GLOF)	Origin at the tongue of glaciers in higher Mountains, flows reach down to Middle Hill regions	Monsoon period (June-September)							
Avalanche	Higher Himalayas	Winter season (November-February)							
Fire (forest)	Hills and Terai (forest belt at foot of southern-most Hills)	Dry season (March-June)							
Drought	All over the country	Monsoon period (June-September); Dry season (March-June)							
Windstorms	All over the country	Dry season (March-June)							
Hailstorm	Hills	Monsoon period (June-September)							
Lightening	All over the country	Monsoon period (June-September)							
Epidemics	Terai and Hills, also in lower parts of Mountain region	Monsoon period (June-September)							
Fire (settlements)	Mostly Terai, also mid-Hill region	Dry season (March-June)							
Source: adapted from Mo	oHA & DPNet-Nepal, 2015								

Disaster events by Province [1971-2016] Provinces Event Injured house (%) people (%) (%) 5,646 88,393 9,31,696 5,578 551 15,016 (21%) (13%) (19%) (18%) (10%) (12%) 31,28,830 4,373 5,363 288 9,296 90,139 (16%) (12%) (10%) (11%) (11%) (39%) 5,820 14,694 599 34,469 5,03,229 13,84,987 (17%) (22%) (33%) (21%) (41%) (59%) Gandaki 3,373 4,025 473 5,595 1,01,038 10,61,501 (13%) (13%) (9%) (17%) (7%) (12%) 5,964 5,18,149 3,044 4,518 456 37,110 (7%) (11%) (10%) (16%)(4%) (6%) 2,249 4,45,989 Karnali 2,097 4,901 270 5,072 (8%) (11%) (10%) (3%) (1%) (6%) 5,28,482 Sudur 2,312 4,789 205 10,795 (13%) 22,323 (9%) (11%) (7%) Pachhim (7%) (3%) 43,868 83,384 Total 26,665 2,842 847304 79,99,634 LDTA>>> >>> Learning-Researching-Networking







Climate change impact: agriculture, forest & gender

- Communities in Rasuwa, manang and Mustang districts have experienced shifts in vegetation patterns and reduction in production and supply of timber and non-timber forests products (NTFPs);
- Losses of forest species and medicinal plants have been confirmed in Banke and Bardia districts;
- Species such as tigers, rhinos and elephants are threatened by habitat modification and deforestation thereby impacting tourism;
- Creating favorable environment for pests, diseases and invasive species to emerge, spread and encroach the agricultural land, forestlands and other pasture land








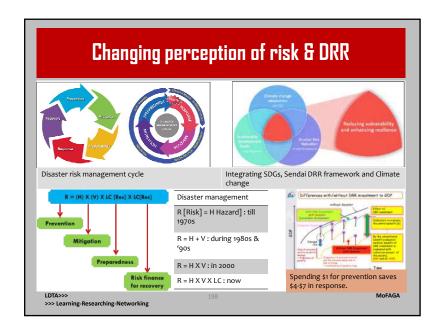
Regulatory framework for DRR and CCA

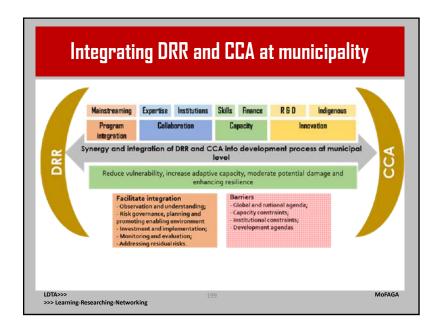
Regulatory framework				es of aster			_	evel (0	isasto cycle		١.	CC mpac	+	Mea	asu S
			uise	13161			gov			-	<u> </u>		_	прас	_		_
	Flood/	Landslides Earthquake	Rain &	brought	Fire	Epidemics	Fedenral	Provincial	Local	Preparedne	SS Response	Rehabilitati	on Agriculture	Forest	Water	Resources	Adantation
Disaster Risk Reduction																	
and Management Act 2017																	
National Building Code																	
1994																	
Local Government																	
Operation Act 2017																	
Environment Protection Act, 2076 (2019)																	
Forest Act 1976 (2019)																	
Public Health Service Act																	
2018																	
Constitution of Nepal 2015																	
LDTA>>>																MoF	•
>>> Learning-Researching-Netwo	rking															IVIOF	46/


Climate change impa	iot. Ilouitii
Change in disease pattern Food and nutrition Climate change Water sources depletion Natural disaster	Precipitation and Typhoid cases from Patan hospital
 Growing risk of Malaria, Kalaazar, and Japanese Encephalitis outbreak particularly in sub-tropical and warm temperature regions of Nepal 	THE PERSON NAMED IN
 Increased exposures to floods and vector-borne diseases 	A STANDARD TO

Plans, polic	iles	.	1111	1 8	Ш	ĠΙ	ιΕί	JIE	:2	W	Ш	ייי	IXI	X I	0 L	LA	·
Plans, policies and strategies			Types disas				-	evel c rerna		Disa	ister c	ycle		imp	-	Mea	ures
	Flood/ landslides	Earthquake	Rain & hailstorm	Drought	Fire	Epidemics	Federal	Provincial	Local	Preparedness	Response	Rehabilitation	Agriculture	Forest	Water	Mitigation	Adaptation
National policy for disaster risk reduction, 2018																	
National DRR strategic plan of action (2018-2030)																	
Forest fire management strategy 2067																	
Forest encroachment prevention strategy 2068																	
Community forest's wood collection and selling guidelines 2071 (2014)																	
National Urban Development Strategy (NUDS), 2017																	
Land use policy 2015																	
National climate change policy 2076 (2019)																	
National Adaptation Plan (NAP)																	










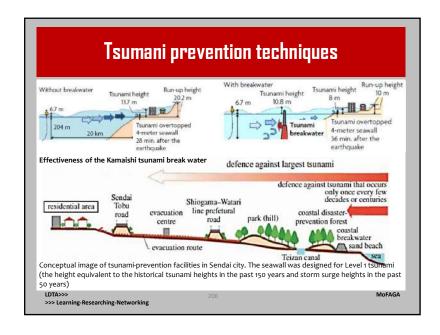
	DRR policies (strateg	ic acti	ion plan	
S. No.	Indicator	Baseline (till 2020)	Short term	Medium term (by	Long term (by
			(by 2024)	2027)	2030)
1. Subs	tantially reduce municipal disaster mor	tality rate			
1.1	Annual average disaster mortality (except roads accident)	1.59	0.70	0.52	0.39
1.2	Annual average mortality by roads accident	1.73	0.76	0.57	0.43
2. Subs	tantially reduce the number of disaster	affected people			
2.1	Annual average number of families directly affected by disaster	61.04	48.83 (80%)	36.62 (60%)	30.52 (50%)
2.2	Annual average number of injured people by disaster	0.53	0.42	0.32	0.26
2.3	Annual average number of people injured by road accident	2.63	2.10	1.57	1.31
2.4	Annual average number of houses damaged by disaster	4.72	3.77	2.83	2.36
3. Signi	ficantly reduce the direct disaster ecor	nomic loss in municip	ality		
3.1	Annual average direct disaster economic loss in municipal GDP	2%	0.5%	0.2%	0.1%
LDTA:	>>> earning-Researching-Networking	201			MoFAGA

	DRR policies & str	ategic aı	ction pl	an
5. Pre	pare disaster risk reduction strategy and action plan at local l	evels		
5.1	Percentage of Government agencies involved	100%	100%	100%
	in resource management and implementation			
	for recovery, rehabilitation and reconstruction			
	based on 'Build Back Better' principle			
	stantially increase the availability of and access to multi-haza	rd early warning syst	ems and disaster r	isk information and
assess 6.1	Percentage of the area that has established	50%	70%	100%
0.1	multi-hazards monitoring and early warning	20%	70%	100%
	system in proportion to the total area of the			
	country			
6.2	Percentage of population receiving early	50%	80%	100%
	warning via local or national information	50%	00%	10010
	system in proportion to the population of			
	disaster affected area			
6.3	No. of wards having forecast based	4	8	14
_	preparedness plan	•		•
6.4	No. of wards disseminating locally useful	4	8	14
	disaster risks information and assessment to			
•				
•	the general people			
6.5	the general people Percentage of population evacuated to safe	50%	100%	100%
6.5		50%	100%	100%

	DRR policies &	atentasi	o ooti	on nlon	
	ס צאוטווטע אאט	20.90GA	C dCU	uti yidil	
		•			
4. Substa	antially reduce disaster damage to critical infrastructure and disru	ption of basic services, includ	ling through develop	oing their resilience	
4.1	Developing resilience of health facilities by retrofitting	12 (75% of total 16)	4	8	12
4.2	Developing resilience of classrooms by maintenance and	257 nos. of classrooms	86	171	257
	retrofitting (Nos.) (343 classrooms: 75% of total school needs				
	retrofitting; and each high school has 10 classrooms and basic				
	school with three classrooms)				
4-3	Developing resilience of school buildings by retrofitting	63 no. (75% of total 84 no)	22	44	63
4-4	Developing resilience of cultural heritages and touristic places		14	28	42
	(monuments and places) by retrofitting (Nos.)	monuments)			
4-5	Temporary public community buildings to be made	7	2	4	7
	permanent structure (no)				
4.6	Protection of forest area through infrastructure development	44 no (50% of total 87no)	14 NO	28 no	44 no
	(Nos.) (Community forest = 87)				
4-7	Percentage of HHs requiring ≥15 min. to collect drinking water	36%	24%	12%	0%
	(4091 HHs)				
4.8	Percentage of HHs using wood for fuel (total HHs 6066 or	53-37%	36%	19%	0%
	53-37%) Farming HHs not have access to irrigation facility in their lands		20%	10%	0%
4-9			0%	0%	0%
4.10	HHs throwing solid waste either in the river or public spaces (road and open spaces) (1250 HHs)	11%	0.4	0.6	0.6
4.11	Developing resilience bridges over different rivers (Total no.	Temporary -1, Dilapidated	7	14	21
4.11	of bridges – 21)	condition-4:	/	14	21
	or bridges 21)	Renovation required -15			
4.12	Developing resilience of public rest house and 'chautaras'	70 (PRC), 75 (PL) and 20 (PG)	23(PRC), 25 (PL), 6	46 (PRC), 50 (PL), 12 (PG)	70 (PRC), 75 (PL), 20
4	(PRC), playground (PL) and parks and greenery (PG) by	/o (1 11c), /) (1 c) and 20 (1 d)	(PG)	40 (1110), 30 (12), 12 (10)	(PG)
	retrofitting and improving infrastructure (Nos.)		,		
4.13		17.5 km (10% of total length	5 km	10.5 km	17 km
	km on both sides makes 175 km in total)	of 175 km)			
4.14	Developing climate smart villages		1	1	1
4.15	Developing climate smart agriculture		1	1	1
4.16	Households not taking completion certificate of their houses (6,868 HHs)	15% or 1,030 HHs of total 6,868 HHs	5%	10%	15%
4.17	Households having own income sufficient for the whole year	65.49% of total HHs	77%	88%	100%

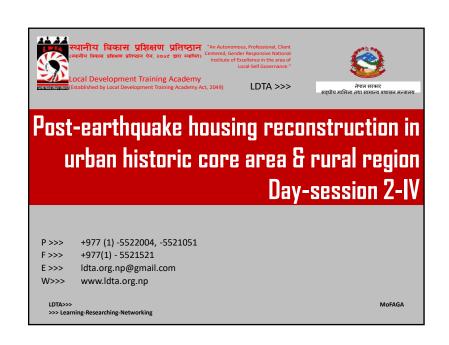
Strengtheni	ng disast munici		ernance/	at
Establishment and strengthening of in	stitutional structures			
Strategic activity	Expected outcome	Time frame	Supporting agencies	Budget sources
Establish a coordination mechanism (vertically with federal and province governments and horizontally with line agencies, NGOs, CBOs, including private sector) to integrate and implement the concept of DRR and CCA in every sector of development	A coordination mechanism will be established at municipality	Short term	MOHA, NDRRMA and province government	Municipality and participating agencies
Establish a special fund and develop a monitoring mechanism for retrofitting of the existing risk structures (private and public) and different sectors	Financial arrangement and accountability will be established	Short term	MOHA, DUDBC, academic institutions, province government	Municipality, province and federal governments
Establish Disaster Risk Management Committees in schools and hospitals including other 'mass gathering' uses	DRM in schools and hospitals will be effective	Short term	Concerned ministries and province government	Municipality. Federal and province governments
Establish Emergency Operation Centre at municipal level	The disaster preparedness and emergency responses will be effective	Short term	MOHA, NDRRMA, MOFAGA	Federal and province governments

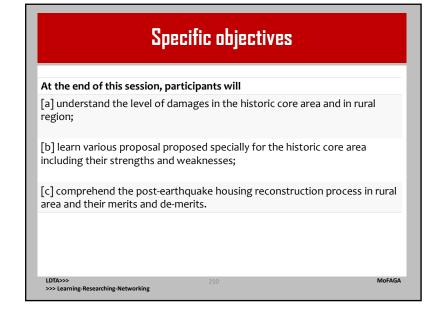









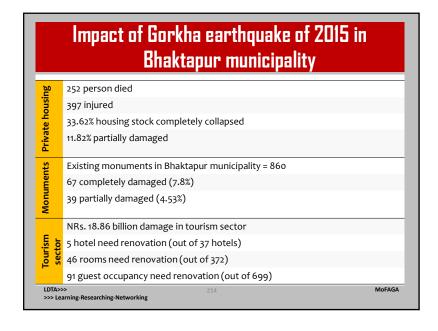





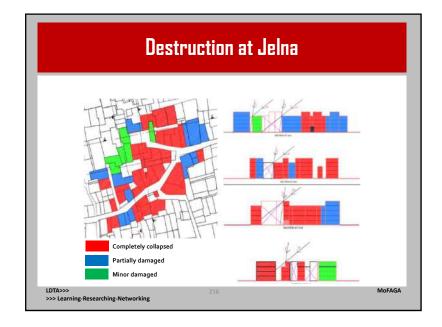








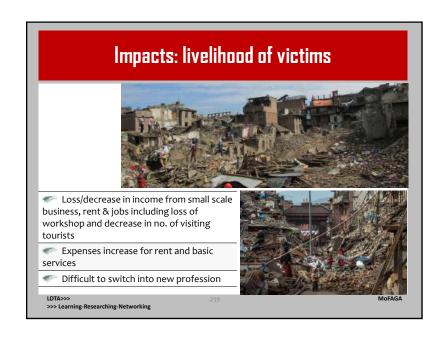


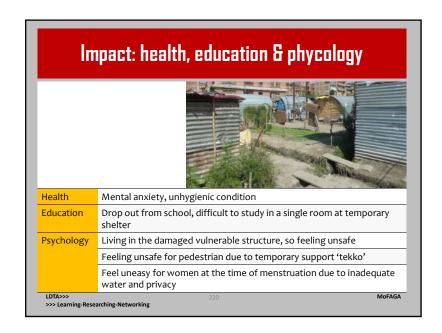


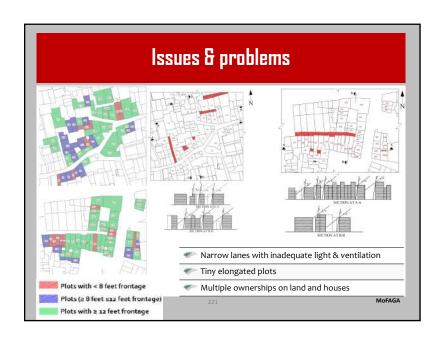


















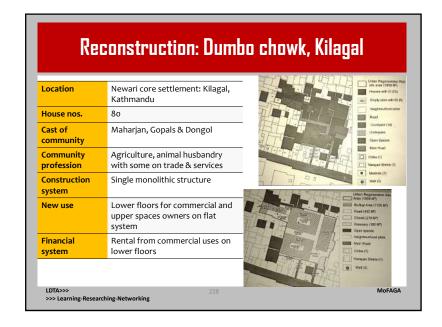








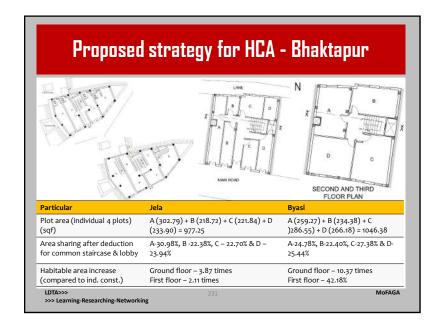


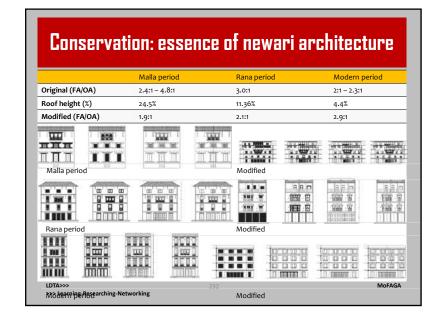





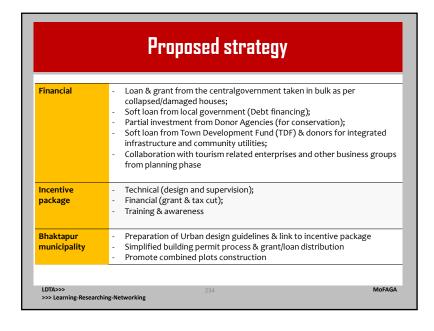


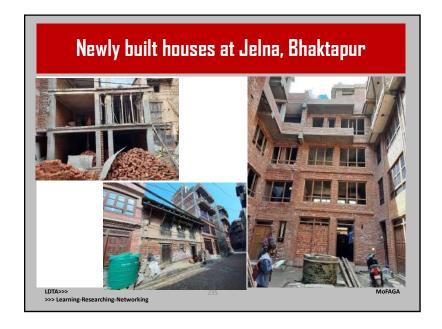







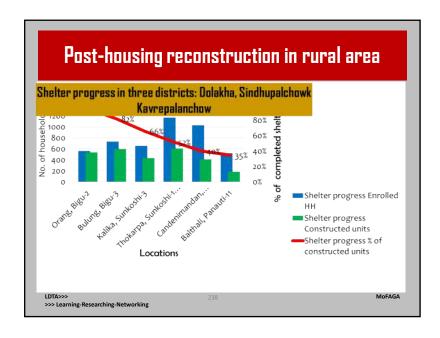














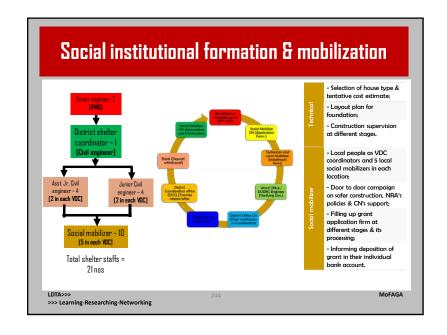
















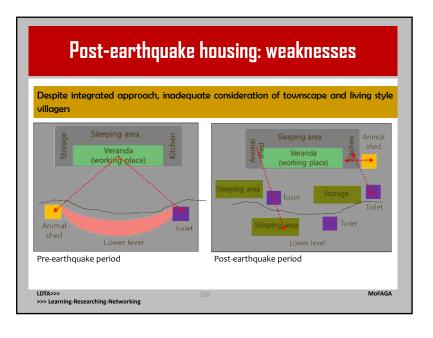
















Take home message

- In the historic core area, the reconstruction should be of 'community driver' with considering the planning at settlement level, acknowledging the historic townscape, socialization space and lifestyle of the inhabitants. Cost effectiveness, safer built form and avoidance of gentrification including integration of reconstruction with livelihood improvement and integrated infrastructure provisions programs are essentials. Facilitation through NGOs specially in technical support and grant disbursement is recommended.
- Caritas Nepal's innovative approach in community mobilization, staffs allocation at site and districts, facilitation in grant collection, building construction and material supply along with inclusion of livelihood programs in the shelter construction has yielded a very good results.
- However, adaptation of ready made design from the catalogue has destroyed earlier townscape, vernacular architecture and lifestyle of the villagers

LDTA>>>
>>> Learning-Researching-Networking

253

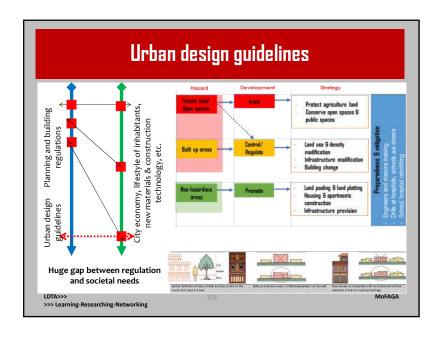
MoFAGA



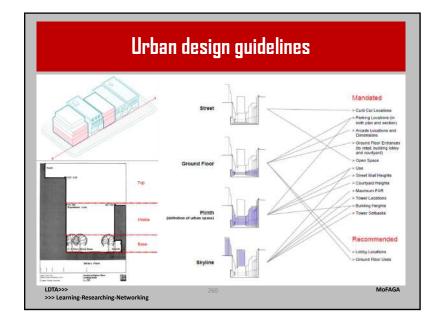


At the end of this session, participants will [a] understand the importance of urban and architectural design guidelines in urban development; [b] learn about different forms of incentives, practices by different public agencies in Nepal; [c] some examples of proposed urban design guidelines and incentive.


Why planned areas are not so much different from haphazardly growth areas in Nepal? Building bylaws are hardly changed but our society, lifestyle and economic base of the cities are rapidly changing? Why ordinary people in most cases do not follow building bylaws? **DTA>>> LOTA>>> Learning-Researching-Networking*

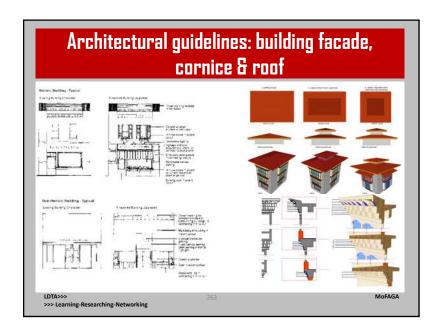






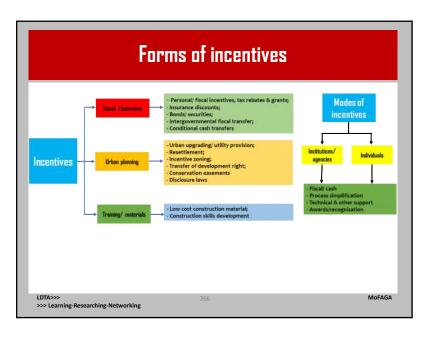


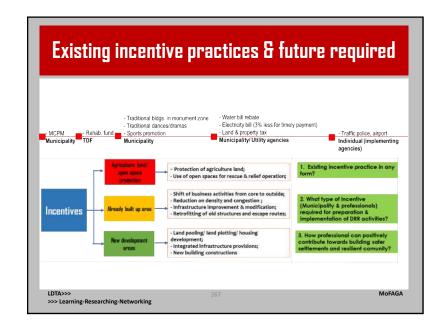








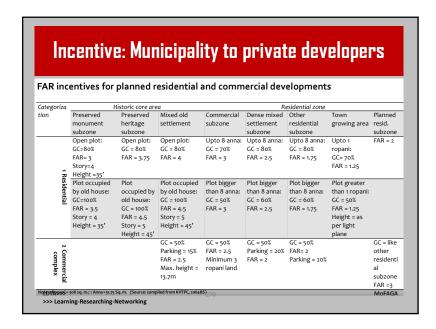


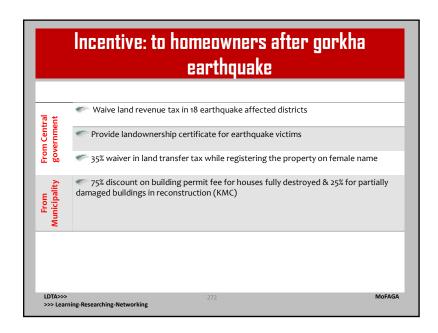




Incentive: municipality to individual homeowners (renovation/retrofitting) Homeowners renovating/retrofitting of heritage value houses in the 'preserved monument sub-zone' within WHS: 50% in royalty in purchasing woods & 10% of cost incurring for cronies Apply to DOA, which recommends to Ministry of Finance and then to Ministry of Forest Compliance with prevailing Building bylaws & National Building Code & permit through the concerned municipality GON through a notice in Nepal Gazette exempt the house and land tax to be levied on the private ancient Municipality can set the incentive package for the individual homeowners to promote conservation (and retrofitting) of traditional houses. It can even provide necessary technical and financial support to individual for conservation of Momeowners renovating or retrofitting of heritage value houses in the 'preserved monument sub-zone' within WHS: 100% material cost used on visible facades & 75% of wooden costs for roof, door and windows frames (BM) Safety measure- through renovations/retrofitting (public monuments & private health Renovation/retrofitting of public monuments in Kathmandu valley GTZ/udle to user group with 10% - 90% subsidy with commitment of contributions from users group as well as involvement of municipality municipality DUDBC in coordination with Ministry Renewal of private hospital only after retrofitting and other safety measures (each two of Health for regulation of private year period) health facilities LDTA>>> MoFAGA >>> Learning-Researching-Networking

Incentive: urban	ı development for Kat valley	thmandu
To analyze Incentive practice in	the Kathmandu valley focusing four	issues
[a] Central government's fiscal t	transfer to Municipality;	
[b] Incentive from Municipality	to Real Estate Developer;	
[c] Incentive from Municipality t	to Individual Homeowners for new co	nstruction; and
[d] Incentive from Municipality buildings	to individual homeowners for retrofit	ting the existing
National government Local government Individual homeowners (nes controcten)		- Rical/cath - Process simplification - Technical & other support - Award /recognition
LDTA>>> >>> Learning-Researching-Networking	271	MoFAGA





Issues to be considered for incentive mechanism



No incentive related to land use plan & zoning is available: need to work out further



Training masons/carpenters or even engineers on DRR has begun but the homeowners often hire/use their own for construction and renovation activities



Incentive becomes ineffective if the benefit is nominal, if the process is lengthy



A mechanism is essential comprising of individual homeowners (real estate companies), municipality & third party (professionals, trained masons/carpenters, etc.)

LDTA>>>
>>> Learning-Researching-Networking

MoFAGA

Incentive for newly built houses in Bhaktapur



- Building should be lies in WHS and Old City.
- _Building should be built as Building Bye laws of Bhaktapur Municipality.
- Building should constructed with traditional form.
- Construction Completion Certificate.
- Filled form should be submitted in Building Permit Section
- Forwarded to concern ward office for ward engineer technical report.
- As per technical report BPS calculate the amount of used traditional materials like Dachhi Brick, butta Brick, Jhingati brick etc.
- _Altogether 35 % of building facade brick, timber for door/windows, Jhingati tiles for Pakha and Slope Roofs.

Mof

Incentives for newly built houses in Sankhu



>>> Learning-Researching-Networking

- Free Building Permit, No Revenue taken for building permit
- Grant of 100000 (in words one lakh only) for the houses built as per bylaws inside core areas only
- Special considerations for windows of special architecture eg. Sa: jhya, Ga: jhya
- Discount in wooden works for 50 cft from central government
- Plus incentive of 50000 (fifty thousand only) for heritagical building from Nepal Reconstruction Authority (NRA)

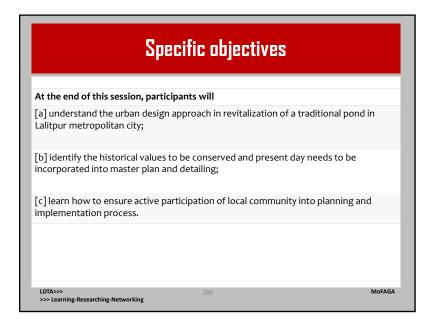
MoFAGA



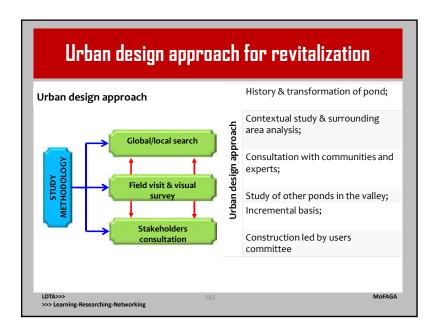
Urban design and architectural design guidelines are essential to address the societal needs, site context and multiple design options, besides planning and building regulations; Urban design guidelines should be linked with different forms of incentive mechanism to encourage real estate developers and individuals; Urban and architectural design guidelines can be effectively applied to newly developed area as well as already built up area, depending on the level of regulations of building and urban growth. MoFAGA






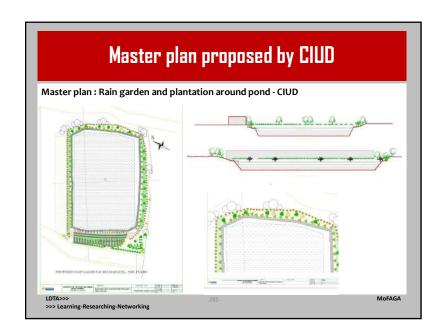


How do you proceed design of revitalization of traditional ponds? How do you convenience municipality, ward office and local community on the proposed design whereas two master plans have already been proposed by different agencies? How do you ensure best design that is acceptable to local communities? LDTA>>> Let a communities and the communities are plans have already been proposed by different agencies?




Why pond & public open space are significant? Significance of Pond revitalization - part of Malla period water infrastructure system – heritage; - landmark, socio-cultural values, special land use (micro climate effect) & public space; - a special land use in the busy city, near Lagankhel bus park (node); - community attachment and public sentiment Significance of open space Rapid urbanization, haphazard urban growth – reduction of public green space Health value/benefits, besides relaxation, enjoyment & entertainment places - 9 sqm per capita – Organised green open space required (WHO & FAO) - 5% of open space in metropolitan city but at present 0.06% of LMC area [0.48% in KMC]




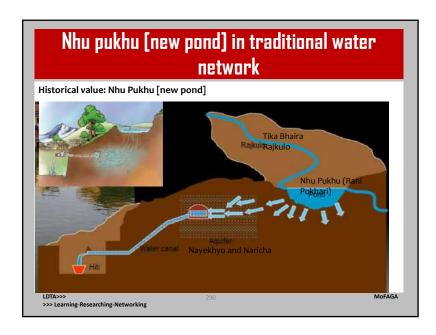










































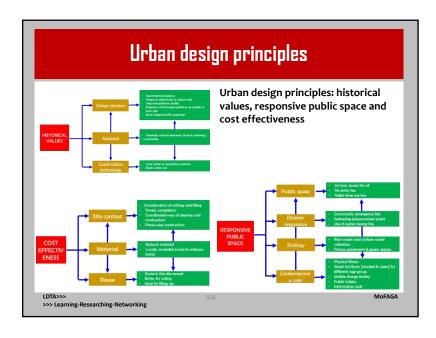


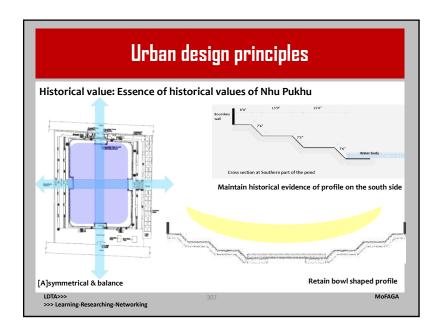


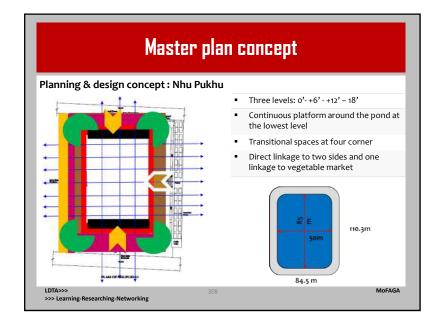





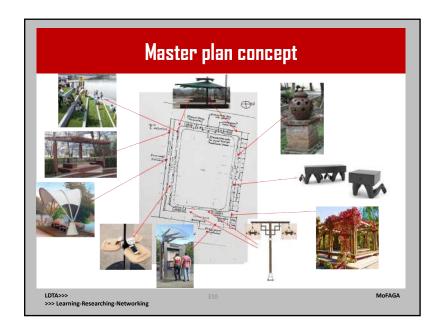

















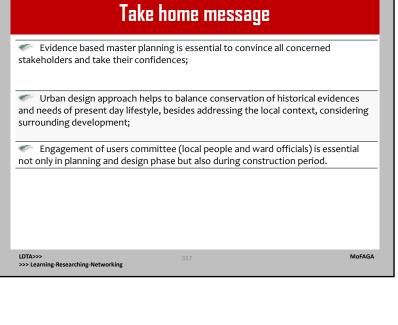


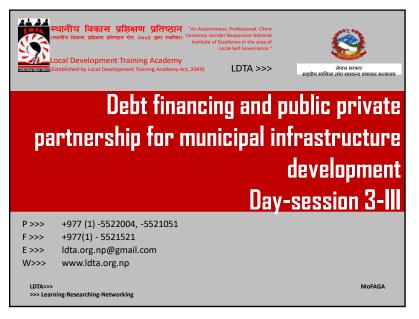






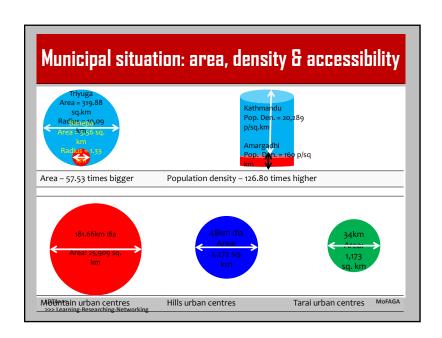
Take home message Evidence based master planning is essential to convince all concerned stakeholders and take their confidences; Urban design approach helps to balance conservation of historical evidences and needs of present day lifestyle, besides addressing the local context, considering surrounding development; Engagement of users committee (local people and ward officials) is essential not only in planning and design phase but also during construction period. LDTA>>> MoFAGA >>> Learning-Researching-Networking

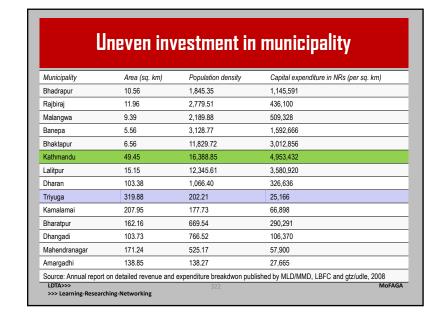






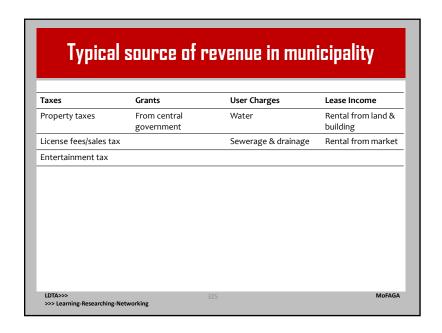
Specific objectives At the end of this session, participants will [a] understand debt financing and public private partnership for municipal infrastructure provision; [b] learn about demand and supply on urban infrastructure in Nepal; [c] to review the case of pedestrian overhead bridge construction in Kathmandu valley. >>> Learning-Researching-Networking

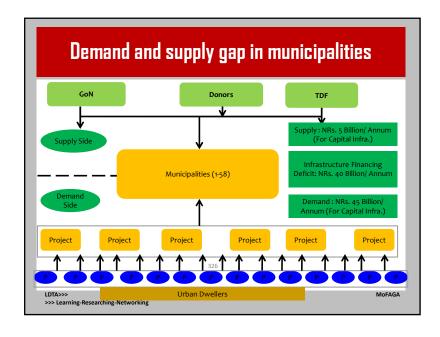


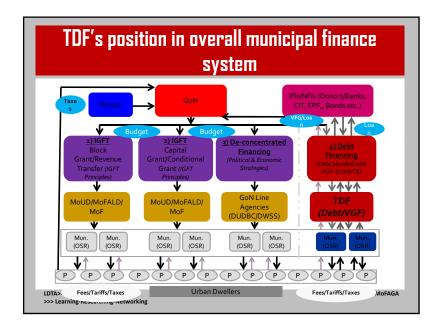


Infrastructure	: investment & mai	ntenan	ice needs	s (average	2005-2015)
Country	Investment (% of C	GDP)	Maintenar GDP)	nce (% of	Total (% of GDP)
Low income	4.2		3.3		7.5
Investment in	infrastructure (% o	f GDP)		7-10%	
Nepal (o.8%) / Pak	istan (1.4%) apua New guinea (2%)	India	(5.7%) no PDR	China (9 Korea	.3%) Japan/ South

	nvestment required	in urban in	frastructure
nve	estment required for urban infra	structure (UI) anr	nually
	Present investment in UI Required investment in UI Gap in UI investment	@ \$13 per capita @ \$37 per capita @ \$24 per capita	
	Required investment for 4.52 million	@ \$24 per capita	\$108.57 million
	Required investment for 265 small towns	@ \$24 per capita	\$85.90 million
	Total investment required		\$194.47 million
	To implement periodic plan projects in 58 municipalities	@ TDF' estimate	NRs. 45 billion (€398 million)
	Municipal revenue	@ revenue	NRs. 4 billion (€35 million)
	Total investment required for UI in municipalities	@ TDF' estimate	NRs. 41 billion rupees (ϵ 362 million
	Total funding required to meet the MDG target	@ Water Aid between 2000-'15	US\$1,099 million , equivalent to \$69 million annually.







A) Total Recurrent Revenue	NRs. 4640.86 million/annum
B) Total Recurrent Expenditure	NRs. 1459.26 million/annum
C) Net Operating Surplus	NRs. 3181.60 million/annum
D) Total Borrowing Capacity (BC): 25% of Net Operating Surplus	NRs. 795.40 million/annum
Class A Borrowers	24 nos. with BC more than NRs. 10 million/annum
Class B Borrowers	27 nos. with BC in between NRs. 5 million to NRs. 10 million/annum
Class C Borrowers	7 nos. with BC less than NRs. 5 million/annum

Municipal financing thru' PPP or debt financing

BRIDGING THE INVESTMENT GAP:

Commonest Reason cited for undertaking PPPs

- 1. Inadequacy of resources with government (commonest reason)
- By leveraging on committed government funding it is possible to finance projects of much larger magnitudes
- 3. In this regard the 11th Finance Commission envisages that 30% of the investment requirements would have to be met through market engagement in the form of PPPs or Debt Financing

LDTA>>>
>>> Learning-Researching-Networking

MoFAGA

What a PPP is & what it is not

- 1. PPP is not privatisation or disinvestment
- 2. PPP is not about borrowing money from the private sector
- 3. PPP is more about creating a structure
- ... in which greater value for money is achieved for services
- ... through private sector innovation and management skills
- ... delivering significant improvement in service efficiency levels
- 4. This means that the public sector
- ... no longer builds roads, it purchases kilometres of maintained highway
- ... no longer builds prisons, it buys custodial services
- ... no longer operates ports but provides port services through world class operators
- ... No longer builds power plants but purchases power

>>> Learning-Researching-Networking

IVIOFAGA

Future possible financing

Issuance of bonds Public private partnership Foreign Direct Investment (FDI)

Issues related with grants from higher authority

Transfers can distort local decision-making. Conditional transfers require municipalities to spend the funds they receive according to the guidelines of senior governments and often require matching funds on the part of the recipient municipality

Funding from senior governments can also lead to inefficient local revenue decisions. In particular, there is no incentive to use proper pricing policies for services provided where grants cover a large proportion of capital costs. Large grants for capital projects such as water and sewage treatment plants, for example, may remove all incentives to use volumetric pricing to reduce the demand for water.

Transfers may encourage people to stay in communities at risk. Capital grants may prop up communities that simply cannot survive on their own. Some small, rural, and remote communities, for example, may be unable to provide adequate levels of service at reasonable tax rates22 or at reasonable user fees. On the expenditure side, low population density leads to high per capita expenditures because these communities cannot take advantage of economies of scale in service provision.

A recent study on the effects of financing the metro in Santiago, Chile, from grants provided by the central government indicated that funding large metropolitan capital works from central government grants can lead to increased regional inequality and distorted metropolitan growth.


Generally, transfers reduce accountability. When two or more levels of government fund the same service, accountability problems arise.

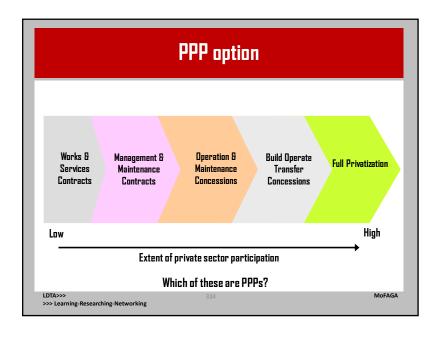
LDTA>>>
>>> Learning-Researching-Networking

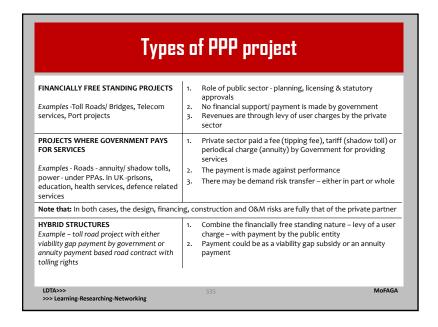
MoFAGA

PPPs: common myths & concerns

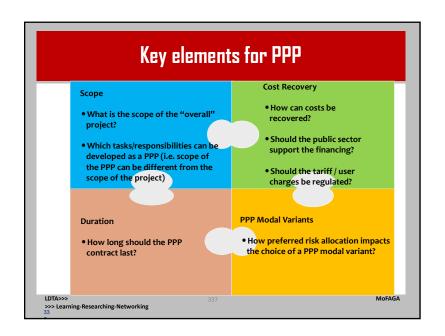
Myth/Concern	Clarification
Profit motive of private sector is incompatible with the service motive of public sector	No. The key is to harness private sector's profit motive, by incentivizing them to provide better quality service and earn reasonable return.
PPPs increase user tariffs	Not Necessarily. When appropriate safeguards like effective regulation and/or adequate competition are in place. However in sectors where existing tariffs are inadequate to cover costs of specified level of service tariffs may initially require some upward adjustment. Over time efficiency gains expected to rationalize tariffs.
 Money for PPPs comes fror private sector "pockets" 	n Initially, YES. But private sector would make those investments provided they can recover those investments either from users or the government with reasonable return.
Once a private sector partner is brought in, there is little or no role for the public sector	No. Public sector's role changes from direct involvement in construction and service provision, to ensuring that the PPP delivers value for money for the government and better services for users.
LDTA>>> >>> Learning-Researching-Networking	332 MoFAGA

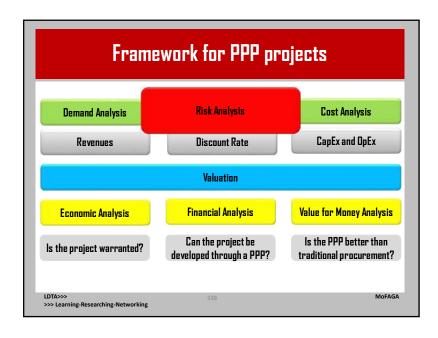


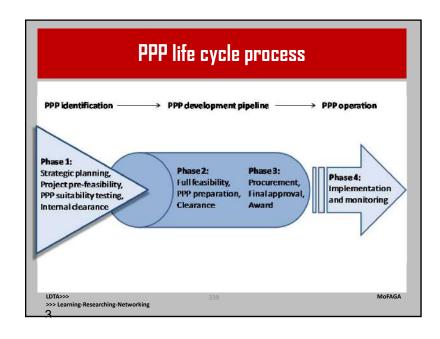





FOR A PROJECT TO BE UNDERTAKEN ON A PPP BASIS The public entity should have the enabling authority to transfer its responsibility – enabling legislative & policy framework OR an administrative order to that effect Engagement with a Private Partner should bring in Value for Money The instrument of transfer is the Contract OR Concession Agreement FOR A PROJECT TO BE CONSIDERED A PPP 1. There should be a significant transfer of responsibility to the private entity – usually including financial investment obligations 2. Payment to the private entity for services based on achievement of pre-specified levels and standards of performance – directly by users (tolls/user fees) or paid by the public entity (annuities for instance) 3. The nature of the relationship should be long-term in order to derive maximum benefits









Contractual agreement between KMC and private party (Innovative concept)

Agreement date: 1st Kartik, 2057 BS;

Lease: 12 pedestrian overhead bridges (6 new construction and 6 already built by KMC) at NRs 1,20,000 per year with 5% increment in every two years;

- · Public party: Kathmandu Metropolitan City (KMC)
- Private party: Innovative Concept Pvt. Ltd.
- Type of contract: Lease for 20 years
- Tudikhel Area: Sundhara Bir-Hospital Bhotahiti Ratnapark City Buspark Bhadrakali – Sahid Gate and both side footpath area;
- If private party doesn't work well or doesn't want to work further, Municipality break the contract without any compensation.
- Income tax, VAT & other taxes shall be paid by private party.
- ❖ Disputes regarding the contract shall be resolved by mediation/ arbitration

>>> Learning-Researching-Networking

341

MoFAGA

Pedestrian overhead bridge construction

Kathmandu metropolitan city (Public)	Innovative concept (Private)
New Pedestrian overhead bridges without its investment	Rent from the shops
No need to operate and maintain them for the lease period	Revenue from commercial ads on hoarding board
Public amenities – toilets as well as cleanliness and municipal slogan shall be available without cost	Construction on phase-wise

Ownership of the assets after lease period







LDTA>>>
>>> Learning-Researching-Networking

Contractual agreement between KMC and private party [Innovative concept]

- ❖ Toilet/ Shops/ Advertisement hoardings can be used in the bridges;
- ❖ Master plan of the developed areas should be developed by the private party to the municipality;
- Municipality manages W/S, electricity & telephone lines;
- Maintenance & painting by private party;
- * Restriction for structural change in municipal 6 bridges;
- ❖ Municipal logo & message shall be clearly seen in the overhead bridge;
- Bridges insurance by private party;
- Investors' investment security: Municipality
- ❖ Footpath, Tudikhel area to be maintained by private party;
- ❖ All investment shall be payable to the private party if Municipality break its contract

>>> Learning-Researching-Networking

342

-- --

Sundhara overhead bridge

Sundhara Overhead Bridge (at eastern side of Telecom office)

Shops: 6 (3 shops in each side) and Rent: NRs. 50,000 / month

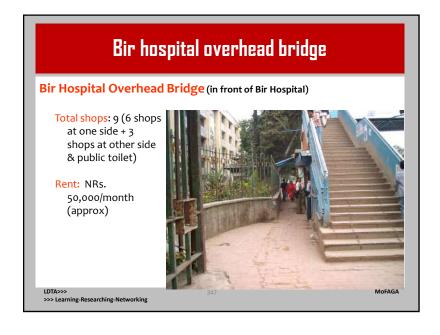


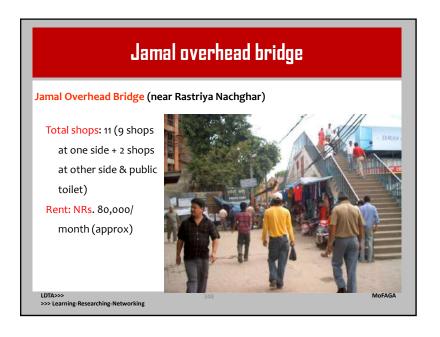
LDTA>>>
>>> Learning-Researching-Networking

MoFAGA









Bhotahiti overhead bridge

Bhotahity Overhead Bridge (in front of Durbar High School)

Total shops: 11 (9 shops at one side + 2 shops at other side & public toilet) Rate: NRs. 80,000/month (approx)



>>> Learning-Researching-Networking

Outcome of pedestrian overhead bridge

- Pedestrian safety, convenient and comfort;
- Grade separation;
- Local character, city aesthetic and architectural features

LDTA>>> 351 MoFAC >>> Learning-Researching-Networking

Rent collect	ed by private	party
Rent collected from all 44 shops	NRs. 3,65,000.00	Only from the KMC
Revenue generated from hoarding boards	NRs. 1,00,000.00 (approx)	bridges
Advanced deposit from each shopkeeper (NRs. 1 lac to 1.5 lac)	NRs. 60,00,000	
LDTA>>> >>> Learning-Researching-Networking	350	MoFAGA

Take home message

Debt financing is necessary for basic infrastructure provision in many municipalities in Nepal.

Public private partnership is another technique of building infrastructure for win-win situation on both parties (public and private);

Project appraisal and financial calculation should be done effectively for successful implementation of ppp projects, which is not the case for pedestrian overhead bridge construction in Kathmandu valley

LDTA>>>
>>> Learning-Researching-Networking

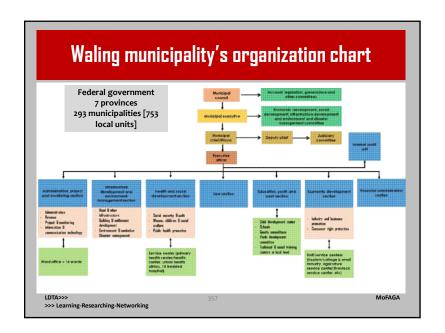
MoFAGA

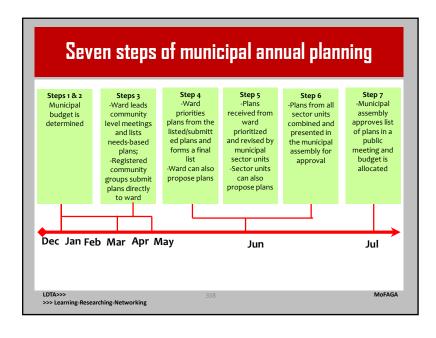


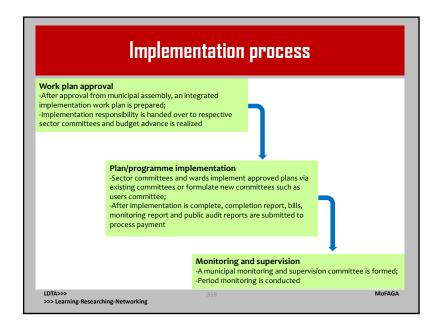


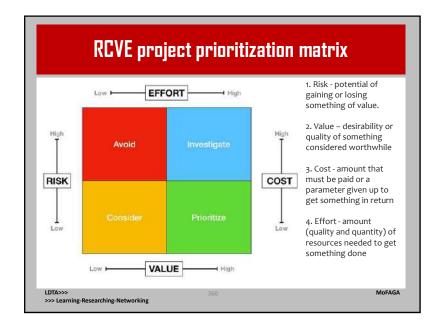


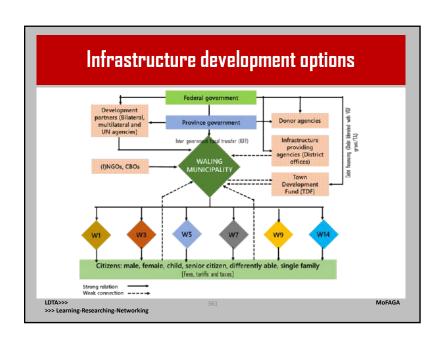
What are you opinions on these issues?	
How municipalities prepare their annual programs?	
What are the benefits of engaging communities in implementation of projects?	
LDTA>>> >>> Learning-Researching-Networking	MoFAGA









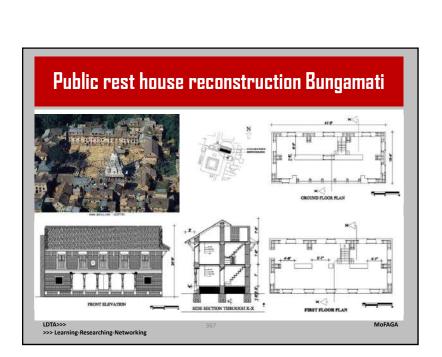


							ŢΖ	07	J -	-/L	7 D	ופ							
Wards	Economic	Social	Forest, soil	Environment & DM	Road and bridges	Drainage & sewerage	Building	Women, youth &	Drinking water	Irrigation	Industry	Electricity	Culture & tourism	Park & playground	Agriculture	Education	Health	Energy	Promotional &
1	1	3		7	8	3	1												2
2		26	2	2	22		10	2	6	2	1	3	3						2
3					15			2	5	2			2	3	4	2	2		
4		2		7	14		4	3	7	5			1		5			1	6
5					24		5			12				1				1	
6		1		1	23		7	1	12	2	1		1	3	8		1		
7					14		2	1	1	6			1		1				
8					9		5		3										1
9				3	3		5	6	2				6	1	9			2	10
10				1	11	5	12								2				2
11				5	21	1	5		6	5			3		5				2
12	3	2			13	2	2		2				1	1					
13	4				9		16	2	3	4			3						9
14				1	88		25	8	25	15			1						5
	8	34	2	27	274	11	99	25	72	53	2	3	22	9	34	2	3	4	39
are li	: Most of	n constr	uction	of gab	e walls										and dis	aster n	nanage		rojects

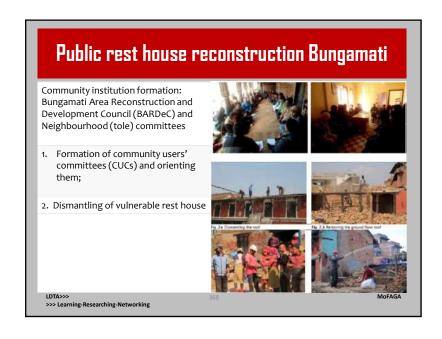
	Putalibazar munici	المحالية	OODE ID	
	Larannazai, ilialiiri	panty L	ZU75-''/	6BS]
5. N.	Project names	Level of priority	Category	Budget allocated (NRs
ıa	Protection of Birendra Nagar settlement through construction of gable walls	Top priorty	Physical	1500
ıb	Irrigation at Lamage fat	Top priority	Economic	4500
2a	City level park construction and management (Kamidanda-multi year project)	Municipal	Environment	500
2b	Wire mess boundary for Kavre playground	Municipal	Children	50
2C	Aadhikhola dairy development corporation	Municipal	Economic	500
2d	Management of Organge nursery	Municipal	Economic	400
2e	Management of Coffee nursery	Municipal	Economic	100
2f	Shera Thulakhel Datbise irrigation project	Municipal	Economic	150
2g	Hudikhola Pashase irrigation project	Municipal	Economic	150
2h	Rangkhola Jagetar irrigation project	Municipal	Economic	100
2i	Gable wall construction at Jholungpul Simalchaiur	Municipal	Environment	500
3a	Construction of greenery child park at Narayansthan	Ward no 1	Child centric	100
3b	Vegetable farming irrigation at Lagantum	Ward no 1	Irrigation	100
3C	Irrigation frin Bhuvankhola Thati	Ward no 2	Irrigation	20
3d	Training for differentlyable persons on disaster management at community learning centre	Ward no 2	Differently able people targetted	20
3e	Coonstruction of Araudi irrigation at Kuwarbasti	Ward no 3		50
3f	Construction of play ground at Godar gaun	Ward no 3	·	100
3g	Training on vegetable farming (seson and on-season)	Ward no 4		30
3h	Disaster management and reconstruction or renovation	Ward no 4		200
3i	Landslide control at Dhordunga	Ward no 4	Infrastructure	50
Bj LDT	raConstruction of Tari irrigation 363	Ward no 4	Infrastructure	50 MoFAGA
3k >>>	Learntry-Nesetrenby Networking	Ward no 4	Infrastructure	30
3	Irrigation at Lamadanda	Ward no 4	Infrastructure	50


			[207:]-'`/	76 BS]		
S. No.	Project sector	No of programs	Budget allocated (NRs in 'ooo)	S. No.	Project sector	No. of programs	Budget allocated (NRs '000)
1	Energy	4	1,292	6	Women, children and senior citizen	14	1,403
2	Agriculture	11	3,604	7	Youth council & sports	5	882
3	Environment	2	181	8	Education	68	234,411
4	Culture	2	1,000	9	Rural drinking water & sanitation	12	6,307
5	Forest and soil conservation	4	1,300	10	Health	85	55,320
					Total		305,700
					Fiscal year grant		133,100
	Total grnat from	n Governme	nt of Nepal				438,800

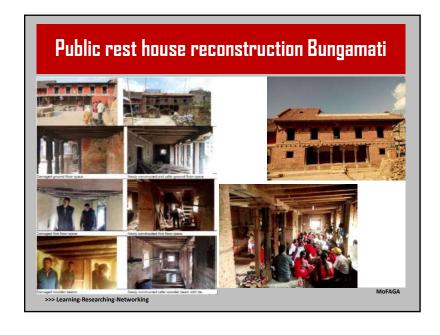
	١	Var	d le	VE	el pr	oje	cts	at	W	ali	ηį	, ,	πL	ıni	ci	pa	lit	у	
Wards	Economic	Social (gender balance & social inclusive)	Forest, soil conservation	Environment & DM	Infrastructure (Road and bridges & buildings)	Drainage & sewerage & solid	Building	Women, youth&	Drinking water	Irrigation	Industry	Electricity	Culture & tourism	Park & playground	Agriculture	Education	Health	Energy	Promotional & institutional
1		5		1	9	1		1	1	3					3	1			4
2		1			12			1	5	3			2		1	3			1
3		3			2		6	1	4				3		1	3			
4		1			8		1	1			1		1		6	1	1		1
5		4			14			1	2	3	1		4		1		1		3
6					10		5		5	3					2				
7				1	13		4	1	6				4		2	1	1		1
8		1		1	7	4	2		2	1					1	1		1	
9		3		1	10				4	1			1		2	1			1
10		3			4	2		2	3				1		11	1			2
11				1	2	1		3	4					1	2	3			3
12	1	4		1	5		6		1	2			2		2		1		1
13 _{LD}	TA>>>	1		1	8	3		165	5						3	1		Mo	FAGA
14>>	> Lear	ning-Resea	rching-f	letwo	13		4	2	10						8	2			2

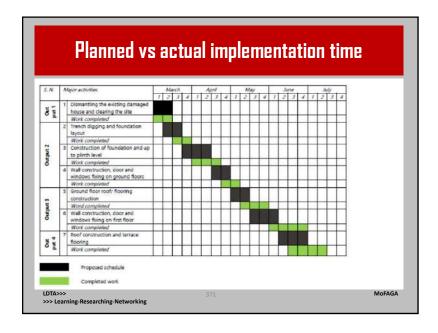


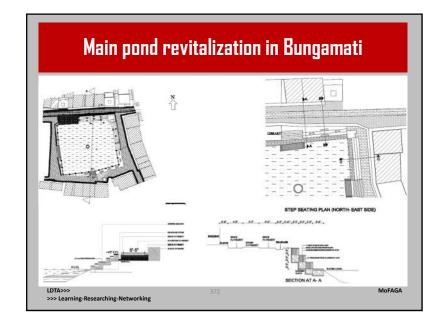
Projects implemented by Waling municipality [2076-'77 BS] Project names Category Budget allocated priority (NRs in 'ooo) Tarikhet irrigation construction at ward no 5 Minicipal Economic 300 Replacing thatched roof by colored CGI sheets Municipal 5000 Environment protection, disaster management and Federal climate change in all wards government Formation of volunteers and training for them on Federal Social disaster management government 3a Baire irrigation pond construction at ward no 14 Provincial economic 200 government 2880 Lower Lyauntari irrigation project Provincial Ecnomic Amale Bhodhichauir irrigation Provincial Economic 500 Parithock irrigation pond construction Provincial Infrastructure 200 Udiyachauir irrigation Provincial Economic 500 Pandekhola drinking water and Mani khela irrigation Provincial 500 development Thulo irrigation project Economic 500 4a Distribution of seeds pf rice, wheat, maize as well as UNDP fruits, distribution of equipments for farming including training of bee farming in all wards 4b Support in animal husbandary in all wards UNDP Economic
























	Advantages of users committees
Users	Sense of ownership and hence take care of renovation and operation
Users committees	Contribute in cost through labor contribution
nittees	Earn some financial benefits by local people
	Ensure quality during construction and selection of material
	Strengthen municipal and ward level with community organizations and local individuals

Cost estimat	e: community cont	tribution	
(a) Reconstruction of Public Rest Ho	ouse (Pati) at Machchendra Bahal		
Particular	Contribution (%) of total estimated cost	Cost (NRs)	
Total estimated cost	100%	7,385,885.12	
UN-Habitat's contribution	75%	5,539,413.84	
Community's contribution (cash in kind)	25% (10% + 15%)	1,846,471.28	
(b) Revitalization of De-Pukhu at Ko Particular	Contribution (%) of total estimated c	ost Cost (NRs)	
Total estimated cost	100%	2,546,928.00	
UN-Habitat's contribution	90%	2,292,235.00	
Community's contribution (cash in kind)	10%	254,692.80	
Cost estimate of combined projects	1		
Particular	Contribution (Cost (NRs)	
Total cost		932,813.12	
UN-Habitat's contribution		831,648.84	
Community's contribution	21.16% 2	,101,164.08	
LDTA>>>	378		MoFAGA







Sharing of review of municipal projects and discussion

Specific objectives

At the end of this session, the participants will

- [a] learn different types of municipal projects: planning, designing and implementation including post-construction management;
- [b] share among participants on various issues and problems faced during the development process; and
- [c] observe those already implemented projects from urban design perspective and realize the areas for improvements.

LDTA>>> 383 MoFAGA
>>> Learning-Researching-Networking

Sharing of review of municipal projects and discussion

Activity 1: Each participant will share experience of municipal project implementation

- While sharing the experience of municipal project implementation, focus will be on
- (i) planning, designing and implementation process,
- (ii) problems faced and issues raised and
- (iii) agencies involved, budget allocation and related legislation.

LDTA>>>
>>> Learning-Researching-Networking

384 MoFA

Sharing of review of municipal projects and discussion

Activity 2: Categorization of projects and issues and problems faced

- All the meta cards can be grouped as per nature of the project (physical, economic, social, etc.) and the issues/problems faced during development process.
- Those issues might be associated with weak planning, lack of community participation, failure of individuals to follow building bye laws and National Building Code, cost override, delay in implementation and so on

>>> Learning-Researching-Networking

Sharing of review of municipal projects and discussion

Activity 4: Lessons learned

Identify the lessons to be learned from the past mistakes and proposed recommendations for the future municipal project design and implementation

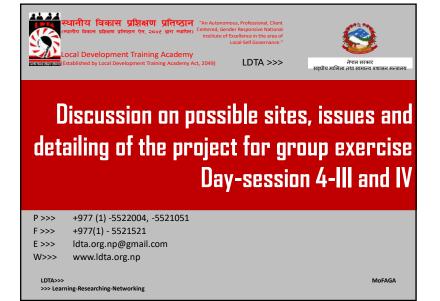
>>> Learning-Researching-Networking

Sharing of review of municipal projects and discussion

Activity 3: think of those identified issues and problems from urban design perspective

Discuss, brainstorm and facilitate on how those problems and issues raised during the development process could have been addressed through urban design approach, techniques and strategies

>>> Learning-Researching-Networking



Discussion on possible sites, issues and detailing of the project for group exercise

Specific objectives

At the end of this session, the participants will

- [a] come us consensus for possible projects for group exercise;
- [b] develop check list for each project; and
- [c] understand the parameters to be observed during site visit

>>> Learning-Researching-Networking

MOEAGA

Discussion on possible sites, issues and detailing of the project for group exercise

Activity 2: Group formulation and refinement of discussion towards finalization of projects for group exercise

- Divide the whole participants into 4-5 groups, each group comprising at least 4-5 participants.
- Ensure that each group is balanced in terms of gender and educational background (architect, draft person, engineers, overseers, etc.)
- Develop at least four-five different type of projects for group exercise.
- Make sure each project for group exercise is relevant to municipality and has activities that resembles to municipal activities

LDTA>>>
>>> Learning-Researching-Networking

MoFAGA

Discussion on possible sites, issues and detailing of the project for group exercise

Activity 1: Brainstorming and discussion over development of possible projects for group exercise

 Discuss over possibility of developing a project for group exercise based on the earlier categorization of various municipal activities/projects as per their nature and features

LDTA>>>
>>> Learning-Researching-Networking

MoFAGA

Discussion on possible sites, issues and detailing of the project for group exercise

Activity 3: Finalize the possible projects for group exercise

- Possible projects for group exercise might be of different natures:
 - [a] Master layout plan preparation of any proposed land pooled area,
 - (b) pedestranization of mixed use area (existing one) through improvement of footpaths, instalment of street furniture and public amenities (street lighting, dust bins, signage, street marking, etc.),
 - (c) development of public open spaces by improving linkages, linking with surrounding buildings (especially ground floor uses), providing public amenities such as drinking water, public toilet, furniture and other activities to engage people of different age groups, and
 - (d) identification of salient features, heritage values of historic districts (neighborhoods) and formulation of urban design guidelines along with incentive mechanism for conservation of townscape.

LDTA>>>
>>> Learning-Researching-Networking

Discussion on possible sites, issues and detailing of the project for group exercise

Activity 4: Assign the group with project of group exercise base on individual interest, educational background and work experience

- Development of important check list for each project while visiting site in next session (Day 5).
- For instance, to carry out group exercise on 'pedestranization of mixed use area' check list can be: width of the footpath and its continuous network, available facilities for pedestrian, safety and security condition, possibility of using foot path by blinds and differently able persons, linkage with ground floor use of buildings on both sides of streets, light and ventilation on streets, street characters and so on. Also, ensure the list of drawings, data and other information required for each

LDTPPOJECT.
>>> Learning-Researching-Networking

MoFAGA



Site visit, observation, mapping and discussion

Specific objectives

At the end of this session, the participants will [a] gather adequate information of the site for group exercise;

[b] take not of site specific information and data through different means: and

[c] understand the site context and major issues and problems.

LDTA>>>
>>> Learning-Researching-Networking

MoFAGA

Site visit, observation, mapping and discussion

Activity 1: Visit the site along with check list and maps

- Each group with visit the site along with check list and maps
- Each member of the group observe the study area focusing on the aspects mentioned in the check list, take pictures, note in the map and draw other information as necessary

LDTA>>>
>>> Learning-Researching-Networking

Site visit, observation, mapping and discussion

Activity 2: Note down site specific issues and problems

 Each member will not only rely on the check list but also take note of site specific issues and problems, talk with local people and visitors for extra information

Activity 3: Discuss with other members of the group and teacher whenever necessary

 Discus with other members of the group and teacher on various issues during site visit in order to get maximum contextual knowledge

LDTA>>>
>>> Learning-Researching-Networking

397

MoFAGA

*An Autonomous, Professional, Client स्थानीय विकास प्रशिक्षण प्रतिष्ठान (स्थानीय विकास प्रशिक्षण प्रतिष्ठान (स्थानीय विकास प्रशिक्षण पति , 2002 चरा स्थानिश (Sender Responshe National Sustitute of Socience in the area of Local Development Training Academy Local Development Training Academy Established by Local Development Training Academy Act, 2049) LDTA >>> Group exercise & discussion Day-session 5-III and IV P >>> +977 (1) -5522004, -5521051 F >>> +977(1) - 5521521 E >>> | ldta.org.np@gmail.com W>>> www.ldta.org.np LDTA>>> MoFAGA MOFAGA

Site visit, observation, mapping and discussion

Activity 4: Familiarize with site context and various issues to be addressed

 Each member of the group makes the site context familiar by collecting sufficient information through different means and noting them

LDTA>>>
>>> Learning-Researching-Networking

MoFAGA

Group exercise and discussion and preparation for presentation

Specific objectives

At the end of this session, the participants will [a] understand the major problems and issues associated with site;

- [b] develop a framework for addressing those issues and problems by combining the information of the site and knowledge gained from previous various lectures from Day 1 and
- [c] propose some key solutions along with recommendations

LDTA>>>
>>> Learning-Researching-Networking

Group exercise and discussion and preparation for presentation

Activity 1: Critically review the information collected from site

 Familiarize the site context by mapping and writing various information collected during site visit over maps so that all information are available in a collective way for all participants in the group

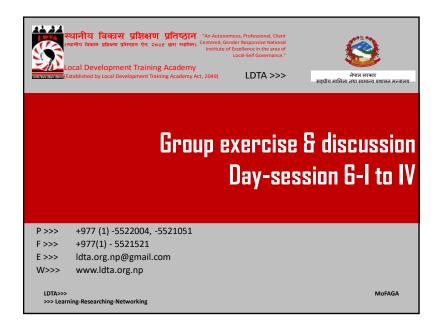
Activity 2: Develop a framework based on site context and knowledge gained from lectures in previous days

 Each participant can develop a separate framework based on personal observation and understanding of the site context

LDTA>>>
>>> Learning-Researching-Networking

401

MoFAGA



Group exercise and discussion and preparation for presentation

Activity 3: Brainstorming among group member

 Each participants can develop a conceptual plan along with solutions for the identified problems and issues. Brainstorm among themselves on each issue and problem

Activity 4: Finalize the conceptual plan along with other detailing

 Finalize the conceptual plan and other detailing by incorporating views by respecting views and ideas of each participants through intensive discussion and consensus building. Also, prepare final presentation materials.

LDTA>>>
>>> Learning-Researching-Networking

MoFAGA

Group exercise and discussion and preparation for presentation

Specific objectives

At the end of this session, the participants will [a] understand the major problems and issues associated with site;

[b] develop a framework for addressing those issues and problems by combining the information of the site and knowledge gained from previous various lectures from Day 1 and

[c] propose some key solutions along with recommendations.

LDTA>>>
>>> Learning-Researching-Networking

Group exercise and discussion and preparation for presentation

Activity 1: Critically review the information collected from site

 Familiarize the site context by mapping and writing various information collected during site visit over maps so that all information are available in a collective way for all participants in the group

Activity 2: Develop a framework based on site context and knowledge gained from lectures in previous days

 Each participant can develop a separate framework based on personal observation and understanding of the site context

LDTA>>>
>>> Learning-Researching-Networking

MoFAGA

P >>> +977 (1) -5522004, -5521051 F >>> ldta.org.np@gmail.com W>>> www.ldta.org.np LDTA>>> "An Autonomous, Professional, Client Centered, Gender Responsive National Institute of Excellence in the area of Local-Self Governance." Local Development Training Academy LEStablished by Local Development Training Academy Act, 2049) LDTA >>> #### संस्था अधिका अधिका के शिक्ष के शिक्ष

Group exercise and discussion and preparation for presentation

Activity 3: Brainstorming among group member

 Each participants can develop a conceptual plan along with solutions for the identified problems and issues. Brainstorm among themselves on each issue and problem

Activity 4: Finalize the conceptual plan along with other detailing

 Finalize the conceptual plan and other detailing by incorporating views by respecting views and ideas of each participants through intensive discussion and consensus building. Also, prepare final presentation materials.

LDTA>>>
>>> Learning-Researching-Networking

MoFAGA

Group presentation and discussion

Specific objectives

At the end of this session, the participants will [a] able to come out with solutions of various problems and issues identified in the given site;

[b] develop the capacity of working in a team; and

[c] able to understand others presentation and commenting on them.

LDTA>>>
>>> Learning-Researching-Networking

Group presentation and discussion

Activity 2: Encourage active participation of members of other groups in question-answer session

- Facilitate the question-answer session by encouraging some questions from other groups.
- Also make sure that members of other groups also attend the presentation.
- For that if necessary, submission can be taken before starting the presentation

LDTA>>>
>>> Learning-Researching-Networking

MoFAGA

Group presentation and discussion

Activity 3: Encourage each group by commenting on their presentation on various issues and problems

 Facilitate each presentation by quickly commenting on their strengths and weaknesses on various issues during presentation itself so that the participants can develop confidence level

LDTA>>>
>>> Learning-Researching-Networking

MoFAGA

Group presentation and discussion

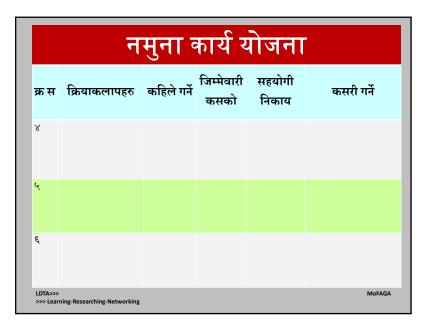
Activity 4: Make overall comments and review over all presentation


 Its always recommended to make overall comments over presentation at the end of all presentations by the facilitators


LDTA>>> 411 MoFAGA
>>> Learning-Researching-Networking





	नमुना कार्य योजना						
क्र स	क्रियाकलापहरु	कहिले गर्ने	जिम्मेवारी कसको	सहयोगी निकाय	कसरी गर्ने		
१							
2							
3							
LDTA>>> >>> Learn	ning-Researching-Networking				MoFAGA		











सहभागीका लागि अध्ययन सामग्री

Day 1: Urban design and city planning theories

Module: Introduction of urban design and its scope (D1M1)

Bridging the gap between Architecture and Urban (and City) planning: Emergence of Urban Design

Bijaya K. Shrestha, Ph.D. MUD. B. Arch.

Email: bkshrestha@hotmail.com

History of Architecture and Urban Planning

- Evolutionary process;
- Incremental basis; and
- Continuity of the past

Industrialization and development of new means of transportations and communications gave birth of modern architecture and town planning in the early of the last century.

Modern Architecture and Urban (and City) Planning

- Traditional pattern of development and buildings were replaced by totally new forms based on modern, rational and humanistic thinking;
- Internal function and structural requirement dictate the building form, ignoring the role of the building in defining cityscape and streetscape;
- New buildings do not respect the surrounding older buildings but isolates itself in terms of styles, construction technique and other detailing;

Numerous problems resulted

Modern city becomes:

- Architectural Zoo many distinct buildings but without coherent, visual and functional relations);
- Dead city streets mainly for vehicular traffic and buildings with blanks walls;
- Wastage of energy and resources living, working and shopping places are far away and not possible without cars;
- Public space as waste or no man's lands Spaces between buildings and other open spaces created for community are not functional and people do not use them;
- Social crime increases the built form and streetscape encourages such activities;
- Anti-urbanism and anti-humanism city or built form;

New Paradigm in Architecture and Urban Planning

Catalyst by:

- Deindustrialization, corporatization, globalization of economy and international investment;
- Change in economic base from manufacture to information and service oriented;
- Competition for city image, high quality urban space equipped with modern telecommunication systems;
- Development of public private partnership and negotiation in planning and urban development;

Emergency of Urban Design

Multiple definition of urban design:

- 'Designing cities without designing buildings' (*Jonathan Barnett*, 1982);
- Involves 'enabling but not authoring the built environment' (*Robert Shilbley*, 1982);
- To create built environment by 'policies, programs and guidelines rather than by blue prints that specify shape and location in details' (*Kevin Lynch*, 1982), etc.;
- 'Second order design' (R. Varkki George, 1997).

Wide scope of urban design:

- Ranging from product to process, from site level to city scale, from short term to long term.
- Dealt with quality of built environment and seeks to control changes in the nature as well as in the man-made environments:

Urban design – As a function of Architecture

- Involves preparation of different types of plans, site planning or project design as a 'product', i.e., Chandigarh by Le Corbusier;
- Involves forming and manipulating spaces;
- Focuses on visual and aesthetic principles and has a notion of spatial quality.

Urban design- An integral part of Urban (city) planning

- Considers social, environmental, and economic factors and the ways they are changing in urban system and then integrate inputs from diverse sources for functional, coherent and visually appealing built environment creation;
- Programs capital investment program, new town and housing program, downtown revitalization program, etc.;
- Policies broad statement of collective intent that influence specific decisions made individually or collectively, e.g., historic preservation, preservation of old neighborhood, etc.;
- Regulations and guidelines not mandatory but provides some options, e.g., guidelines for facade treatment or building bulk, etc.

Future prospect

- Plays crucial roles not only in virgin site to create 'urban future' but also in the existing built up area to influence the 'future';
- Quality of urban design depends on the process (design objectives, design principles and regulations and guidelines prepared to achieve them);
- The roots of urban design lie on architecture and city planning and its relation with them is growing faster and clearer;
- Urban design as a distinct discipline in urban development

Module: Livable city/smart city design and its major components (pedestrian friendly neighborhood, mixed use, etc.) (D1M2)

Creating smart, green and livable cities

https://stateofgreen.com/en/creating-smart-green-liveable-cities/

By 2030, six out of ten people will live in urban areas. City dwellers must contend with increased congestion, waste and water management issues as well as overcrowded, polluting transportation systems. All of this poses direct negative effects on citizens' physical health and wellbeing. This is the reason why the United Nations has chosen to focus specifically on sustainable cities and communities in their Sustainable Development Goal number 11 (SDG 11).

But how do we get there? The transition to sustainable cities depends on social, cultural, economic and climatic factors. In the fast-growing cities of developing economies, basic needs such as energy, water, and mobility should be met sustainably, while resources are managed effectively. In cities located in more developed economies, smart approaches are needed to ensure that cities are optimized for economic activity, energy consumption and environmental impact.

Regardless of a city's particular state of development, ensuring 'the good life' for urban citizens should be a guiding principle. To meet the challenges of urbanization, we need to take a holistic approach when developing urban areas and make the necessary investments.

However, if we can harness the might of cities to accelerate the transition to inclusive, safe, resilient and sustainable cities and communities, we can meet the SDG 11. In this way, there will be room for all of us to live and thrive in the cities of the future.

Urbanization is a powerful global trend

By 2030, six out of ten people will live in urban areas. This rapid expansion puts cities under massive pressure with increased CO2 emissions and climate change being the most urgent challenges. Today, cities account for 70 per cent of global C02 emissions. City dwellers must contend with increased congestion, waste— and water management issues as well as overcrowded, polluting transportation systems. All of this poses direct negative effects on citizens' physical health and wellbeing.

Cities house both some of the wealthiest and the poorest citizens on the globe. They display the challenges of environmental damage and economic inequalities we are seeing today. However, as the political, economic and technological power of cities grows, they can harness this to act as frontrunners in the green transition and drivers of the green economy – thereby contributing to the UN Sustainable Development Goals.

The transition to sustainable cities depends on social, cultural, economic and climatic factors. In the fast-growing cities of developing economies, basic needs such as energy, water and mobility should be met sustainably. At the same time, resources should be managed effectively. In cities located in more developed economies, smart approaches are needed to ensure that cities are optimized for economic activity, energy consumption and environmental impact.

Regardless of a city's particular state of development, ensuring 'the good life' for urban citizens should be a guiding principle. To meet the challenges of urbanization, we need to take a holistic approach when developing urban areas and make the necessary investments. However, if we can harness the might of cities to accelerate the transition to a greener future, we can secure healthy and livable cities with room for all of us to live and thrive.

A holistic approach to urban development

Urban water management, waste handling, electricity, heating and cooling, urban mobility, public and private buildings, climate adaptation, resiliency, green and blue areas and clean air are all vital elements to consider in developing livable cities of tomorrow. However, rather than thinking of these aspects independently, substantial economic and environmental gains can be made from adopting a more integrated and holistic approach to urban planning.

Designing sustainable environments should be a comprehensive process that balances social, cultural, environmental, economic and political aspects. When developing new projects, we must ask ourselves: What projects are considered most urgent by authorities, private actors and citizens respectively? How can we make this investment address more than one issue? What materials and structures should we use to ensure resilience, good duration, functionality, live ability and even aesthetics?

Spurring urban development through partnerships

To achieve the goal of holistic urban development, partnerships and interdisciplinary collaboration between various partners is required. Gaining support from citizens and the industry is key for success and compliance. This is an aspect that many fail to recognize when developing and implementing sustainable initiatives. Public-private partnerships and citizen involvement ensure diversification of risk and extend management responsibility while increasing ownership and commitment from the involved parties.

Danish cities, both big and small, have applied unique public-private partnership models for solving many of their challenges related to climate adaptation, energy efficiency, mobility and livability. Known as the Copenhagen model, it is characterized by the integration of design and engineering, relying on a close ongoing dialogue between the City and its private partners. This takes place from the initial phase of identifying issues to the inception of solutions, implementation as well as maintenance. Citizens and educational institutions are often engaged as well, forming Triple Helix (university-industry-government) and Quadruple Helix (university-industry-government-citizens) partnerships.

Green cities as drivers of economic growth

In the coming 30 years, a huge proportion of the world's GDP will be invested in cities. It is vital for the global green transition that these investments are in sustainable solutions. It is a common misperception that investments in sustainable solutions exceed the cost of traditional urban planning. In Denmark, we already have substantial proof that this is hardly the case. On the contrary, the implementation of green urban solutions offers strong business cases with short payback times and high return on investment (ROI).

Public-private partnerships encourage synergies and help foster innovation and far-reaching, integrated projects. For the industry, the partnership means more stable regulatory frameworks. For governments, the practices of the industry become more transparent and aligned with long-term political visions. In addition, experience shows that this funding model allows for rapid and more agile dissemination of sustainable solutions.

To be successful in furthering the green transition in Denmark, we are looking into global research and solutions for energy efficiency in buildings as well as solutions for a more circular economy. Our own research institutions are also working at full speed. We hope to engage in more dialogue to expand our knowledge and understanding of our own, as well as the global, green transition. We each hold insights and experiences that are valuable to others.

Connect. Inspire. Share. Think Denmark

Through State of Green, you can connect with the accumulated public and private Danish actors involved with urban sustainable development, including urban water management, waste handling, electricity, heating and cooling, urban mobility, buildings, urban planning, climate adaptation, resiliency and clean air. We recognize the unique financial, political, economic and geographic challenges cities are facing around the globe. However, we challenge you to present us with a situation, where our solutions are not applicable or translatable. Our goal is to help your city with holistic, sustainable solutions that enable green growth and livable conditions for a growing population. We look forward to hearing from you.

Module: Development control, planning norms and standards and building byelaws (D1M3)

Development Control Regulations (DCR)

Development Control Regulations are a set of rules that are planned to ensure the proper and effective development of a city, as well as the general welfare of the public. Regulation is necessary to ensure planned development. It depends on a "plan-led system" whereas development plans are made and the public is consulted.

It is a mechanism that controls the development and use of land. This involves the construction of new buildings, the extension of the existing ones, and the change of use of the building or land to another use. Developing new houses/industrial buildings/shops are important for supporting economic progress. At the same time, it is also necessary to protect or improve the quality of towns, villages, countryside, etc.

What are the motives of the Development Control Regulations (DCR)?

The motive of Development Control Regulations (DCR) is that any approved plan is implemented by individuals and by corporate or by public-sector developers and thus all new developments should adhere to the terms of the plan.

Why is Development Control Regulations necessary?

Development Control Regulations are a must for every growing city because the area immediately beyond the city limits is often a source of health risk to the city and generally under no strict control of the effective local authority.

What are the objectives of the Development Control Regulations?

- 1. To stop the unfavorable demand and misuse of land.
- 2. To assist private interest along with public interest in all phases of development.
- 3. Development control is legal in nature and the planning authority has the power to punish the defaulters.
- 4. To control and limit overcrowding on land.
- 5. To control the private development as per the required rules in connection to public safety, health, and convenience.

How many types of Development Controls Regulations are there?

- 1. Town and Country Planning Act
- 2. Building Bye-laws
- 3. Land Acquisition Act
- 4. Zoning Regulations
- 5. Slum Clearance Act
- 6. Periphery Control Act

How is Zoning Regulations dealt with?

- 1. Allotment of land for special purposes.
- 2. Limitation on the use, construction, and height of the building.

What are the key objectives of Zoning?

- 1. Zoning proves to be a useful means for making any town planning scheme effective and successful.
- 2. Zoning supports proper coordination of various public amenities such as road, electricity, drainage, water connection, transport facilities, etc.
- 3. Rezoning for better uses of land by amending their zoning laws can be possible.
- 4. The town planner gets enough opportunity for designing the future growth and development of the town.

Where is building Bye-laws applicable?

- 1. New construction
- 2. Additions and modification to buildings
- 3. The need for open space

What are the objectives of building Bye-laws?

- 1. The building bye-laws stop reckless development without any similarity to the development of the area as a whole.
- 2. To give open spaces, noise, air breeze, smoke, and manage safety against fire, etc.
- 3. To control land development keeping in mind the bye-laws.
- 4. It becomes more accessible to pre-plan the building activities and provisions of bye-laws, give directions to the designing architect or engineer.

Day 2: Domestic and international case study analysis

Module: Successful urban design projects international case studies (D2M1)

Urban Waterfront Development Patterns - Water as a structuring element of urbanity -

Dr. Bijaya K. Shrestha and Ar. Sushmita Shrestha

Abstract

Critical comparative review of the three ongoing mega urban waterfront projects namely Battery Park City in New York, Minato Mirai 21 in Yokohama and Central Wan Chai Reclamation Project in Hong Kong reveals that water has not only dictated the master layout plan and land use provision but has also influenced the building form and landscape detailing. Though the track of development history, planning and implementation system differ in each case, nonetheless, they have many commonalities in terms of formulating urban design guidelines, adopting flexible development control, fulfilling the developers' needs and adjusting the market conditions during the construction phase. Numerous lessons learned from these cases have worldwide implications on planning theory, education and practice thereby presenting a new dimension in urban development.

Keywords

Waterfronts; master layout plan; design guidelines; implementing agency; urbanity; public realm.

Overview Of Waterfront Development Trend And Study Objectives

Technological advancement in maritime industry, socio-economic modernization of city and strict environmental regulations including public's concern for health and quality of life all have caused the shift of port activities into new peripheral areas, away from the city centers (Hoyle et al, 1988). Redevelopment of such sites was delayed due to political debate over controlling the waterfront lands, environmental pollution of the sites and existence of deteriorated industrial infrastructure. However, globalization of economy and international investment (Harrison and Bluestone, 1988), corporatization of cities (Harvey, 2001), restructuring of capital (Beauregard, 1991) has made these abandoned waterfront sites favorable places for new development with water enhanced land use for the postindustrial society (Olds, 1995). Similar developments in planning, land use, and cultural life are evident in the revitalized waterfronts in many port cities (Sieber, 1990). They have been marked by an international style in architecture and urban design as an icon of 'landscape of power.' Though this post-industrial transformation seems uniform, unrelenting, and clear cut throughout the world with convergence of development policies, it is in fact, not. As broader issues of waterfront change, local site context, city's track of development history including socio-cultural differences vary, numerous revitalization projects driven by private capital and worldwide market economy in the early phase (during the 1960's and '70's) have been facing many problems by the late 1990's. Local municipalities are facing financial problems due to cut-back of funds from the central government, and at the same time, trying to create business environment to attract world class financial actors through tax cut and enacting developers' friendly policy. Thus, waterfront transformation is a complex phenomenon, possessing many challenges as well as opportunities. Against such background, this paper aims to conduct a comparative analysis of three prominent ongoing waterfront redevelopment projects namely Battery Park City (BPC) in New York, Minato Mirai 21 (MM21) in Yokohama and Central Wan Chai Reclamation Project (CWRP) in Hong Kong, focusing the role of water in shaping the built form in planning stage and analyzing the adjustment in legal and institutional framework during the project implementation phase. It has threefold objectives. First, it presents a brief project background of each case and then checks the role of water in structuring the master layout plan and built form at three levels: morphological, street level and skyline analysis. Second, it compares and contrasts the legal and institutional framework and identifies the adjustment done during the implementation process. Finally, it draws a conclusion and suggests some key recommendations for future waterfront development.

Case Study Project Background

All the three selected waterfront redevelopment projects are located adjacent to central business district of post-industrial cities with comparable population and economic development. Planned on the reclaimed lands, they have similar land use programs: mixed use with significant open spaces and office, retail, hotels, etc. (Table 1). However, they have different track of development history and each city has somewhat different planning and development system with variation on socio-cultural and political dimensions. Also, they are implemented by public agencies with different mandate, institutional arrangement and implementing approach.

Table 1: Comparison of case study project background

Project	Total area (ha)	Commercial, office, (ha)	Road & railway (ha)	Park & open space (ha)	Port facility (ha)	Develop. period (yr.)	Budget
BPC	37.4 (100%)	18.9 (51.0%)	7.2 (19.0%)	11.3 (30.0%)	-	1979 -	\$ 4 billion
MM 21	186.0 (100%)	87.0 (46.8%)	42.0 (22.6%)	46.0 (24.7%)	11.0 (1.4%)	1983-2000	2 trillion Yen (1983 based)
CWRP	122.7 (100%) (3 cells)	37.9 (30.8%)	54.1 (44.2%)	29.0 (23.6%)	1.7 water basin (1.4%)	1993- 2011	HK\$ 18,500 million (mid 1988 based)

Source: BPCA, 1979; Yokohama MM 21, 1997; Maunsell, 1993

Comparative Analysis Of Master Layout Plan

Morphological analysis

Water having visual, emotional and real estate value makes waterfront unique in their potential to provide economic development, public enjoyment and civic identity. Waterfront being an interface between land (urban city) and water (natural element), production, consumption and exchange processes occur at high intensity. The ephemeral quality of water such as buoyancy, waves, currents, rides and light offers a new dimension on urban space, which affects the spirit, energy and expressiveness of people. Such multiple roles of water have been acknowledged and applied in shaping the built form of the selected waterfront projects in different way (Figure 1).

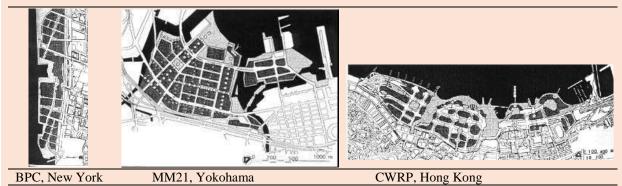


Figure 1: Comparison of Master Layout Plan of waterfront development project

Many waterfront sites in the Lower Manhattan are still dominated by highway and industrial uses whereas others had remained as 'waste land' or 'no man's land' for decades before their redevelopment. However, waterfront changes in Yokohama and Hong Kong are taking place on a systematic basis by shifting the port functions to a new peripheral location and replacing the earlier industrial sites by new urban functions thereby creating two new waterfront frontiers simultaneously. The general practice of extending the existing 'grid iron street' pattern towards the sea and filling up of spaces between the earlier

finger piers has created straight water's edges in New York. This is not the case in Yokohama, where new land is reclaimed in the form of island to limit the expansion of the growth from the surrounding areas. In Hong Kong, successive land reclamations has produced 'layering effect,' with each wave of reclamation generating a distinct urban block and street pattern demonstrating the socio-economic reality and political power of that time. Despite differences in shape of the reclaimed land, the master layout plan of the case study projects has many similarities especially related to water. First, the entire water's edges are dedicated for the diverse public uses ranging from passive parks and promenades to active eating, shopping and recreation facilities. Second, water's edges are modified not only to enhance visual and aesthetical values but also to experience the water by creating inner water body and irregular shoreline configuration. For instance, the earlier shoreline in MM 21 has been rectified to capture the view of 'Bay Bridge' as well as to relate with the entire shoreline encircling Tokyo Bay. Third and last, public access to water's edges is given higher priority in all three cases. Urban blocks at BPC match with the surrounding existing areas whereas they do not in the remaining two cases: four times bigger at MM 21 and two and half times larger at CWRP (Figure 2). Similar proportion holds good for number of buildings within an urban block. Moreover, the 'court type' of building layout at BPC has many advantages against the configuration of 'building on the plot' at MM 21. It accommodates higher density, creates many street fronts and forms a vehicle free community space in the form of courtyard. The traditional practice of building 'tower on podium' connecting to the surrounding towers through sky bridges has also been continued at CWRP in Hong Kong.

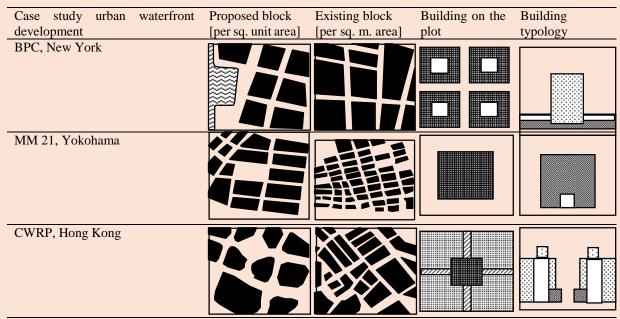


Figure 2: Comparative study of urban fabric and building layout on the plot

Street level analysis

Streets and public open spaces [public realm] have been emphasized in each case with different design strategy (Figure 3). First, the concept of street design at BPC was to keep them simple, short and pedestrian friendly by linking to waterfront promenade and greenery park system whereas the streets at MM 21 and CWRP have a singular function of carrying vehicular traffic only. Pedestrians are separated from the vehicular street either by developing a separate pedestrian path at MM 21 or by creating a pedestrian network at podium level through 'inner pedestrian malls' and enclosed overheard bridges at CWRP. Second, numerous urban design criteria such as positioning a landmark at the end of the cul-desac, regulating the buildings on both sides of the streets in terms of architectural design and detailing, building height and materials and keeping ground floor of buildings on both sides for retail and other

public related activities have been applied to make street lively and vibrant as well as to attract people towards the water's edges at BPC. Such quality can not be achieved in the street of MM 21 due to variation in building setback and height, blanks walls along the street façade and absence of activity nodes at street junctions. However, in both the Asian cases, many public activities such as stage performance, exhibition and socialization that used to take place in outdoor open spaces at BPC often occur inside the shopping mall in an enclosed environment. Private developers get tax cut, floor area ratio bonus and other facilities for allowing some of their spaces for public uses whereas the private security guard and surveillance cameras installed in various locations dilute free pedestrian movement. Casual walkers other than customers find it psychologically inconvenient in using such spaces. In addition to the major pedestrian network at podium level the proposed master plan of CWRP has also emphasized the street level pedestrian movement by regulating land use (ground floor) and building façades through urban design guidelines. Third, there are wide promenades along the water's edges with different design detailing. Wooden benches, street lamps along with plantation derived from the existing New York typology coupled with keeping of public art at strategic locations have made the open spaces and promenades lively and active. Despite locating public art at different locations, promenades and open spaces except few are not actively used at MM 21 and CWRP not only due to lack of landscaping and street furniture but also because of engagement of majority of pedestrians inside the shopping malls.

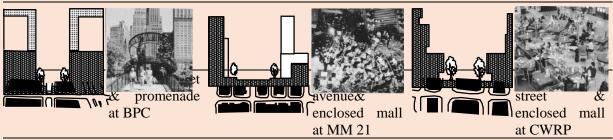
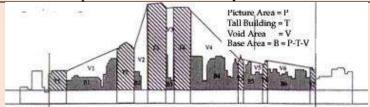


Figure 3: Comparative study of street and open space typology in the case study waterfronts

Skyline analysis

A skyline can be seen as 'figure ground' based on 'gestalt laws of visual organization.' The selected material for skyline analysis of the urban scene (existing and new development) consists of panoramic view photographs from prominent locations, postcards and other visual materials collected from various sources. Each photo is demarcated into picture area with skyline contour on the upper side and a datum line on the bottom, which forms different pockets of base (B), void (V) and tall building (T) areas (Table 2). The values of each pocket is calculated on a 'unit area' basis and added up at the end to find out the total value of T, V, and B. Adding up of all these values gives the total picture area (P). Finally, values of T/P, V/P and B/P are calculated for each photo to get the 'unitless' figure, which describes the character of skyline (Table 2). Such calculation is carried out for each case at two levels [for the existing areas and the proposed development] in longitudinal and transverse directions. As the surrounding area of MM 21 is low rise residential areas, only skyline analysis for the proposed new development is performed to compare with the other two cases. As the differences between the values of T/P, V/P and B/P for the existing and new skyline (longitudinal and transverse sections) is very small and the tall building area is larger compared to the void area and base area, the new development at BPC does not destroy the earlier skyline character. However, the smaller value of T/P but larger figure of V/P compared to corresponding values for the existing skyline at CWRP (both directions) means the new construction will change the earlier character with domination of bulky buildings and isolated tall structures. The new skyline at MM 21 will also have similar skyline characters as that of CWRP at longitudinal direction but the effect of tall buildings in descending order towards the water's edge will be clearly visible across the transverse section. The cross national comparison reveals that the effect of tall building will be clearly visible at BPC and MM 21 due to large T/P value but will be least experienced at CWRP due to low T/P value.

Table 2: Comparison of old and new skyline characters in the case study waterfront



	BPC, No	ew York		MM 21,	Yokohama	a	CWRP,	Hong Kon	g
Long.	Exist.	New	Differ.	Exist.	New	Differ.	Exist.	New	Differ.
T/P	0.545	0.582	0.037	-	0.412	-	0.435	0.206	0.229
V/P	0.244	0.241	0.003	-	0.237	-	0.281	0.434	0.153
B/P	0.210	0.195	0.015	-	0.350	-	0.288	0.295	0.007
Trans.									
T/P	0.447	0.573	0.126	-	0.628	-	0.454	0.211	0.243
V/P	0.319	0.212	0.107	-	0.290	-	0.330	0.355	0.025
B/P	0.233	0.215	0.018	-	0.081	-	0.216	0.434	0.218

Note: P- Picture area, T-Tall building area, V-Void area and B-Base area [B=P-T-V]

Comparative Analysis Of Legal And Institutional Framework

As the project realization background, development coalition and planning system differs in each city, it is interesting to investigate how waterfront projects having similar goals and objectives are implemented under different legal and institutional framework. Numerous adjustments have been carried out during the construction phase in each case. First, the political controversy over development plan and control over waterfront development has created an environment of 'non-cooperation' among development coalitions at BPC. Both MM 21 and CWRP projects being a part of the comprehensive city restructuring programs were realized based on the series of studies over a long period. This coupled with political and financial support from different concerned agencies have resulted in smooth 'start up.' For instance, Kanazawa prefecture (for construction of public facilities), Housing and Urban Development Corporation (for land readjustment, road and residential area development), 'Private Sector' (for construction of office, commercial and cultural facilities) and Yokohama MM 21 Corporation as a 'Third Sector' (for survey, public relation promotion, coordination and development of community) have been engaging for the development of waterfront site in MM 21. Moreover, it took more than six years for approval of 1969 master development plan of BPC whereas despite huge development site and complex nature of the projects, the master plans of MM 21 and CWRP were approved within four years (Table 3). Second, urban design guidelines for master planning and building regulation and simplified mechanism for plan approval have been adopted instead of rigid development control in all three cases. Nothing was constructed at the site for a decade even after approval of 1969 plan at BPC due to monolithic mega structure development plan, sky rocketing cost for public infrastructure construction and tedious planning approval process from the City Commission (approval needed from about fifteen agencies). A new master plan based on the historical precinct of New York's basic pattern of development - street and block system, building forms, density, mixed land use and efficient transportation system (BPCA, 1979) replaced the earlier rigid plan in 1979. Prepared under the consensus between the State and the City, this new plan was approved in less than two years.

Table 3: Comparative study of master plan approval - time take and agency

Project	Initiation	Approval	Time taken	No. of approval level
BPC 1969 Master	New York City	Battery Park City (Oct	6.5 yr.	2 (State/City)
Development	(April 1963)	1969)		·
Plan				_

BPC	1979 Master	UDC take over	BPCA & N	IYC 1.5 yr.	2 (State/City)
Plan		BPCA (Jan 1979)	agreement (.	lune	
			1980)		
MM	21	Yokohama City	City & other ager	cies 4 yr.	3 (Central/ Prefecture/
		1979.	[Nov. 1983]	(18 yr for study)	City)
CWI	RP	Hong Kong govt.	Hong K	ong 4 yr. (10 yr.	1+1 (Hong Kong &
		in 1989	government (1993	feasibility study)	China (for airport core))

Replacement of the earlier complicated 'Master Lease' and 'Special Zoning District' by simple mapping and zoning classification together with use of five major steps [master plan, street mapping, zoning text, provision of infrastructure and design guidelines] as a development control has significantly helped the smooth implementation of the new master plan at BPC. The Battery Park City Authority has prepared detail urban design guidelines for each neighborhood and architectural detailing of each building within the City's planning framework to reinforce street map and zoning text, to help developers in bidding process and to the authority's own design review process. As the authority has received the street mapping and planning permit in advance from the City Commission for the office and residential construction (except for north neighborhood development), the developers simply need to follow the guidelines and get the building permit from the City (Table 4).

Table 4: Comparative study of development approval required outside the agency

Project	Implementing agency	Permission required	Permission required outside the agency
BPC (1969 master	Battery Park City Authority	(a) Special district zoning, (b) Permanent architectural board, (c) Community board	
developmentplan)		review, and (d) Board of estimate review	
BPC (1979	Battery Park City	(a) BPCA reviews design, (b) ULURP	0 2
master plan)	Authority (under	zoning review; and (c) Community board	for North
	UDC)	review (for north neighborhood only)	neighborhood only
MM 21	Public sector and	(a) Town development council reviews the	0 2
	Third Sector	design, (b) City planning council and	for specific block only
	(Yokohama MM 21	Prefecture council (for specific block only)	•
	Corporation)		
CWRP	TDD & other	(a) Town planning board, (b) Land agency	1
	government	(for lease agreement)	
	departments		

[Note: ULURP - Uniform Land Use Review Process, TDD -Territory Development Department]

In the case of MM 21 too, for the first time, the development coalition (public, private and land owners and third sector) has reached to an agreement (Town Development Agreement) regarding the basic theme of the development and some policies for project implementation (Yokohama MM 21, 1995). The Town Development Council comprising of twenty five members [including all land owners] comprises of many planning and design elements ranging from the theme of the development to the detailing of pedestrian network, setback of the structure, skyline, signage and so on. For super-blocks and other large scale development, the council forwards the application to the City Council and Prefecture government. As numerous planning parameters such as floor area ratio, site coverage, land use and other development detailing are incorporated in the land lease condition and are fixed at the time of lease agreement in Hong Kong, urban design guidelines and site specific requirements have been prepared to achieve the quality development at CWRP. Thus, simplified development approval mechanism not requiring permission from outside of the implementing agency in case of BPC, based on Town Development Agreement at MM 21 and pre negotiation during lease agreement at CWRP has not only increased developers' confidence but also minimized the time required for planning and building permit thereby encouraging developers for higher price bidding and quick construction work. Third, despite differences in scale,

shape and initiation of the project, all the implementing agencies have used similar type of strategy during implementation phase with some variations. In the case of BPC, the negative 'image' of the site was changed by taking the site out of the lease from the City as well as by constructing high quality infrastructures and public amenities in the early phase to attract private developers. Moreover, the completion of World Financial Centre with opening of offices by many renowned private sectors has further strengthened the quality of the waterfront site. In both Asian cases, the regional transportation network linking various centers to waterfront sites have been constructed in the initial phase to encourage decentralization of business activities form city centers. They have also constructed high quality infrastructures and public facilities including office spaces in the subsequent phases to build a new 'icon' of the site: Landmark building at MM 21 and Hong Kong financial center at CWRP (the tallest buildings in both cities). To ensure the quality, BPCA has used two stages for developer selection: financial criteria and limited design competition. It has adjusted its working schedule based on local real estate market cycle by investing on public infrastructure during the recession period. Only for the construction of prestigious buildings, limited competition was carried out at MM 21 and CWRP; otherwise single stage for developer selection is the general practice. Fourth and last, absence of public consultation in the early phase and emphasis on road and infrastructure development even on the waterfront sites, on the one hand, and increasing awareness on democracy and sense of ownership among the people of Hong Kong specially after handover of the State to China in 1997, on the other hand, have intensified the concern on local community's over the massive land reclamation in the Victoria Harbor. Despite the existence of wide-ranging urban design principles in government planning guidelines, implementation is weak due to the historical reasons of land use planning serving mainly utility purposes, and thereby driven by the needs of government departments rather than for the enjoyment of the community. After prolonged litigation by Hong Kong's Society for the Protection of the Harbor, the Special Administrative Region's highest court in 2004 issued a landmark ruling, forcing the government to redraw the plan for its CWRP (part III) and setting tight restrictions on how further harbor land can be reclaimed. As per court ruling, land reclamation in the part III of CWRP has been reduced and incorporated into the approved Central District (Extension) Outline Zoning Plan (Planning Department, 2006). Also, the Planning Department released an illustrative design concept for the new harbor front together with drawings, pamphlets, and a physical model in May 2006. In the meantime, the Harbourfront Enhancement Committee (HEC) has completed a public participatory program called 'Central Harbour front and Me' (CDarM) to consolidate public views on new waterfront development.

Conclusions And Recommendations For Future Waterfronts

Redevelopment of mega urban waterfront projects, adjacent to the city center is a new global phenomenon. Because of presence of water, such development is complex and possesses both challenges and opportunities, which are best illustrated by the three ongoing prominent waterfront development namely Battery Park City in New York, Minato Mirai 21 in Yokohama and Central Wan Chai Reclamation Project in Hong Kong. Though the multiple attributes of water has been recognized and used in structuring the built form in the master layout plans, numerous adjustments in legal and institutional framework have been carried out during the implementation of the project. Critical comparative analysis of these cases up to present stage reveals that the success lies at two levels. At broader aspect, comprehensive study of the project feasibility, consensus and cooperation among the development partners including public consultation from the initial phase of the project is essential. At the local context, master layout plan that not only fits into the site context but also suits for incremental construction with integration of urban function and water, formulation of urban design guidelines and architectural detailing, adaptation of flexible development control system (to be adjustable over a long run of implementation) and strategy of fulfilling the developers' needs and adjusting the market conditions all lead towards the success of waterfront implementation. Lessons learned from these cases have worldwide implications on urban design theory, education and practice. The following key recommendations are suggested for future waterfront change:

- [a] Use water as a structuring element for urbanity by exploiting its multiple attributes in master layout plan and building design;
- [b] Dedicate water's edge for public enjoyment and recreation through diverse design criteria and provide direct public access (physical, visual and psychological) towards those amenities;
- [c] Develop urban design guidelines (to address present needs to respond site context) and implement them through adopting flexible and simple development control mechanism keeping rooms for negotiation, suggestion and incentives;
- [d] Build the capacity of implementing agency not only for maintaining cooperation and coordination among development partners but also for balancing the public goals and private money during the implementation phase.

Key References

Battery Park City Authority (BPCA). (1979). *Memorandum of Understanding between NYS, NYC, UDC, and BPCA*, November 8.

Harrison, B. and Bluestone, B. (1988). The Great U-turn. Basic Books, New York.

Beauregard, R.A. (1991). Capital Restructuring and the New Built Environment of Global Cities: New York and Los Angeles. *International Journal of Urban and Regional Research*. vol. 15, no. 1, 90-105. Harvey D. (2001). *The Urbanisation of Capital*. Johns Hopkins University Press, Baltimore, MD.

Hoyle, B.S., et a., (1988). Revitalizing the Waterfront: International Dimensions of Dockland Redevelopment. Belhevan Press.

Maunsell Consultants Asia Ltd with Urbis Travers Morgan Ltd. (1993). *Central Wan Chai Reclamation - Development and Urban Design Parameters*, Hong Kong.

Olds, K. (1995). Globalization and the Production of New Urban Spaces: Pacific Rim Mega projects in the late 20th Century. *Environment and Planning A*. vol. 27, no. 11, 1713-1743.

Planning Department. (2006). Harbour-front Enhancement Committee: Refinement of the Urban Design Framework for the Central Reclamation and Preparation of Planning/Design Briefs for Key Development Sites, discussion paper no. 14/2006.

Sieber, R.T. (1990). Waterfront Revitalisation in Post-industrial Port Cities of North America. *City and Society, Journal of the Society for Urban Anthropology*, vol. 4, no.1, 120-135.

Yokohama Minato Mirai 21 Corporation. (1995). *Yokohama Minato Mirai 21: Basic Agreement on Town Development under Minato Mirai 21*, Minato Mirai 21 Town Development Council.

Yokohama Minato Mirai 21. (1997). Yokohama Minato Mirai 21: Overview of Minato Mirai 21. Planning and Individual operation.

Land Pooling System in the Kathmandu Valley

- Need of Urban Design & Conservation Approach -

Bijaya K. Shrestha, Ph. D.

Abstract

Instead of integrating land plotting and building component at site level and linking project site to fulfil the planning goals of urban development at city level as the cases of Japan and South Korea, the present practise of land pooling system in the Kathmandu Valley is limited to small scale land development with formation of residential plots, successful only in financing basic infrastructure but failure in achieving lively urban environment. Absence of Master Plan and Development Control for the Kathmandu Valley, lack of planning standards and guidelines for land subdivision and infrastructure provision, poor technical and managerial capabilities of the implementing agencies namely Kathmandu Valley Town Development Committee and Municipalities including lack of alternative mechanism in financing the development cost other than contribution from the benefited landowners all have constrained the effectiveness of land pooling system. To reverse this trend, an urban design and conservation approach in preparation of master layout plan and formulation of site specific design guidelines for building construction and infrastructure provision incorporating the surrounding existing areas of the project site as well as linking land pooling program to city development goals is essential. Moreover, the strengthening of the implementing agencies, networking among the concerned line agencies for provision of physical infrastructure and social and emergency amenities, and identification of alternative financing mechanism together with involvement of private sectors based on the scale, size, location and nature of the project are also recommended.

Key Words: Land pooling, Kathmandu Valley, Infrastructure provision, Urban environment, Master plan, etc.

Contextual Study and Objectives of the Study

Land Pooling (LP) also known as urban land readjustment, land consolidation, land regroupment, land reform and land reordering comprises of land management and infrastructure allocation (and improvement) through assembling the groups of land parcels for unified planning, modifying them in terms of shape, location, size with selling some of the new reserved plots to recover the cost of redistribution and then finally returning the remaining serviced plots back to the land owners. Characterised by self-financing, land owners friendly (Doebele, 1982), minimum conflict (Yomralioglu, 1993), new dimension in public-private partnership, this system as a two tier urban development technique has been successfully implemented in Japan, South Korea, Taiwan and Australia (Archer, 1997). In the Kathmandu Valley too, this program has been implementing since 1988 to create serviced housing plots and to develop open spaces and community facilities. Nearly a dozen of land pooling projects has been implemented in the Valley alone and many others are on the pipelines (DUDBC, 2003). However, their critical review particularly from urban development perspective is yet to be done. And this paper aims to fulfil that gap with threefold objectives. First, it reviews the key features of land readjustment techniques practised in Japan and Korea. Second, it compares these international case studies with the existing land pooling system of the Kathmandu Valley and then identifies its numerous weaknesses. Finally, it proposes some key strategy to improve the existing practice in the Valley as well as to provide policy guidelines for future land pooling projects.

Land Readjustment in Japan and South Korea

Japanese Land Readjustment (LR) as bottom-up style of planning and city building (Sorensen, 2002), initially limited to agricultural land consolidation and irrigation improvement projects (Latz, 1989) was made widespread use for peripheral city expansion, post disaster construction and new town and industrial development after enactment of new 'Land Readjustment Act' in 1954. Numerous factors help to synchronise the land development and infrastructure provision of LP areas with the urban planning at city level. First, the implementing agency and mechanism of execution is determined based on the nature

and scope of the LR project. For instance, private sector is generally limited to small scale new land development located in suburban areas whereas pubic agencies are involved on large scale projects. However, administrative bodies including local government can also perform nationally important projects (Miyazawa, 1982). Second, consensus among all landowners, lease holders including project affected persons is essential in individually initiated projects. However, such consensus is not required for projects that have city wide impact. Third, public exhibition of the project plan and detailing and ultimate review of them either by the Governor of the Prefecture or the Minister of Construction is compulsory for all types of LR projects, irrespective of project initiators. Fourth, those government implemented projects having city wide impact are largely covered by public finance through central and local grants besides sharing by the benefited land owners. Fifth, the municipal government staffs are involved in different ways in the projects initiated by individual and Association not only to strengthen the managerial and technical capability of private sector but also to frame those projects within the city development plan. Finally, scientific method is used in replotting the area and in calculating the contribution ratio by considering the 'evaluation method' of land value or the 'areal method' of combination of both (Hayashi, 1982).

Initiated by the colonial government after the enactment of Colonial City Planning Law in 1934, the Land Readjustment (LR) scheme in South Korea has been extensively implemented as an ideal tool for urban development since 1937. It has numerous distinct features, differs from the techniques used in other Asian countries. First, the land readjustment programs have been used to fulfil the goals of urban development in different time periods. Whereas the reshaping of the plots and realigning of the circulation system in order to reconcile the peripheral areas with the existing old settlement has been the primary concern in the land readjustment programs up until the end of the 1950s, the focus of the later programs in the late 1960s and 1970s shifted to provide housing and urban services for both the existing residents and the new arrivals (Lee, 2002). Second, land readjustment program has been primarily used as a tool for financing the installation of infrastructure network and providing lands for housing. No fund is channelled down by the central government even for the major projects. Third, though landowners and other private bodies are eligible for the project initiation, most of the projects both in large cities and in smaller towns have been executed by the public bodies, namely local municipalities. Land readjustment techniques in Korea after the enactment of the 'Residential Land Development Promotion Act 1980' became more refined and comprehensive in regulating the urban growth. The changes can be perceived at least in three different aspects. First, this act shifted the overall responsibility of land development from local to central government and provided the latter especially the Ministry of Construction, wider and more direct supervision over the relevant activities of the municipal governments. Second, new land readjustment projects have also provided non-residential urban functions and community facilities to create a truly comprehensive urban environment against the earlier practice of producing lots for mainly middle income housing acting as a mere dormitory section of the city. Third and last, land readjustment programs initiated by the central government are not only bigger in size and scale but also include the housing for low income family through cross-subsidy schemes.

Land Pooling System in the Kathmandu Valley

The land pooling system of the Kathmandu Valley under the Town Development Act 1988 can be broadly categorized into three stages. First, the project site is decided either by the planning agency based on the feasibility study or by the landowners and tenants themselves (at least consensus of 75% of total numbers) by requesting to the government agency. After approval from the public agency, 'Users Committee' comprising of the stakeholders and the 'Project Management Committee' consisting of experts and local officials are formed (Joshi, et. al, 2000). New construction on the site is controlled through an enforcement of moratorium. Also, a Land Management Subcommittee (LMSC) is formed to review the project's progress, approve the project's annual budget and resolve the land related disputes. In the second phase, after implementing arrangement and project office establishment, land records and cadastral maps of the project site are collected. Contribution ratio and quality of infrastructure provision

are also decided. Minimum developable plot size allowed is not be less than 80 sq. m. whereas the minimum street front is generally kept 6m with plot depth of two and half times the width of the plot. This scheme is to be supervised by the Project Management Committee and needs government's approval before implementation. The last stage is sending of the final re-plotting map to the survey office for preparation of new cadastral map and of delivering the new land owners' certificate. For the operation and continuous maintenance, the ownership of the open space, park and playground including community structures are transferred to the users committee whereas the infrastructure such as road, drainage, electricity, drinking water and so on are handed over to the concerned line agencies of the government.

Weaknesses in the Existing Land Pooling System in the Kathmandu Valley

Eleven completed land pooling projects in the Kathmandu Valley have produced 239.55 hectares of serviced land with 7184 plots benefiting 5980 landowners and developing urban infrastructure without public fund. Another fourteen projects are on the pipelines aiming to produce 67,980 number of plots (without plots of the Manahari, Madhyapur Thimi, Bhaktapur) on 1484.5 hectare of lands (DUDBC, 2003). However, the existing land pooling system of the Kathmandu Valley after relating with international case studies of Japan and South Korea has numerous weaknesses, which can be analysed at two levels: land development and infrastructure provision and master layout plan and construction of buildings.

Land development and infrastructure provision

First, the land and plot developed through land pooling system so far is insignificant to fulfil the housing demand of the Valley (need of 3,273 hac land and 1,96,376 dwelling units by 2011 assuming the household size of 5 with gross density of 300 pph) and to address the present trend of rapid urbanisation (with 6% annual population growth in Kathmandu). The average annual building permits issued by the Kathmandu Metropolitan City (KMC) alone was 3619 (permit record 1999 to 2001), whereas the government sector produced just 8095 (7184 from land pooling and 911 from site and services) housing plots in the last two and half decades (1977-2003). In the period of 27 years (1976-2003), Nepal was able to produce just 280.35 hac of serviced land from 15 projects, whereas Japan developed 3,82,035 hac of land (11,234 projects) in the period of 46 years (1954-2000) and South Korea produced about 43,580 hac (397 projects) in the period of 50 years (1934-84) (Table 1).

Table 1. Comparative study of area developed through land pooling system in different countries

Country	Period	Year	Land developed (hac)	Land developed per	Remarks
				year (hac)	
Japan	1954-2000	46	3,82,035 (11,234 projects)	8305.10	800 X N
South Korea	1934 - 1984	50	43,580 (397 projects)	871.61	84 X N
Nepal	1976-2003	27	280.35 (15 projects) 239.55	10.38	1 N
(Kathmandu Valley)	(1988-2003)	(15)	(11 projects)	(15.97)	

Second, only those participating land owners benefited from the projects as the land prices increased from 300% to 600% (Karki, 2004). In many occasions, such developed lands are resold many times just to gain the profit in transaction. Third, designation of the project area for commercial use, residential precinct, open space, and so on in the new layout plan carries a different value per square meter land. The present method of calculating the contribution ratio does not address such complicated issues in providing equity to all landowners. Finally, need of land owners' consensus in the project from concept to completion means quality and quantity of the physical infrastructure, contribution ratio and other decisions are influenced by landowners rather than actual need basis. For instance, landowners in the 'Bagmati Corridor' Project were ready to participate in the program only after agreeing on the cancellation of the open space allocation in the layout plan. For public utilities such as electricity, telephone line and so on, the project area needs to be depended on government's line agencies.

Master layout plan and construction of building – urban environment

As land pooling projects basically focus on land development and physical infrastructure provision, its integration with urban development through layout plan preparation and building regulation is weak in the context of Kathmandu Valley. The reasons are numerous. First, land pooling projects are limited to conversion of irregular plots into regular one with provision of vehicular access to each plot. Layout of street network and urban block with provision of open spaces is carried out on the basis of trade-off between the local landowners and project staffs (Table 2). The need to maintain self-sufficiency in the project financing combined with the pressures from the land owners for maximum return have significantly reduced the area allocation for open spaces and road network including provision of public facilities.

Table 2. Land use allocation in the land pooling areas

S.	Project name	Project	Road	Open	Selling plots or	Land	Serviced plots
No.		area (ha)	(%)	spaces	Reserve plots	contribution	to be returned
				(%)	(%)	(%)	(%)
1	Sainbu	24.57	22.8	12.9	20.3	56	44
_ 2	Dallu	20	25	7	8	40	60
3	Kamal	7.32	21.5	4.2	6.8	32.5	67.5
	Vinayak						
4	Gongabu	14.33	17.5	5.2	6.9	29.6	70.4
5	Nayabazar	40	22	4	4	30	70
6	Liwali	33.45	23.6	2.8	7.1	33.5	66.5
7	Gopikrishna	10.88	22.7	3.8	7	33.5	66.45
8	Sinamangal	35.97	20.3	5.3	7	32.6	67.4
9	Sinchitar	27.5	18.8	3.4	10	32.2	67.8
10	Lubhu	13.5	17.9	4.4	9	31.3	68.7
11	Bagmai	9.8	19	0	2.7	21.7	78.3
	Corridor						

Source: (KVTDC, 1999; DUDBC, 2003)

Second, these projects have neglected the social aspects of urban life and thus failed to improve the community environment as a whole. Lack of socio-religious activities, retail outlets including other facilities needed for daily life have created inconvenient and monotonous life in the housing estates, developed through LP technique. In many cases, the residential buildings have been converted on ad hoc basis into elementary school, health care centre and other public facilities as per market demand thereby creating new set of problems of street congestion, poor streetscape and above all intensification of earthquake vulnerability. Third, absence of master plan at city (and Valley) level and lack of planning standard and guidelines has dramatically reduced the effectiveness of LP projects right from the site selection to the detail layout plan and land use allocation. Moreover, it is not suitable as a method for planning the overall development of the city at present. Fourth, the inclusion of urban poor and homeless families is not possible in the present LP scheme of the Kathmandu Valley due to lack of public fund and landowners' eagerness to get maximum serviced lands. In fact, the major beneficiaries are land owners having larger plots who will be least interested to contribute more lands for low income public housing. Fifth, almost all the land pooling projects were delayed by many years except the case of 'Libali,' implemented by Bhaktapur Municipality. Those projects executed in the early 1990s namely 'Sainbu, 'Dallu' and 'Bagmati Corridor' Projects were delayed by 7 years whereas 'Gongabu,' 'Nayabazar' and 'Sinamangal' projects were extended 4 years beyond their designated period. Finally, LP requires a large number of experienced staffs to carry it out, including land appraisers, surveyors, urban designers and project administrators, which is missing in the case of Kathmandu Valley. The key role of urban designers in preparation of layout plan and formulation of building design guidelines is yet to be acknowledged not only by local landowners but also by the public implementing agencies.

Conclusions and Recommendations

Public financing and cost sharing among the concerned agencies in land readjustment projects in Japan and involvement of central government and incorporation of larger area in the developed sites in South Korea together with integration of the land development into building components through preparation of comprehensive master layout plan and formulation of new planning and design guidelines have made land readjustment projects successful and viable as a development tool in both cases. However, in the case of Kathmandu Valley, land pooling is limited to small scale land development and provision of basic infrastructure without integrating land development into building construction and linking project site with master plan of the city. The key strategy to improve this situation includes the preparation of Master Plan including formulation of planning standards and guidelines for the Kathmandu Valley, control of haphazard land development by private real estate company and individual land brokers, coordination and cooperation among the concerned lines agencies for provision of telephone and electricity lines, solid waste management and sewer-line construction. Inclusion of urban poor in land and housing unit provision through participation of private sectors as well as central government's involvement in cross-subsidy, soft loan provision and other mechanism is equally crucial. Last but not the least, an urban design and conservation approach is necessary to achieve above mentioned attributes. In this way, not only is the gain of the lost opportunity but the land pooling project can also be an opportunity to demonstrate the capability of local government in utilising local resources and building community in the weak of financial constraints.

Key References

Archer, R.W. (1997), 'The potential of the urban land pooling/readjustment technique to provide land for low-cost housing in developing countries,' Human Settlements Development Program HSD Working Paper (no. 61).

Doebele, W.A. (1982) (Eds), Land Readjustment: A Different Approach to Financing Urbanisation, Lexington, MA:D.C Health and Co.

DUDBC (Department of Urban Development and Building Construction), (2003), 'Land Pooling: What, Why, Where and How),' Department of Urban Development and Building Construction in support of Japan International Cooperation Agency.

Hayashi, K. (1982), 'Land Readjustment in Nagoya,' in Doebele, W. (eds.), *Land Readjustment: A Different Approach to Financing Urbanisation*, Lexington Books, Lexington, MA. Pp. 107-26.

Joshi, et. at. (2000), Land pooling projects as a tool for financing urban infrastructure in Kathmandu Valley: A case study, The Regional Seminar on Urban Infrastructure Finance in Manila, USAID, unpublished paper.

Karki, T. K. (2004), 'Implementation experiences of land pooling projects in Kathmandu Valley,' *Habitat International* 28, 67-88.

KVTDC (Kathmandu Valley Town Development Committee), (1999), *Status of comparative project features*, Unpublished working chart prepared by the KVTDC.

Latz, G. (1989), Agricultural Development in Japan, Chicago: University of Chicago Press.

Lee, Tae-II (2002), 'Land Readjustment in Korea,' paper presented at a Lincoln Institute course 'Tools for Land Management and Development: Land Readjustment,' March 21-22, 2002, Lincoln Institute of Land Policy.

Miyazawa, M. (1982), 'Land readjustment in Japan,' in Doebele, W. (Eds), *Land Readjustment: A Different Approach to Financing Urbanisation*, Lexington, MA: Lexington Books, pp. 91-106.

Sorensen, A. (2002), 'Consensus, Persuasion, and Opposition: Land Readjustment Organising in Japan,' paper presented at a Lincoln Institute course '*Tools for Land Management and Development: Land Readjustment*,' March 21-22, 2002, Lincoln Institute of Land Policy.

Yomralioglu, T. (1993), A Nominal Asset Vale Based Approach for Land Readjustment and Its Implementation Using Geographical Information Systems, unpublished Ph.D. Thesis, Department of Surveying, University of Newcastle upon Tyne, England.

Module: Municipal sustainable development goals, disaster risk reduction and management and climate change (D2M3)

Disaster risk reduction, sustainable development and climate change

Contextual background

The unique geo-physical settings and the tropical location makes Nepal vulnerable to a wide range of natural and climate related hazards (earthquakes, floods, landslides, droughts and Glacial Lake Outburst Floods (GLOF)). It is among the 20 most disaster-prone countries in the world, both natural and man induced. It ranks 4th, 11th and 30th in terms of climate change, earthquake and flood risk respectively (Maplecroft 2011; BCPR 2004). It is the seventh most vulnerable nation in the world for deaths related to floods, landslides and avalanches combined; eight for flood-related deaths alone; and twenty third in terms of total natural hazard related deaths (MOHA, 2009). More than 80 percent of the total population of Nepal is at risk of natural hazards such as floods, landslides, windstorms, hailstorms, fires, earthquakes and Glacial Lake Outburst Floods (GLOFs).

The growing likelihood of a more than 2°C warmer world requires better adaptation policy (Di Gregorio et al., 2017) to reduce the current and future effects of climate change. Moreover, IPCC (2014) noted that the longer we wait to take action, the more it will cost and the greater the technological, economic, social and institutional challenges we will face. Nepal, as one of the most vulnerable countries to climate change (CC), is invariably exposed to water induced disasters and hydro-meteorological extreme events such as droughts, storms, floods, inundation, landslides, debris flow, soil erosion and avalanches. The Ministry of Science, Technology and Environment (MOSTE) identifies that current climate variability and extreme events have led to major impacts and economic costs in Nepal, emanating not only from floods and landslides but also from rainfall variability on agriculture (rain fed agriculture, soil erosion, droughts) and Glacial Lake Outburst Floods (GLOFs) (MOSTE 2014).

Though the whole country lies in the seismic belt, Terai region is prone to flooding and fire and the hilly and mountain areas are hazardous to landslides and glacial lake outburst floods. Valleys are highly susceptible to liquefaction; and the middle hills and higher mountains being highly susceptible to earthquake-induced landslides.

Variations in settlement patterns (including land use and density), socio-economic capability of inhabitants, adaptation of policies and programs causing uneven development in the past including climate change have resulted in wide variations in vulnerability and capabilities thus causing different impacts of the same intensity of disaster. A shift from a primary economic base (mainly agriculture) to a tertiary one (mainly service and information), changes in family structures (from joint families to nuclear families), and rapid urbanization has resulted in the transformation of settlements and societies with numerous consequences on disaster risk vulnerabilities. Increasing population, poverty, unplanned urban settlement and lack of risk-informed development are the main causes of the increasing vulnerabilities in Nepal.

The latest examples are Gorkha earthquake of 2015, flood & landslide of 2014 & 2017, recent strong windstorm 'Tornado' at Bara & Parsa of 2019 that caused great loss of lives & properties. During a period of 45 years (1971 to 2015), a total of 22,372 disaster events have been recorded. Nepal is annually exposed to about 500 events of disaster (MOHA, 2016). Fire (7,187) is one of the most recurrent hazards in Nepal, followed by flood (3,720), epidemic (3,448) and landslide (3,012). As a result of disaster during a period of ten years (2005-2015), over 700 thousand people lost their lives, over 1.4 million were injured and approximately 23 million were made homeless. In total, more than 1.5 billion people were affected

and more than \$1.3 trillion economic loss was made by disasters in various ways (MOHA and DPNet-Nepal, 2015).

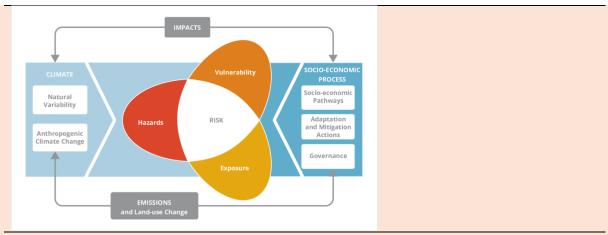
The year 2015 was marked by three global initiations: Sendai Framework for disaster risk reduction (DRR), Sustainable Development Goals (SDGs) and Paris Agreement, COP21. Priorities under each global agenda were mutually reinforcing and guided Nepal to further prioritize country's specific agenda for resilient and sustainable development. Nepal has also made consistent efforts in strengthening legal frameworks, policy and planning, organizational aspects, institutional capacities and partnerships for Disaster Risk Reduction and Management (DRRM). The Constitution of Nepal has set the policy of disaster risk reduction, early warning, disaster preparedness, rescue, relief and rehabilitation for safeguard & sustainable development to minimize the risks from disasters caused by natural hazards, engaging all levels of governments. It devolves power and resources to provinces and local government units, necessitates urgent support for mainstreaming DRR and CC across three tiers of periodic planning, budgeting and implementation to adopt the risk informed development practices. The National DRR Policy 2018 and DRR Strategic National Action Plan (2018 – 2030), consistent with Sendai Framework for Disaster Risk Reduction (SFDRR) priorities have paved out wider opportunities to work with Nepal's federal system of governance to work on DRRM. With the promulgation of new Disaster Risk Reduction & Management Law (2017), Nepal has shifted its focus from reactive to proactive engagement for DRRM. National Planning Commission (NPC) has already taken steps to address climate and disaster risk management as an integral part of the Sustainable Development Goals and has given priority in the 15th five years Development Plan.

Integration of climate change adaptation, sustainable development goals and disaster risk reduction

Three landmark global agendas were produced in 2015: Paris Agreement; the Sustainable Development Goals (SDGs) within the framework of the 2030 Agenda for sustainable Development; and the Sendai Framework for Disaster Risk Reduction 2015-2030. Given the interconnectedness of climate change, sustainable development and disaster risk reduction, focus on the opportunities and challenges associated with pursuing the three global agendas collaboratively, as well as on options to support their future integration, especially on the country level is essential (Fig.1) (UNCCS, 2017).



(a) Integrating adaptation with the Sustainable Development Goals and Sendai Framework



(b) Linkages between adaptation, sustainable development and disaster risk reduction

Fig. 1 Relationship between climate change, sustainable development and disaster risk reduction (Source: UNCCS, 2017)

The scope of the Sendai Framework includes consideration of the need to recognize small scale and large-scale, frequent and infrequent, sudden and slow onset disasters, caused by natural or man-made hazards as well as related environmental, technological and biological hazards and risks. The Sendai Framework is the first disaster risk reduction framework to include specific targets against which progress can be measured.

Though each agenda has been formulated through a distinct process with different actors and legal frameworks, some level of integration in policies, program and legal and institutional framework associated with these three agenda is essential. It can be viewed as a serious of steps or a continuum, where complete fragmentations is portrayed in opposite to perfect integration. Integration is required in identifying policy priorities, developing sets of targets and indicators that could be used to measure progress, and determining actions that contribute positively to multiple outcomes. It also allows better use of available sources and capacity in terms of human, technical and financial capabilities.

There are some common themes. Resilience features strongly in all three agendas. Climate change adaptation suggests that resilience can include both the ability to recover from a hazardous event and the opportunity to improve or 'adapt forward' whereas the Sendai Framework, in contrast, utilizes the concept as 'the ability of a system, community or society exposed to hazards to resist, absorb, accommodate, adapt to, transform and recovery from the effects of a hazard in a timely and efficient manner, including through the preservation and restoration of its essential basic structures and functions through risk management. By putting resilience at the core of the planning, actors can pursue solutions that contribute to all three global agendas. Sectoral approaches to planning centred on resilience, provide an opportunity to foster better policy integration. Like resilience, ecosystems can function as a common concept that brings together adaptation, sustainable development and disaster risk reduction. Ecosystem based adaptation has emerged as an important concept within the adaptation dialogues, and encourages 'the conservation, sustainable management, and restoration of ecosystems to help people adapt to the impacts of climate change.'

Another opportunity for integrating the three post-2015 agendas is created by the common need to operate across a wide variety of sectors and scales. Adaptation, sustainable development and disaster risk reduction often involve coordinated action among a multitude of actors, including multiple ministries and government agencies, different sectoral experts, private sector actors, NGOs, local stakeholders and international partners. It includes cross-sectoral and inter-ministerial planning efforts.

Yet, another common connotation is common objectives impacting people and communities, who can play a central role in each of the three agendas. They benefit from action, have the opportunity to innovate and lead on new ideas, galvanize neighbors and other groups, and lead through example. Communities can also act as agents of change when working independently. In such cases, financial and technical assistance can be instrumental in enabling communities to achieve their goals.

Concept of multiple hazards

Built environment are becoming vulnerable due to a combination of natural, climatic and technological hazards as well as because of rapid urban growth and economic development in hazardous areas. To manage the overall risk, all hazards threatening the area of concern have to be analyzed. A multi-hazard approach accounts different probability of occurrence and intensify from hazard to hazard, assessing the hazards, which are frequently damaging the losing in built environment.

The concept of multi-hazard is related to the analysis of different relevant hazards, triggering and cascade effects threatening the same exposed elements with or without temporal concurrence (Komendantova et al. 2014). The impacts of one hazardous event are often exacerbated by interaction with another (Marzocchi et al., 2009). The mechanism by which these interactions occur varies, and may be a product of one event triggering another, or 'crowding', where events occur independently without evident common cause, but in close proximity, spatially, temporally, or both (Tarvainen et al. 2006; Carpignano et al. 2009; Marzocchi et al. 2012). Close proximity between events may lower resilience to disaster and make recovery more difficult, and illustrates how risk from multiple natural hazards is often greater than that suggested by risk assessment that considers hazards as independent events.

Many factors contributing to the occurrence of hazardous phenomena are either related to the environmental setting (topography, geomorphology, geology, soils, etc.) or to anthropogenic activities (e.g. deforestation, road construction, tourism). These factors contribute to the occurrence of the hazardous phenomena but they are not directly triggering the events. Triggering phenomena can be of meteorological or geophysical origin (earthquakes, or volcanic eruptions) (Van Westen et al 2014).

Four principal factors influence mountain climates, namely, altitude, continentally, latitude and topography (Barry, 1992). The effects refer to responses to an increase in the factor listed. These climatic differences, in turn, influence vegetation type and cover, hydrology, and sometimes geomorphic features (Table 1).

Table 1 Climatic effects of the basic controls of mountain climate

Factors	Primary effects	Secondary effects
Altitude	Reduced air density, vaour pressure; increased	Increased wind velocity and
	solar radiation receipts; lower temperatures	precipitation (mid-latitude);
		reduced evaporation; physiological
		stress
Continentality	Annual/diurnal temperature range increased;	Snow line altitude increases
	cloud and precipitation regimes modified	
Latitude	Daylength and solar radiation totals vary	Snowfall proportion increases;
	seasonally	annual temperatures decrease
Topography	Spatial contrasts in solar radiation and temperature	Diurnal wind regimes; snow cover
	regimes; precipitation as a result of slopeand	related to topography
	aspect	
Source: Barry, 1992		

Multi-hazard risk assessment

Human settlements are often situated in zones such as the floodplains of rivers or mountain terrain. Often these regions are threatened by a combination of hazards occurring due to mutual interrelations either quasi simultaneously (flood and ground destabilization such as mudslide) or in a sequence (earthquake and aftershocks) or simply coinciding (earthquake and storm). In every situation the overall risk produced due to these combinations can be greater that the mere addition of the individual risk of each event. Therefore, the importance of addressing the totality of the possible hazards that may take place in a single incident is becoming more and more recognized.

Multi-hazard risk is a set of different hazards (of natural or technological origin) that spatially and/or temporally coincide and act in a combined way, such that they trigger secondary events and/or cause increased frequency and probability of occurrence of secondary hazards and/or increase the vulnerability of the exposed elements-at-risk. Different approaches have been used to assess multi-hazard risk. First, risk is quantified with indicators (sometimes weighted) and indices (Greiving, 2006; Schmidt-Thomé et al., 2010). Second, risk matrix is developed with type, frequency and intensity of combination of hazards and vulnerabilities and their impacts (Komendantova et al., 2014; Schmidt-Thomé et al., 2010; De Pippo et al., 2008; Gill and Malamud, 2017, 2014; Kappes et al., 2010; Tarvainen et al., 2006). Scenarios can be built from interactions provided in these matrices. Last, probabilistic approaches are used for quantitative assessment e.g. (Liu et al., 2016; Marzocchi et al., 2012, 2009), which in the multi-hazard risk context are used for limited types of hazards interactions mostly when one hazardous event directly triggers a secondary hazardous event.

Probability of mega earthquake in western part of Nepal

Mapping of numerous mega earthquake in Nepal and surrounding around in the past many hundred years clearly reveals that there is a huge gap in the western part of Nepal, where mega event has not been taken place in the last many hundred years (Fig. 2). Also, it is believed that the April 2015 mega earthquake was the recycle of similar events occurred in 1344 and 1833. So, the scientists have predicted that any future mega earthquake in the Himalayan region will badly impact the western part of Nepal, which includes Gandaki Province.

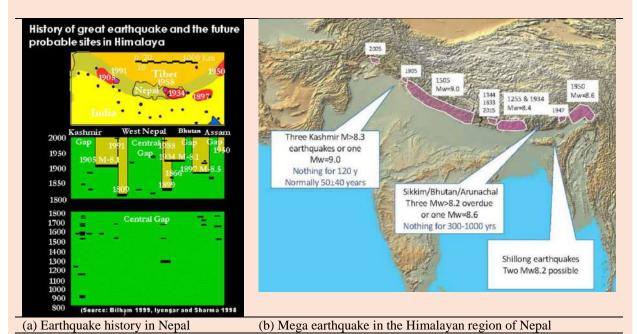


Fig. 2. Probability of mega earthquake in the western part of Nepal

Probability of climate associated hazard and impacts on various sectors in Nepal

Nepal's temperature is rising faster than the global average, and rainfall is becoming unpredictable. Warming for Nepal has been projected above the baseline average (1961–1990) as 1.2°C for 2030, 1.7°C for 2050 and 3.0°C for 2100 (MOE, 2010). The analysis under the National Communication for the United Nation's Framework convention on Climate Change (UNFCCC) also agrees with the IPCC analysis and predicts less significant change and high standard deviation in the precipitation change. This result is also largely consistent with PRECIS (Providing Regional Climates for Impact Studies) and OECD results (MOPE, 2004). Among various sectors, water resource and hydropower has been found the high certainty of impact and its severity followed by agriculture and human health in Nepal, based on biophysical risk only without considering socio-economic and demographic factors (Table 2).

Table 2 Priority ranking of climate change impacts in Nepal

Resource/ranking	Certainty of impact	Timing of impact	Severity of impact	Importance of
		(urgency)		resource
Water resource and	High	High	High	High
hydropower				
Agriculture	Medium-low	Medium-low	Medium	High
Human health	Low	medium	Uncertain	High
Ecosystems/	Low	Uncertain	Uncertain	Medium - high
biodiversity				-

Vulnerability projection under A2 emission scenario in 2050 places Nepal under significant vulnerability category for static adaptation capacity (Gray et al, 2006). Climate change is expected to cause: (i) greater water scarcity in the High Mountain Region, (ii) affect water quality and availability in the Middle Mountains, and (iii) cause more water-related disasters (flooding, landslide, sedimentation, water-borne disease, vector-borne disease) in the 'Churia/Terai' Region. These hazards have already been observed, and are projected (with high confidence) to increase further over the coming decades. The flood of 1985 had caused nearly total destruction of the newly built 'Namche Bazaar' hydropower facility. As many hydropower plants are based on the run-of-river, changes in temperature and rainfall will affect not only the energy supply generated from hydropower plants but also the entire watershed management (Smith, 1988). Infrastructure and human settlements located on riverfront and sloped area will be highly vulnerable to flooding and landslides.

Problem of frequent drought, severe floods, landslides and mixed type of effects in agricultural crops have been experienced in Nepal because of climate change (Malla, 2008). Sharp reduction of agricultural GDP and low energy output owing to the run-off-the river hydropower resulting to a significant drop of economic growth is expected due to drought (Acharya & Bhatta, 2013). Growing risk of Malaria, 'Kalaazar' and Japanese Encephalitis outbreak particularly in subtropical and warm temperate regions of Nepal is identified as potential impacts of climate change on health, besides increased exposure to floods and vector-borne illnesses. Communities in 'Rasuwa,' 'Manang' and 'Mustang' districts have experienced shifts in vegetation patterns and reduction in production and supply of timber and Non Timber Forest Products (NTFPs) (Dahal, 2006). Losses of forest species and medicinal plants have been confirmed in 'Banke' and 'Bardia' districts. Species such as tigers, rhinos and elephants which need large areas for survival are threatened by habitat modification and deforestation thereby impacting tourism. Change in temperature and rainfall pattern is creating favourable environment for pests, diseases and invasive species to emerge, spread and encroach the agricultural land, forestlands and other pasture land. Women being responsible for water collection, taking care of their families and in agricultural production, impact of climate change on them will be high.

Gandaki river basin and vulnerability

Covering 32,057 sq. km. of area inhabited by over 4.5 million people of diverse ethnicities, the Gandaki basin encompasses a varied topography from the trans-Himalayan desert and the snow-capped high Himalayan mountains in the north, down through the mid-hills to the Churia (Siwalik) range and the lowlying plains of the Teria in the south (Fig. 3). Elevation ranges from 8,091m at the peak of Annapurna I, the tenth highest mountain the in the world, to around 200m above sea level in the Terai. It has important water resources with several major perennial rivers: Kali Gandaki, Seti, Marsyangdi, Daraundi, Budhi Gandaki, Trishuli, and Rapti. The eastern part of the basin was seriously affected by the 2015 earthquake.

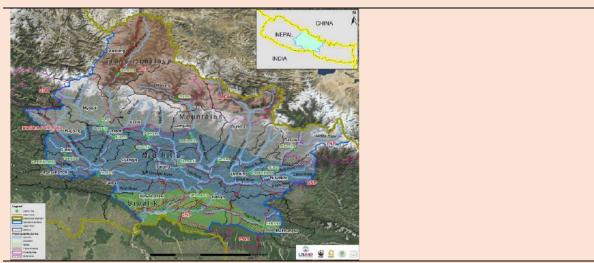


Fig. 3 The Gandaki river basin in Nepal, showing major rivers and bio-geographical zones

In rural areas people are still heavily dependent upon forests and ecosystem services for their livelihoods and wellbeing; the basin has about 35% forest cover (Ministry of Forests and Soil Conservation, 2015). Remittances from employment are the major source of household income (46%). Agriculture, tourism, salaried jobs/services and wage labor are the next largest income sources. Of the 19 districts in the Gandaki River basin, three (Mustang, Manang and Rasuwa) are in the Mountain category, 14 (Arghakhanchi, Gulmi, Palpa, Baglung, Parbat, Myagdi, Syangja, Kaski, Tanahun, Lamjung, Gorkha, Nuwakot, Dhading and Makwanpur) in the Hill category and two (Nawalparasi and Chitwan) in the Terai (Table 3). There are a high percentage of households living in medium to high climate change vulnerable districts.

Table 3 Climate change vulnerability status of the Gandaki river basin districts

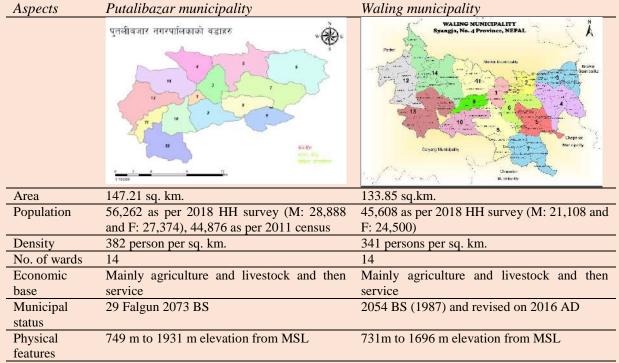
Vulnerability status	Districts
Very high	Lamjung
High	Chitwan, Dhading, Gorkha, Manang
Medium	Mustang, Nawalparasi, makawanpur, Tanahu, Kaski, Prabat, Baglung,
	Myagdi, Rasuwa
Low	Syangja, Gulmi, Arghakhanchi, Nuwakot
Very low	Palpa
Source: (MOPE 2010)	

Source: (MOPE, 2010)

Putalibazar municipality and Waling municipality

Both Putalibazar and Waling municipalities have comparable area, population density, geographical condition and location including economic base (Table 4).

Table 4 Contextual background of Putalibazar and Waling municipalities



Source: Municipal profile, Putalibazar, 2018 and Municipal profile, Waling, 2018

Major findings

Low level of understanding disaster risk in Putalibazar and Waling municipalities

Both municipalities have low level of understating disaster risk within their municipal boundaries. Due to recent restructuring of the local areas, there is lacking of settlement plan of both municipalities with new boundaries. Information and data associated with hazards, vulnerability and risk are not available. District Emergency Operation Centre of Syangja started keeping records of casualties and losses due to natural and man-made disaster (and social crime) from few years only. Recently, both municipalities completed preparation of municipal profiles based on new boundary. Discussion in the inception meetings and consultations with municipal staffs in both municipalities also reveals the lack of information of hazards, disasters and impacts. Understanding of the concept of multi-hazard and risk assessment is a long way to go in both municipalities.

Municipal locations with huge variations in elevations from MSL, many rivers criss-crossing the municipality and scattered settlements all have not only ensured the existence of multi-hazards vulnerability and exposure but have also possessed multi-risk (Fig. 4).



(a) Settlement and natural topography in Putalibazar municipality



(b) Settlement and natural topography in Waling municipality

Fig. 4 Mountain topography and river system in Putalibazar and Waling municipalities

Low level of disaster risk governance to manage disaster risk

Lack of planning to manage existing settlements and to plan for future growth

Both municipalities lack planning documents to manage the existing towns and to manage future growth. As a result, there is no regulations to manage building use while issuing building permit in both municipalities. Each of them rely on ward office recommendation regarding use of building before issuing building permit. In Waling, nine story hotel was allowed to build in the residential neighborhoods, irrespective of access road and other parameters. In both municipalities, petrol pumps lie in the dense area.





(a) Petrol pump within city center

(b) Nice story hotel residential neighborhood

Fig. 5 Inadequate regulation on building use in both municipalities

Infrastructure construction on ad-hoc basis modifying hazard vulnerability

In both municipalities, settlements are scattered among many mountain regions. Providing access to those few houses by cutting the road on ad-hoc basis using dozers has significantly increased the vulnerability of landslides (Fig. 6). Due to steep slope and unscientific connection with main roads, such road networks are also vulnerable to accident. It has also disturbed the natural drainage system.





(a) Access road to scattered settlement in Putalibazar municipality

(b) Road widening in Waling municipality

Fig. 6 Construction and widening of road on ad-hoc basis

Similarly, squeezing river system by building gable walls and road network on both sides is not desirable, as it separates the settlements from water body and the scope of providing open spaces and recreation facilities along the waterfront will be lost forever (Fig. 7). Conventional type of land pooling technique

has numerous shortcoming and needs to be reviewed from disaster risk reduction perspectives while preparing master layout plan.





(a) Construction of road on both sides of river in Putalibazar

(b) Construction of road on both sides of river in Waling

Fig. 7 Road alignment and gable wall construction on both sides of rivers

Layout of drinking water pipeline vulnerable

Polythene pipelines of drinking water in both municipalities are aligned along with surface drainage and openly exposed. In some locations, they are running over streets and footpaths (Fig. 8). In many cases, the waste water from kitchen and washing is directly thrown into drain system and such dirty water has been mixed with drinking water due to damages of pipelines and weak connection. It has significantly increased health vulnerability.





(a) Vulnerable drinking water supply pipelines along drainage in Putalibazar

(b) Vulnerable drinking water supply pipelines along drainage in Waling

Fig. 8 Health hazard of drinking water

Haphazard parking and inconvenient for pedestrian in the main market

The main road and market in both municipalities are characterized by uneven and fragment footpaths, most of the time occupied by illegal vehicle parking and extension of goods by shop owners (Fig. 9). As a result, pedestrian are forced to share the road space dedicated for vehicular movement thereby intensifying traffic vulnerability.





(a) Footpath occupied by vehicle parking in Putalibazar

(b) Vehicle parking on both sides of streets at footpath in Waling

Fig. 9 Vehicle parking along footpaths on both sides of major streets

Weak implementation of building bylaws and building codes

Though both municipalities are implementing building bylaws and building codes, they have been found inadequate. In the absence of planning, it is not clear how type of built form and city is formed by the prevailing building bylaws? In Waling, the basis of new building bylaws was taken from the central government prepared general bylaws in the post-earthquake period. Minimum plot area of 2 anna 2 paisa used for Kathmandu is not practical for Waling and Putalibazar, where majority of the citizens depend on agriculture and livestock. Minimum plot area should be adequate to incorporate animal shed and storage, besides space for house.

Many newly built houses are vulnerable as they have been embedded into sloped site. There is no connection of all columns at different levels (Fig. 10). Earthquake safer house is not possible just considering only structure but ignoring the site context. Supervision of construction is equally important, which has been found inadequate.





(a) Vulnerable new house in Putalibazar

(b) Vulnerable new house in Waling

Fig. 10 Vulnerable new houses in sloped sites

Similarly, there is a common practice of exposing the rods of columns and slabs for many years in the houses for future expansion. Those rods after contacting with the Sun and rain get eroded and transferred into other parts thereby making the structure weak (Fig. 11).





(a) Exposure of iron rods for future expansion in Putalibazar

(b) Exposure of iron rods for future expansion in Waling

Fig. 11 Iron bar exposure for future expansion - vulnerability

There has been some cases of encroachment of drain. Buildings are built either over drain or just next to drain system (Fig. 12). Such situation has arisen due to combination of many reasons: absence of master plan of the municipality, poor land information system and weak enforcement mechanism. Surface drainage is very much crucial in mountain topography of both municipalities and must have clear spaces for smooth run off of rain water. Drainage master plan at municipal level is required and accordingly clauses of building regulations can be formulated.





Fig. 12 Encroachment of drainage

Possibility of investing in disaster risk reduction and for resilience

Due to close linkages to Pokhara and Butwal, these two municipalities are growing faster. As a result, demands of hotels and restaurants as well as tourist related facilities are growing up. The municipal government can encourage private sector with incentive mechanism for resilient construction. Tourist related facilities can be developed in public private partnership.

Schools and open spaces as basic unit of DRR preparedness

Convention practice of disaster preparedness generally focuses on stock piling of medicines in the hospitals and strengthening of fire fighters and ambulance. Such preparedness has been found inadequate. Both municipalities have poor facility of fire brigade and ambulance facility.

Both municipalities have public institutes with ample open spaces scattered around different wards can be used as basic unit for DRR preparedness. They can be used for information centre as well as evacuation

centre for longer period (Fig.13). Those schools need investment in developing safer school buildings, community hall and better access.




Fig. 13 Public schools can be used as information centre and evacuation area during emergency period

Key references

ADB (Asian Development Bank) (2013). Facing Nature's Wrath: Dealing with Climate Change and Its Effects. http://blogs.adb.org/chats/facingnatures-wrath-dealing-climate-change-and-its-effects.

Berry, H.L., Waite, T.D., Dear, K.B., Capon, A.G., Murray, V., 2018. The case for systems thinking about climate change and mental health. Nat. Clim. Chang. 8, 282.

Carpignano A, Golia E, Di Mauro C, Bouchon S, Nordvik, JP (2009) A methodological approach for the definition of multi-risk maps at regional level: first application. Journal of Risk Research 12(3-4): 513–534.

Colbourn, T., Collins, M., Cooper, A., 2015. Health and climate change: policy responses to protect public health. Lancet 386, 1861–1914.

De Pippo, T., Donadio, C., Pennetta, M., Petrosino, C., Terlizzi, F., Valente, A. (2008) Coastal hazard assessment and mapping in Northern Campania, Italy. Geomorphology 97, 451–466.

Gill, J.C., Malamud, B.D., (2014) Reviewing and visualizing the interactions of natural hazards. Rev. Geophys. 52, 680–722.

Greiving, S. (2006) Integrated risk assessment of multi-hazards: a new methodology. Geol. Surv. Finl. 42, 75–82.

IPCC (2014): *Climate change 2014: Synthesis report*. Contribution of Working Groups I, II and III to the Fifth Assessment Report of the Intergovernmental Panel on Climate Change [Core Writing Team, R.K. Pachauri and L.A. Meyer (eds.)]. IPCC, Geneva, Switzerland, 151 pp.

Komendantova, N., Mrzyglocki, R., Mignan, A., Khazai, B., Wenzel, F., Patt, A., Fleming, K. (2014) Multi-hazard and multi-risk decision-support tools as a part of participatory risk governance: Feedback from civil protection stakeholders. Int. J. Disaster Risk Reduct. 8, 50–67.

Lalande, C. (2014). Supportive Housing Policies in the scaling up of sustainable affordable houising practices in developing countries: The Un-Habitat Approach. *First International OIKONET Conference*. *Barcelona*, 25-26 September, 2014. (presentation slide) at http://arc.housing.salle.url.edu/oikonet-platform/public/upload/source/20141105115734_OIKONETBarcelonaconferenceLalande.pdf

Liu B, Siu YL, Mitchell G, Xu W (2013) Exceedance probability of multiple natural hazards: risk assessment in China's Yangtze River Delta. Natural Hazards: 69(3): 2039-2055.

Levine M., Urge-Vorsatz D., Blok K., Geng L., Harvcey D., Lang S., Levermore G., Mongameli Mehlwana A., Mirasgedis S., Novikova A., Rillig J. & Yoshino H. (2007). Residential and Commercial Buildings. In Climate Change 2007: Mitigation. *Contribution of Working Group III to the Fourth Assessment Report of the Intergovernmental Panel on Climate Change* [Metz B, Davidson O. R., Boshch P. R., Dave R. & Meyer L. A. (eds)]. United Kingdom & United States: Cambridge University Press.

Marzocchi W, Garcia-Aristizabal A, Gasparini P, Mastellone M, Di Ruocco A (2012) Basic principles of multi-risk assessment: a case study in Italy. Natural Hazards 62(2): 551–573

MOHA (2009). Nepal Disaster Report 2009: The Hazards and Vulnerability, Ministry of Home Affairs, Nepal.

MOPE (2016). *Briefing note on UNFCCC COP 22 and Nepal's Key Concerns, Issues and Events*. Kathmandu: Ministry of Population and Environment (MoPE).

MOSTE (2015). *National adaptation plan formulation process*. Kathmandu, Nepal: Ministry of Science, Technology and Environment (MoSTE), Climate Change Management Division.

NPC (2011). *Climate-Resilient Planning*. Working Document. Kathmandu, Nepal: Government of Nepal, National Planning Commission.

Smith, K.R., Woodward, A., Campbell-Lendrum, D., Chadee, D.D., Honda, Y., Liu, Q., Olwoch, J.M., Revich, B., Sauerborn, R., 2014. Human health: impacts, adaptation, and co-benefits. Clim. Change 709–754.

Times (2019). Toll expected to double to 50 in tornado. 1 April 2019. Nepali Times (reported by Suresh Bidari in Bara). In https://www.nepalitimes.com/latest/toll-expected-to-double-to-50-in-tornado/

United Nations Climate Change Seretariat (UNCCS), 2017. Opportunities and options for integrating climate change adaptation with the Sustainable Development Goals and the Sendai Framework for Disaster Risk reduction 2015-2030. Technical Paper by the Secretariat.

UNEP SBCI (United Nations Environment Program) (2009). *Buildings and Climate Change: Summary for Decision-Makers*. Paris: UNEP-DTIE, Sustainable Consumption & Production Branch.

UN-Habitat (United Nations Human Settlement Programme). (2012). *Going Green: A Handbook of Sustainable Housing Practices*. Nairobi: United Nations Human Settlements Programme.

Van Westen, C. J. et al. (2014). Medium-Scale Multi-hazard Risk Assessment of Gravitational Processes. Chapter 7. Pp. 201-231.

Watts, N., Adger, W.N., Agnolucci, P., Blackstock, J., Byass, P., Cai, W., Chaytor, S.,

WHO, 2014. Quantitative Risk Assessment of the Effects of Climate Change on Selected Causes of Death, 2030s and 2050s.

WECS (Water and Energy Commission Secretariat. (2014). *Energy Data Sheet, Water and Energy Commission Secretariat*, Kathmandu.

Module: Post-earthquake housing reconstruction in the urban historic core and rural areas (D2M4)

Reconstruction and Recovery Process in Earthquake Affected Residential
Neighbourhoods: Cases of Ward Nos. 2 and 10 in the Historic Core Area of Bhaktapur
Municipality

Dr. Bijaya K. Shrestha, Jasmina Shrestha, Rabita Shilpakar and Tripti Twayana

Abstract

Residential neighbourhoods of the historic core area (HCA) in Bhaktapur municipality are still lively, vibrant and above all represents the cultural heritage of the 'Lichchhavi' (1-9th century) and 'Malla' (13th - 18th century) eras sustaining the socio-economic transformation of the city and the societies. A detailed study of 'Jela' (ward no 2) and 'Byasi' (ward no 10) confirms heavy casualties and damages in the HCA by the 'Gorkha' earthquake. Reconstruction of the housing stocks ensuring disaster resilient and safer community on one hand, and recovery of the past socio-cultural glory of the neighbourhoods, on the other hand, has become a challenging task. Multiple ownerships on rooms, houses and lands, tiny and elongated plots with inadequate natural light and ventilation and growing family members are the local issues to be addressed. Analysis of international cases of reconstruction and recovery processes reveals the needs of central and local governments' funding, flexibility in planning and financial mechanism and active participation of local community. However, the government of Nepal (GoN)'s numerous efforts have been found inadequate particularly for reconstruction of housing in urban areas. To tackle this situation, an urban design approach is suggested with threefold strategy. Small plots (3-5 numbers) based on household consensus should be combined into a single unit for planning purpose with common foundation and sharing of circulation spaces. Grants and soft loans from GoN, donor agencies and other sources should be put into a single basket for investing in integrated infrastructure development and housing construction (at least skeleton frame). The Bhaktapur municipality must come up with urban design guidelines and incentive package to encourage individual households for sharing of plots. It should also coordinate with central government agencies (including National Earthquake Reconstruction Authority) and local communities including third sector (NGOs, CBOs, and academic institutions) for housing reconstruction plans, detailing including construction supervision. Only this way, safer, better, cost effective and continuation of the past socio-cultural dimension is possible in the reconstruction process.

Keywords: Historic core area, Bhaktapur, earthquake damage, reconstruction, urban design, incentive package

Background, study objectives and methodology

Residential neighbourhood, the single most important planning components of cities guides the urban growth pattern, provides places for socialisation and recreation, enhances economic sustainability, and expresses the vernacular architecture and daily activities of inhabitants. These qualities can be clearly visible in the residential quarters of the historic core area (HCA) in Bhaktapur municipality, which are still vibrant, lively and above all have been sustaining the past socio-cultural trend. However, the M7.8 rector 'Gorkha' earthquake of the 25th April 2015 and major subsequent aftershocks has caused huge damages in these traditional social fabrics with numerous consequences. The death toll was 252 persons (397 injured) with damages of 45.44% of housing stocks (33.62% complete collapse and 11.82% partial damage) in the city alone (Bhaktapur Municipality, 2015). Even after ten months of the earthquake, many people are still living in temporary shelters. Others are forced to reside in the damaged vulnerable houses. Reconstruction of individual houses on isolation basis is gradually coming up. Government, donor, private and non-government organisations have been engaging for reconstruction process, yet tangible result is not apparent so far. Rebuilding of housing units particularly in the HCA possesses diverse challenges: planning, social, financial and legal including implementation techniques. Architectural and cultural heritage of the residential quarters needs to be conserved and recovered in the reconstruction of neighbourhoods. At the same time, safer and cost effective rebuilding technique is to be discovered. Quality and timely completion of housing units is also urgent. Against, these backdrops, this paper aims to explore the reconstruction of buildings in the HCA of Bhaktapur municipality with fourfold objectives. First, it critically reviews various literatures on post-earthquake reconstruction and international case studies of earthquake recovery to draw some relevant lessons for our context. Second, it identifies different issues and problems associated with rebuilding the housing units taking the cases of two sites namely 'Jela' (ward no 2) and 'Byasi' (ward no 10) of Bhaktapur municipality. Third, it links those issues to GoN's recently formed legal and institutional framework of earthquake reconstruction to check its effectiveness. Fourth and last, it proposes an urban design approach for redevelopment strategies and implementation techniques.

Among the seventeen wards, two areas within the HCA of Bhaktapur municipality namely 'Jela' on the 'upper town' and 'Byasi' on the 'lower town,' the most earthquake affected communities were selected for the detailed case study. The site was visited many times and consultations were done with the ward secretary and Bhaktapur municipal staffs from time to time. A standard questionnaire survey with altogether 35 questions categorised into eight different sub-heading was prepared. The series of questions included are of different nature: (i) personal information and awareness level, (ii) socio-economic condition, (iii) existing housing condition with physical problems and renovation activities, (iv) idea on new house construction, and (v) incentive required by the government. About 66 households at 'Jela' and 42 families at 'Byasi' were interviewed, few weeks after the earthquake.

Literature reviews and international case studies

Urban design is basically concerns three dimensional urban forms and an enhancement of the quality of urban life through collaboration between various disciplines focusing on cultural, ecological, political, social and aesthetics (Waterman & Wall, 2009). The quality of life includes physical characteristics of the place, such as urban fabric, street and open space network as well as socio-cultural aspect such as the sense of neighbourhood (Chapman & Larkham, 2007), increased vitality and safety, amenities and facilities. It also focuses on development vision (Ciborowski, 1982), strategy making and the role of key stakeholders in the production of space (Lin & De Meulder, 2012; Salet, 2006). Earthquake causes serious damages to the spatial forms in which economic activities and social networks are embedded. Post-disaster reconstruction and recovery should not recreate the pre-disaster vulnerabilities but aims to utilise the opportunity to build resilient communities. Policy makers need to respond quickly and effectively and hence massive development and reconstruction process is to be compressed in time and space (Olshansky et al., 2012). In post disaster situations, the management, planning, budgeting, and project implementation is expected to be much more rapid and flexible (JICA, 2013). While core fiduciary principles apply, post disaster financing is fundamentally different from the implementation of regular development projects. In nutshell, urban design for post-earthquake reconstruction emphasises strategies, guidelines and regulations, separate institutional mechanism and incentive packages.

Some specific lessons learned from various recovery projects carried out in different parts of the world would be relevant for redevelopment of earthquake affected urban areas in Nepal. First, creation of extraordinary mechanism, a separate institutional arrangement is essential for post-earthquake reconstruction. A comparative study of fourteen reconstruction programs reveals that leadership, the ability to act and knowledge of available resources, capacity of the local officials determine the success or failure of a reconstruction program (Rubin et al., 1985). Though such institutions work as a single window for donors and lenders which will reduce their burden of having to interact with multiple government agencies, however, their success depend on the nature and structure of such organisation. In India, after the Gujarat earthquake (2001), Gujarat State Disaster Management Authority (GSDMA) was set up as a statutory authority for long-term disaster management with huge budget provisions even after the completion of reconstruction work whereas Project Management Units (PMUs) were established after Maharastra earthquake (1993) and Tamil Nadu Tsunami (2004) (Thiruppugazh, 2014). The GSDMA was also able to bring together political executives and bureaucrats on the same platform. However, in Maharastra the

policy decisions remained with the political executives, implementation including procurement was delegated to the PMU. In Tamil Nadu the powers for policy decisions were retained by the government and a two-tier mechanism was created that separated procurement from implementation (ibid). Due to inadequate coordination, inter-departmental rivalry and fractured politics the 'super reconstruction agency' in the form of a special reconstruction ministry set up aftermath of Great Kanto Earthquake in Japan could not function effectively (Schencking, 2006). National Reconstruction Committee (NRC) with special power created after the 1976 Guatemalan earthquake was seen as a threat to their powers by bureaucrats and political leaders (Bates, 1982). Nonetheless, the creation of Earthquake Reconstruction and Rehabilitation Authority (ERRA) after the 8 October 2005 Earthquake in Pakistan prepared Disaster Management Plan, monitored reconstruction process and ensured community engagement in project implementation, which ultimately removed the earlier delay in recovery activities and confusion and inadequate coordination among participating agencies (UN-ESCAP, SAARC & GoN, 2015).

Second, quick drafting of reconstruction plans without understanding the dynamics of revitalisation processes is not always helpful. The reconstruction plans for the two past earthquakes (Hokkaido-Nanseioki Earthquake in July 1993 and Great Hanshin-Awaji Earthquake in January 1995) in Japan were both drafted in an extremely short period of time to meet the timeline of the national budget. Despite more than 70% of the population of the cities of Kobe-shi, Nishinomiya-shi and Ashiya-shi in Hyogo prefecture worked in the tertiary industry, mainly in personal services, restoration of infrastructure through injection of the government's heavy fund did not realise gradual return of the residents and revival of the industrial sector not only due to decline in demography but also because of the rise of competition with overseas manufacturer industries and the decline of the main shopping streets (Okada, 2011). Virtually none of the large facilities built in city centres across Japan for the revitalisation of the closed shopping districts have succeeded (ibid). Given the costly maintenance and repair accompanying these facilities, the costs will serve as a heavy burden particularly in areas with the aging population. The quick and participatory approach planning in China after the Great Wenchauan Earthquake (May 2008) has become ineffective, as those earthquake victims either have no passion to care about the planning or have not generated their opinions thoughtfully (Ying, 2009). Majority of ordinary people at that time still have not recovered from the shadow of the disaster.

Third, in disaster struck regions, livelihood support should be differentiated from restoration and reconstruction. Despite many reconstruction planning criteria formulated by China Academy of Urban Planning and Design and Sichuan Institute of Urban Planning and Design after the Great Wenchauan Earthquake, the reconstruction plans were much more of physical planning with little consideration of livelihood aspects such as job opportunities, local economy revitalisation and tourism promotion (Ying, 2009). Similar was the case for Kobe reconstruction plan, which mainly focused on physical redevelopment at neighbourhood level with little attention on social and economic needs of communities. Fourth, post disaster reconstruction decision is generally affected by five variables: (i) property ownership and parcel characteristics, (ii) sources and types of financing, (iii) effects of pre-existing plans, (iv) institutional framework, and (v) government intervention and regulatory framework (Robert, et al., 2005). As catastrophic urban disasters are extraordinarily expensive, external funding and resources for temporary and permanent housing are important prerequisites for successful recovery. The central government in Kobe and federal government as well as private insurance company in Los Angeles funded large scale infrastructure repairs, and subsequently for housing, business and individuals (ibid). Instead of distributing the central government's relief fund directly to individuals and households in Kobe, it was invested indirectly through public housing, subsidies for joint housing, assistance for construction of rental housing and small loans for business and households. As the planning standards required changes in parcel size and street width in post-construction, small plots, land ownership and tenure issues made the recovery planning more complex, complicated and time consuming in Kobe. However, establishment of neighbourhood (machizukuri) planning process and the local government's purchasing of small parcels and buildings simplified the redevelopment process. Moreover, Kobe City and Hyogo Prefecture funded consulting planners to work with local 'machizukuri' citizen organisation for coordinating between City Hall and residents, building consensus, and negotiating complex agreements. The rebuilding and retrofitting efforts required a massive mobilisation of engineers, architects and masons in the affected sites (Hausler, 2004).

Issues and problems associated with housing reconstruction Socio-cultural dimension of the residential neighbourhood

The traditional 'Newari' built form of Bhaktapur, listed in the World Heritage Site (WHS) was formed by unifying the three different 'Kirata' (pre-historic) settlements into one by placing the eight mother goddesses, 'Astamatrikas,' around them 'during the 'Malla' period (13th to 18th century) (Tiwari, no date). The 'Malla' towns were characterised by unique features – compact and dense town form with integration of open and built spaces as 'figure-ground,' building blocks of three to four storey built in a row, narrow non-axial streets and houses clustered around the courtyards and street junctions based on the social status and natural ecology (Shrestha, 2010) including balance architectural composition of buildings and monuments (Hosken, 1974). It is the socio-cultural setting (of that period) that has dictated the settlement pattern, managed the town growth and sustained the urban life for the last many centuries and finally shaped the attitudes and behaviours of the inhabitants through socio-cultural norms embedded into the local festivals and daily activities.

Open spaces in the form of courtyards, squares and pedestrian lanes in the residential neighbourhoods are often supported by community amenities such as rest house (paati), temple, well or public tap. They are used for multipurpose activities in daily life as well as in festival season including for gathering in the event of earthquake. Street layout and open spaces has not only fulfilled the functional needs but they are the shared community spaces with religious and ritual meanings. This combined with the significant places like 'chhwasa' (a place protected by a demon) and 'lachhi' (private space in front of the house allocated for public use) has added cultural meaning to the streets and public squares. Display of god and goddess images, performance of religious dance, drama and 'bhajan and kritan' (religious pray) have been carried out on 'dabali' (square platform) and 'paati.' It has provided an opportunity for interaction of private and community life to enhance social bonds (Maskey, 1982). Common life style, use of locally available materials (brick, mud, wood, etc.) and similar construction methodology have led to the formation of singular composition on building facades with little variations on building bulk, architectural style and roof-lines thereby forming unifying street scene, enhancing volumetric definition and achieving sense of enclosure for pedestrian. Though the town has been spatially and socially divided into different 'toles' (neighbourhoods) based on the caste and lineage system (Levy, 1990), use of urban design techniques in space planning, installation of 'ganesh' image and performance of rituals and celebration of festivals are the three principles that has been combined to promote harmony between people from different classes and castes across different 'toles.'

Planning and design issues

About 56% of houses was completely collapsed and another 29% has massive structural damage with 11% of the buildings sustained minor cracks at 'Jela' (Fig. 1). The corresponding figures for 'Byasi' are 71% completely collapsed, another 10% with major structural damage with 7% of minor cracks. Such heavy destruction of traditional houses in both areas is due to combination of many reasons. First, traditional houses were often constructed keeping the sun dried brick on the 'outer' layer (main façade) with mud brick 'inside' the wall. The bond between these two layers of bricks is always weak.

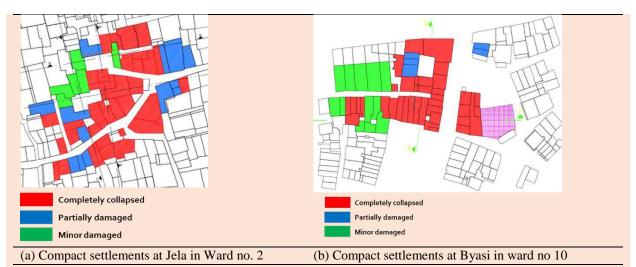


Fig.1. Level of housing damages by the 'Gorkha' earthquake – a comparison in two settlements

Second, traditional houses are vulnerable due to shallow foundation, absence of damp proof course, lack of tie at corner walls, heavy tiles with mud mortar on the roof and poor strength of building materials. Vertical division of traditional building stocks and then creation of new openings haphazardly on the load bearing front walls, provision of toilets and staircases in the divided part by destroying the part of the existing structure, and addition of habitable rooms by either converting the ground floor to a room, removing significant parts of the load bearing walls or adding new floors often of different materials, floor height and construction techniques on the top of the existing buildings have become norm when parental properties are equally divided among children. This whole process of rebuilding - formation of soft storeys, discontinuity in load transferring system, lateral stiffness and strengths resulting in torsional effect, creation of 'pounding effect' due to differences in floor and building heights, material and construction technique in adjacent buildings – has weakened the old houses of the historic core against the seismic force. Third, those collapsed houses have undergone various form of transformation. More than two third of houses at 'Jela' and 'Byasi' are more than 50 yr. old. Roof leaking, poor light and ventilation inside the room and dampness on the lower floors were the common problems faced by the inhabitants in both cases. They had carried out renovation works: addition of floors on the existing old houses, creation of door and window openings and outer plaster, through untrained masons without seeking advice from professional people. About one third of the inhabitants in both cases have hardly done any renovation work in their houses. Another issue identified in the study areas is tiny, elongated plots with small frontages (Fig. 2).

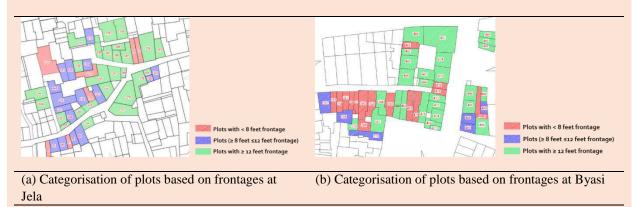


Fig.2. Irregular shaped, tiny plots with inadequate frontage for housing unit

About 18% of the plots in 'Jela' and 36% in 'Byasi' has one of the frontage less than 2.4 m (8 feet). Many of them have both frontage less than 2.4m. Layout of rooms and staircases will be extremely difficult in such plots, besides getting adequate natural light and ventilation inside the houses. Many households living in joint families (only 47% single family at 'Jela' and 31% in 'Byasi,' the rest are in joint family either with joint kitchen or separate kitchen) particularly of female members prefer to have separate housing units in post-earthquake construction. About one third of houses in the study sites have extra illegal floors beyond 35 feet (or four story) height restriction. Family members living in these illegal spaces must also be accommodated within the restricted 35 feet of building envelop in new houses.

Social problems

Social issues associated with reconstruction process are also diverse. First, multiple ownership on a single house is a common phenomenon in a 'Newari' community due to tradition of living in a joint family and social system of dividing the parental properties equally among children. In many instances, family members are having ownership on rooms located at different sides in different floors; others own lobby and staircase areas. Such ownership is often fixed on mutual understanding among family members rather than through legal documents. The worse situation is that some owners have sold their rooms (and other spaces) to the third party, other than their family members. Consensus among them in sharing spaces (rooms), style of new building and timing of construction and investment to be done in post-earthquake construction has become a daunting job. Those victims living in temporary shelters prefer to rebuild the house at the earliest possible whereas other owners having houses in other places are less interested in investing in the collapsed houses. Second, there is a conflict and debate regarding ownership over the 'common walls' between two houses, as 'Newari' houses are often seen in compact form with common walls at least in one side. In such a jointly built houses, demolition of the damaged part can also lead to destruction of the surrounding structure. Third, majority of households in both cases (75% in Jela and 61% in Byasi) do not prefer to share common staircases with their neighbours, citing the problems of ownership and space management.

Financial aspect

Issues related to finance are of twofold. First, majority of the victims in the study areas (62% at Jela and 42% at Byasi) have agriculture as their major source of income; others are depended on services such as masons, carpenters, office workers, drivers and shop owners. As the earthquake has also hampered their businesses and livelihoods they are not in a position to build their own houses by themselves without partial external support. Second, the GoN's announcement of either giving a grant of NRs. 200,000.00 (two lakh) or providing a soft loan up to NRs, 2500,000.00 (twenty five lakh) for the earthquake victims in urban areas is inadequate for housing reconstruction compared to the growing high cost of building material and labour cost. Moreover, the official procedure to get this amount through the bank on four instalment basis is not only long, tedious and still unclear but it also requires submission of many documents and approval from government agencies.

Safer and cost effective reconstruction of residential neighbourhoods

Safer and cost effective reconstruction of residential neighbourhoods is still challenging due to many reasons. First, reconstruction of the individual houses in small plots will be costly and risk. Foundation footings need to be cantilevered. Traditional materials such as brick in mud mortar and wood can be used through improved detailing but it costs a lot and requires larger wall thickness, which ultimately reduces the inner spaces. Reinforce Cement Concrete (RCC) frame structure will also be expensive than normal construction cost due to needs of raft foundation and minimum column size of 30cm X 30cm (as per National Building Code), irrespective of the span. Second, despite engineering construction, such structures will always be vulnerable not only due to the cylindrical shape of the houses but also because of the 'pounding' effects against the seismic vibration. Third, transportation of building materials and construction management of rebuilding on individual house basis will again be costly and at the same time difficult to regulate the traditional architectural features over building design and façade treatment.

Unlike in other countries, where earthquake victims are kept in temporary housing, the earthquake affected households in Bhaktapur are living in temporary shelter. Hence, building their housing units is urgent and must get the top priority in national reconstruction process. Many donor agencies are willing to support conservation of public monuments and religious structures whereas hardly any of them is ready to invest in the reconstruction of private houses. The residents of the HCA of Bhaktapur has complied both the 'Building Bylaws 2060 BS' and 'Ancient Monument Act 1956', administered by the municipality and Department of Archaeology. As a result, the municipality was able to collect huge amount from foreigners as 'tourist entry fee.' However, hardly any fraction of such amount is available when those residents are in bad need of money.

Legal and institutional framework

The legal and institutional framework formed by the GoN for reconstruction of earthquake affected areas particularly on urban housing sector is inadequate. Numerous facts confirm it. First, the National Reconstruction Authority (NRA) has been assigned huge responsibility ranging from preparation of plans (integrated housing, house pooling and relocation of vulnerable settlements) to formulation of necessary bylaws and regulations to implement them including monitoring and supervision of sites as per Earthquake Affected Infrastructure Reconstruction Act 2015 (2072 BS). However, various governmental departments under different ministries and the concerned municipalities (as per Local Self-Governance Act 1999) are also responsible for urban (re)development activities. On the top of that, numerous international non-government organisation, donor agencies and local community organisations have also been involved in reconstruction works. Hence, coordination and cooperation of NRA with these agencies to avoid duplication of works and their jurisdiction areas is the pre-requisite condition for the success. Synchronisation between the permanent government staffs and the politically nominated Chief Executive Officer (CEO) and the experts at NRA is essential. The NRA recently urged all INGOs to stop their haphazard reconstruction activities carried out without coordination. Lack of transparency in supporting earthquake victims and project expenses has becoming a crucial issue. Second, though need of sustained redevelopment on inclusive basis have been cited in the directives by the Ministry of Federal Affairs and Local Development (MoFALD) and Ministry of Urban Development (MoUD) including in the Earthquake Affected Infrastructure Reconstruction Act 2015, various activities carried out on the ground have basically focused on physical aspect with little linkages to improvements of livelihood and business activities. Also, the boosting of construction industries and building material supply is also yet to get priority. Third, the two ministries' directive clearly spelt out the concept of house pooling and urban regeneration for reconstruction of the HCA in the valley and have assigned the concerned municipalities for preparation of necessary regulations and guidelines before project implementation. However, the Infrastructure Reconstruction Act 2015 has assigned this job to NRA. None of them has prepared the said document so far. The existing legal and institutional framework is not enough to implement such integrated housing projects in the core areas. If the existing 'Ownership of Joint Apartment Act, 2056 (1997)' is applied, it requires not only a separate procedure for getting planning and building permit but also needs different provisions on building density and setback requirements. Redevelopment schemes proposed by some organisations and individual professional for the HCA are of two type: (a) new urban typology with mixed land use by destroying the earlier built form and socio-cultural setting and (b) individual house construction on isolation basis. Both of them do not address above mentioned issues of conservation, safer and cost effective redevelopment. Fourth, since Bhaktapur municipality has changed nothing in its recently revised Building Bylaws for the regulation of construction in the HCA, it is most likely that each individual will start constructing houses in their own tiny plots. Even a single house before the earthquake will be rebuilt as many independent houses, depending on the number of property division. It will have negative implications on safety, cost effectiveness and conserving the past traditional architectural features. Due to high percentage of areas in consuming in circulation space in the divided houses (and tiny plots), the probability of construction of illegal extra floors to accommodate the growing family member will be high. Fifth, still there are many confusion and contradiction on the existing regulations thereby making the law enforcement difficult. For instance, a single house divided into many parts in parental property division is allowed to rebuild new houses on those divided parts as a separate building, irrespective of its size and shape. However, another clause of the same Building Bylaws requires a minimum staircase width of 2.4m in new construction. The revised National Building Code also suggests the minimum size of 30cm X 30cm RCC column. In that case, it will be not possible to rebuild a new house in those plots having width less than 2.6m. Many plots both in 'Jela' and 'Byasi' having plots with less than 2.6m are not entitled for new construction. The Ancient Monument Preservation Act 1956 in the World Heritage Site does requires the reconstruction of traditional houses in its original form whereas the Building Bylaws allow the sub-division of such houses up to 2.4m in property division. Both the Acts need brick exposed façade, cornices at floor levels, traditional door and window and sloped roofs in rebuilding (or renovation) of houses in the HCA. However, the essence of 'newari' architecture and its quantitative aspect is hardly mentioned. As a result, these elements are placed on the building facades on ad-hoc basis with little compatible with the surrounding houses. The GoN's new directives for regulation of new construction do not allow to keep any shutter or shop on the ground floor of the residential houses, which discourages formation of lively streetscape and vibrant town. Though Bhaktapur municipality allowed the use of 23cm X 23cm RCC column for housing construction before the earthquake, the City is now confused in issuing the permit for addition of floors on such structures, as the revised Code requires bigger column size.

Key strategy and implementation technique

Conservation and recovery of the socio-cultural aspect of residential neighbourhood

An urban design approach is required to address above mentioned multiple issues. As the residential neighbourhoods in the HCA of Bhaktapur municipality are still vibrant and lively, there is nothing to 'regenerate.' Instead, such qualities must be conserved and continued in the rebuilding of housing units. As the community spaces in the form of square, courtyards and pedestrians lanes including public amenities such as temples, 'patis,' and 'dabalies' have multi-functions, besides sentimental attachment of the local residents, they must be kept in its original form. However, building fabrics which have been under transformation from time to time with the changing lifestyles and city economy are suggested for intervention to balance the essence of traditional architectural values and present day needs of the inhabitants including improving the environmental condition in the rebuilding process.

Strategy for safer and cost effective housing units

Safer and cost effective housing units at the HCA of Bhaktapur municipality can be achieved through combining small plots into one single plot for planning purpose (Fig. 3). It has multiple benefits and is a win-win situation for each households. First, sharing a common staircase among multiple households result in significant increase in habitable spaces compared to individual house construction on each plot. Such increase in inner space depends on the individual plot size and shape to be combined. While combining only two plots at 'Jela,' the habitable spaces on ground floor as well as on first (and typical) floor increases by 136% (i.e., 1.36 times) (Fig. 4a).



Fig. 3. Proposed possible housing blocks for common foundation and sharing of staircases at Jela and Byasi

This figure goes up to 171% on ground floor and 211% on each typical floor if four plots are combined into one unit for planning purpose. Similarly, about 5.7 times extra space on ground floor and 34.31% in each typical floor can be achieved at 'Byasi' while combining two plots (Fig. 4b). Upon combining four plots into one unit, as better as 10.80 times on the ground floor and 41.83% extra space can be generated. In addition to these, the circulation will be comfort and convenient and the available rooms will be of better shape and size with improved natural light and ventilation. Second, such approach results in safer and cost effective construction due to combined foundation and positioning of RCC columns (or load bearing walls) at optimum spans. Significant cost can be reduced in transporting building materials for all combined houses. Quality control during construction period will be easier. The building form itself will be more stable in terms of ground coverage and volumetric aspect compared to individual cylindrical house. Third, conservation of 'newari' architecture will be definitely easier in such single houses built on combined plots. As staircase and lobby area will be used by all households, equal contribution from each household is required. However, sharing of the extra habitable spaces will be carried out on proportional basis, taking reference of the plot size. For privacy and better circulation, those households having large plot areas can have their own small staircases inside their part.

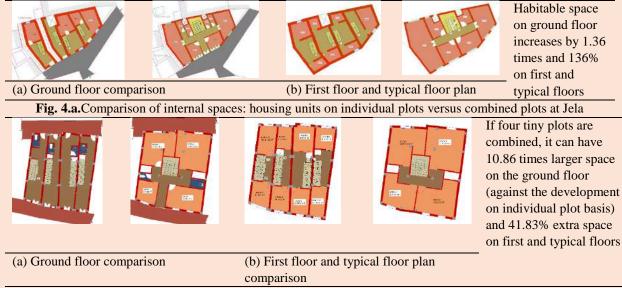


Fig. 4.b. Comparison of internal spaces: Housing units on individual plots versus combined plots at Byasi

Implementation techniques

Though majority of households in both wards during the interview time are not willing to share their properties for combined construction, nonetheless, they are expected to agree on the proposed scheme after knowing multiple benefits in terms of cost, safety and convenience. However, incentive package in the form of property tax cut, density bonus or extra Floor Area Ratio, building permit subsidises or combination of them should be designed to encourage them. Many of the households already expressed the needs of financial and technical support in rebuilding process. Bhaktapur municipality should acquire the property (land or house) of those households who are not willing to participate in the scheme even with incentive packages. All the possible funds from various sources – soft loan and grant given by the central government to earthquake victims, soft loan from the municipality through debt financing, partial funding from donor agencies (on conservation) including soft loan to be taken from Town Development Fund and other donor agencies, if possible – should be combined into a basket for investing on integrated infrastructure and skeleton frame of the housing units with outer walls. The inner partition and other detailing shall be done by the household themselves on incremental basis with their taste upon availability of money. Available cash incentives given to household even before the earthquake for new house construction confirming the traditional features as per the Ancient Monument Act and Building Bylaws

should also be collected in bulk. Finally, Bhaktapur municipality should develop urban design guidelines and link them to incentive mechanism, simplified planning and building permit system and above all coordinate with the central government and earthquake victims including NGOs, CBOs, donor agencies and academic institutions like Post Graduate Department of Urban Design and Conservation of Khwopa Engineering College for utilising their specialities in the reconstruction process.

References

- Bates, F. L. Recovery, change and development: a longitudinal study of the 1976 Guatemalan earthquake. University of Georgia, 1982, Athens.
- Bhaktapur municipality. Bhaktapur: Great Earthquake Special. *Bhaktapur Monthly Magazine*. Bhaktapur municipality, 2015. Bhaktapur.
- Chapman, D. W and Larkham, P. J. Urban design, urban quality and the quality of life: reviewing the department of the environment's urban design campaign. *Journal of Urban Design*, 4 (2), 2007, pp 211-231.
- Ciborowski, A. Physical development planning and urban design in earthquake prone areas. *Engineering Structures*. 4 (3). 1982. pp 153-160.
- Hausler, E. A. Housing Reconstruction and Retrofitting after the 2001 Kachchh, Gujarat Earthquake. 13th World Conference on Earthquake Engineering, August 1-6, 2004. Vancouver, Canada.
- Hosken, F. P. The Kathmandu Valley Towns. Weatherhill. 1974. New York.
- JICA (Japan International Cooperation Agency). The Study of Reconstruction Processes from Large-Scale Disasters: JICA's Support for Reconstruction. *Final Report*. Capital Region Comprehensive Planning Institute Co. Ltd. Regional Planning International Co. Ltd. 2013.
- Levy, R. *Mesocosm: Hinduism and the organization of a traditional city in Nepal*, Berkeley: University of California Press. 1990.
- Lin, Y. L. and De Meulder, B. A conceptual framework for the strategic urban project approach for the sustainable redevelopment of villages in the city in Guangzhou. *Habitat International*. 36. 2012. pp 380-387.
- Maskey, S. Kathmandu Upathyaka Newar Samudayale Manaune Chadparva. *Nepali Samskriti*. Nepal: Cultural Corporation. 1 (3). 1982. (in Nepali).
- Okada, Y. The Great East Japan Earthquake: lessons on reconstruction from Japan's past earthquakes. Tokyo: *Mizuho Research Institute*. Japan. 2011.
- Olshansky, R. B., Hopkins, L. D, Johnson, L. A. Disaster recovery: processes compressed in time. *Natural Hazards Review.* 13 (3). 2012. pp. 173-178.
- Robert, B. Olshansky, Laurie A. Johnson, and Kenneth C. *Topping. Opportunity in Chaos. Rebuilding After the 1994 Northridge and 1995 Kobe Earthquakes.* Department of Urban and Regional Planning, University of Illinois, Urbana-Champaign, IL, Laurie Johnson Consulting, Research, San Francisco, CA. 2005.
- Rubin CB, Saperstein MD, Barbee DG. Community recovery from a major natural disaster. *Monogrpah no.* 41. Institute of Behavioral Science, University of Colorado, Boulder, 1985.
- Salet, W. *Framing strategic urban projects*. In W. Salet & E. Gualini (Eds). Framing strategic urban projects: learning from current experiences in European urban regions. Rutledge. 2006. pp 3-20.
- Schencking, J. C. Catastrophe, opportunism, contestation: the fractured politics of reconstructing. Tokyo following the Great Kanto earthquake of 1923. *Modern Asian Study*. 40 (4). 2006. pp. 833-873.
- Shrestha, B. K. Housing provision in the Kathmandu Valley: Public agency and private sector initiation. *Urbani izziv.* 21 (2). 2010. pp 85-95.
- Thiruppugazh, V. *Post-Disaster Reconstruction and Institutional Mechanisms for Risk Reduction: A Comparative Study of Three Disasters in India in Disaster Recovery Used or Misused Development Opportunity*, Shaw, R (Eds). 2014. XIII. Springer at http://www.springer.com/978-4-431-54254-4 (accessed on 2nd Feb. 2016).
- Tiwari, S. R. Bhadgaon- the Structural Changes Over History. *CARD newsletter no. 1*. Institute of Engineering, Pulchowk, Nepal, no date.

- UN: ESCAPE (United Nations Economic and Social Commission for Asia and the Pacific), SAARC and GON (Government of Nepal). *Regional Earthquake Recovery Dialogue for Building Back Better*. Kathmandu, Nepal. 2015.
- Waterman, T. & Wall, E. Basics landscape architecture 01: Urban design, Switzerland: AVA Publishing, 2009.
- Ying, S. Post-Earthquake Reconstruction: Towards a much more Participatory Planning. *Theoretical and Empirical Researchers in Urban Management*. Special Number 1S/April 2009: Urban Issues in Asia. CCASP: TERUM, 2009.

Post-Earthquake Housing Reconstruction in Rural Nepal: Strengths and Weaknesses

Bijaya K. SHRESTHA

Abstract

Caritas Nepal (CN) with financial support from Caritas Internationalis has been implementing shelter project under Nepal Earthquake Recovery Program (NERP) in three districts namely Dolakha, Sindhupalchowk and Kavrepalanchowk in coordination with National Reconstruction Authority (NRA), local governments (VDCs and Gaupalikas) and communities. Integrating with livelihood, water, sanitation and hygiene (WASH) and protection and psychosocial components of NERP, the shelter project has three interlinked components: capacity building, grant and technical support and cash for work. Innovative project concept design, formation of different committees at site, village, and district levels through mobilisation of local residents and CN's effective coordination between beneficiaries and government agencies have resulted in good progress in safer house construction. However, failure to consider the shelter project at settlement level and adaptation of pre-designed housing models have numerous negative consequences - demise of vernacular architecture and townscape, degradation on family and social bonding due to distribution of family members into different house units, reduction of family income from farm lands and above all formation of non-functional housing units. Consideration of social aspects of family and future needs, local architectural character and protection of community spaces through a holistic urban design approach is recommended for future shelter program of such scale. A mechanism is to be developed before the closure of the program for effective utilization of community institutions and their capability and networking in maintenance of public infrastructure and construction of safer houses in future.

Keywords: Shelter project, Caritas Nepal, Gorkha earthquake, capacity building, fund and technical support

Contextual background, study objectives and methodology

The Gorkha earthquake of 25th April 2015 with the strike of M7.8 rector scale together with four major aftershocks of greater than 6 rector scale, with M7.3 on 12th May 2015 caused total death of 8,898 person and injured 22,309 person in Nepal (NDRR, 2015). Millions of people became homeless. Numerous buildings and monuments were either completely collapsed or damaged; others have developed cracks on walls and roofs. Economic losses has been estimated as high as NRs. 706 billion (US\$ 7 billion) (NPC, 2015). Private sector lost has been calculated as NRs. 540,362 million (76%) compared to public sector loss of NRs.166,100 million (24%) (ibid). Social sector loss accounts 58% of total loss and housing sector alone covers 86% of social sector loss (ibid). Around 508,724 houses were destroyed and another 270,000 were damaged. The impact was greatest in rural and remote areas, where the earthquake destroyed communities' livelihoods and basic infrastructure (NRA, 2016).

For sustainable recovery and reconstruction, the government of Nepal (GON) has adopted 'top-down' mechanism by establishing a powerful National Reconstruction Authority (NRA) at the center with central and district level project implementation units. Post-Disaster Recovery Framework (PDRF) was prepared with a recovery vision of 'establishment of well-planned, resilient settlements and a prosperous society.' 'Owner-driven' approach has been adopted by giving choices to owners themselves for reconstruction with their own resources. They are provided financial and technical assistance so that people can rebuild safer permanent shelters as early as possible. NRA has been implementing reconstruction works through government's various ministries and departments in coordination with public, private, non-government and community organizations, international donors, political parties and civic society.

Nearly after four years of the earthquake, varying degree of progress has been seen in post-earthquake reconstruction works, implemented in different modality in urban and rural areas. Among them, works done by Caritas Nepal (CN) under Nepal Earthquake Recovery Program (NERP) in earthquake hit villages are comprehensive and context-specific approach under a participatory process. Shelter project

under NERP covers 4,825 households for housing reconstruction with housing grants and technical support. Additional 3,000 households receive only technical support. CN has made a notable endeavour to support 13 villages of Dolakha, Sindhupalchowk and Kavrepalanchowk for shelter reconstruction. This paper aims to review the shelter project¹ only focusing housing reconstruction carried out by CN in three districts. It has three objectives. First, it elaborates shelter project within Nepal Earthquake Recovery Program (NERP) and then analyses its project planning and implementation mechanism. Second, it identifies various strengths and weaknesses of the housing reconstruction works. Third and last, it draws a conclusion and proposes some key recommendations.

The study methodology combines different techniques and uses both qualitative and quantitative data. Numerous reports associated with NERP and various documents related to the shelter project were critically reviewed to understand project planning, background, objectives and implementation techniques. Construction sites were visited to check ongoing works and to observe completed houses. Beneficiaries and trained masons were consulted. Discussion was also done with technical staffs of CN and NRA, and chairpersons of the participating wards. Before visiting the sites, staffs from the central office of CN briefed on various activities of the shelter project and work progress.

Planning and implementation mechanism of the shelter project

While doing significant relief work, CN undertook post disaster need assessment study and formulated NERP for the period of three years. This program in accordance with GON's post-disaster need assessment policies and guidelines was also recommend by CN's stakeholders meetings at village and district levels. CN has committed to bring fund of NRs. 1,561,803,203.00 from Caritas internationalis for shelter project. It is one of the top contributors to post-earthquake reconstruction in Nepal, both financially and in terms of the number of staff assigned to earthquake response and community development projects. The main goal of shelter project of NERP is to ensure earthquake affected communities rebuild safer and dignified lives. It enables people of Nepal who were most affected by the Gorkha earthquake to rebuild their houses, restore access to safe water and sanitation facilities, restore livelihoods and enhance their resilient to future disasters. To fulfil this goal, the project has set three interrelated goals:

- (a) to build capacity of households and to mobilize them for construction of earthquake resistant houses by utilizing local resources;
- (b) to provide fund and technical support as per NRA guidelines for helping earthquake victims in constructing earthquake resistant houses; and
- (c) to provide cash for work to households for improving community infrastructure as part of developing model villages.

The shelter project is grouped into two parts: 4,769 households receiving full shelter package linking to water, sanitation and hygiene (WASH), livelihood and protection and psychosocial parts whereas 3,536 households get only technical support with livelihood and protection (Table 1).

Table 1 Shelter project in different locations of three districts

District	Location	Shelter full po	ackage, WASH,	Shelter techn	nical support,
		Livelihood,	Protection &	Livelihood and	Protection
		Psychosocial			
		Households	Population	Households	Population
		(HHs)		(HHs)	
0 4 •	Orange, Bigu - 2 Orange, Bigu - 3	565	2801		
D B	Orange, Bigu - 3	759	3762		

	Sailung – 6			550	2,726
	Sailung - 7			580	2,875
	Total	1,324	6,563	1,130	5,601
	Kalika, Sunkoshi -3	656	3252		
Sindhupal chowk	Thokarpa, Sunkoshi -1 and 2	1178	5839		
lhu *k	Sunkhani, Sunkoshi-5			771	3822
Sindhu chowk	Yamunda, Sunkoshi - 4			473	2345
<u> </u>	Total	1,834	9,091	1,244	6,167
	Chandenimandan, Mandan	1065	5279		_
po	Deupur - 10				
anc	Balthali, Panauti -11	546	2706		
sa la	Sanowanthali, Chaurideurali -1		277	1,373	
Kavrepalancho wk	Nagregagarche, Chaurideurali - 2			389	1,928
Kav wk	Majhifeda, Chaurideurali -3			498	2,469
<u>×</u> ×	Total	1,611	7,985	1,162	5,770
	Grand total	4,769	23,639	3,536	17,538

Source: Caritas Nepal, 2018

CN has adapted GON's owner-driven for house construction in communities with the slogan 'Let us build safer house ourselves' (Surakshit Awas Afain Banau). The shelter project has three interrelated activities namely empowering and capacity building of community members, funding and technical support and cash for work program (Fig. 1). They have been linked with other sectors — WASH, livelihood and protection and psychosocial support. All these activities are carried out in accordance with NRA's policies and guidelines ensuring coordination with NRA and Department of Urban Development and Building Construction (DUDBC)'s district office and Social Welfare Council (SWC).

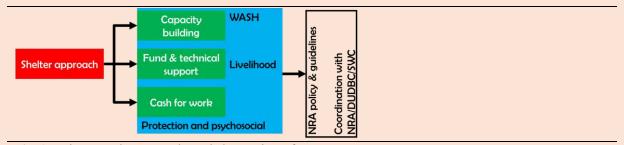


Fig. 1 Caritas Nepal's approach on shelter project of NERP

In the planning phase, CN prepared a 'logical result framework' (LRF) with clear project objectives, defined 'objectively verifiable indicators' of achievements, identified 'means of verification' and outlined various risks and assumptions for different objectives, results expected and activities proposed (Fig. 2). 'Activities' are the main elements of project component which produce the 'results.' 'Results' are the deliverables through which the 'objectives' are achieved. Fulfilment of 'objectives' leads to achieve the main goal. The horizontal rows represent three objectives, expected results and proposed activities with prescribed set of indicators and means of verification for each row. Vertical columns represent three objectives set for shelter project only.

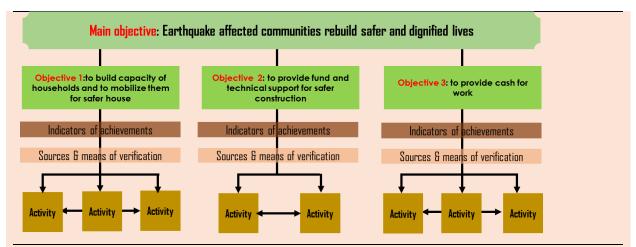


Fig. 2 Simplified form of logical result framework prepared for Shelter project

To build capacity of households and to mobilize them for safer house reconstruction' (objective I), various activities have been successfully completed. Against the target of training altogether 400 no. of masons in three earthquake affected districts, CN has already trained 729 masons (25 female) through 7 days program and 86% of those trained masons have been working full time in construction of safer houses (Caritas Nepal and Caritas Internationalis, 2018) (Fig. 3). About 250 shelter groups have been formed in 13 locations (ibid). So far 7,300 households have been oriented towards earthquake resistant shelter construction using local materials such as stone, mud, wood and bricks. For effective orientation, different committees of beneficiaries were formed: shelter group with 20-35 households, community reconstruction committee with 7-9 households and advisory committee with 11 households in three districts (Fig. 3). At least one dozen of demonstration houses have been built for the most vulnerable families in three districts (Fig. 3). Information, education and communication (IEC) materials on earthquake safer construction were also developed. It distributed 8,000 piece of one type of brochures and different kinds of posters in the three districts by June 2017 (Caritas Nepal, 2017).

There has been completion of house construction for vulnerable families: 321 out of 402 single women and 69 out of 75 households with disability. As of July 2018, 4,682 persons received the 1st tranche distribution of NRs. 50,000.00 and 4,456 households got 2nd tranche disbursement (NRs. 150,000.00). Similarly, 3,434 households have taken the last tranche of NRs. 100,000. Also, 3,083 household in Kavrepalnchowk and Sindhupalchowk and 1,249 households in Dolakha have received extra NRs. 50,000 as transportation support. Though some small community development works were carried out in the initial stage of project implementation, it was abandoned due to limitation of the budget. Its budget was transferred into housing grant support, which was increased from NRs. 200,000.00 to NRs. 300,000.00 as per government's decision.



Trained persons leading construction work in Dolakha, Sindhupalchowk and Kavrepalanchow







Shelter group meeting in Kavrepalanchowk district







Demonstration houses for most vulnerable families in Dolakha, Sindhupalchowk and Kavrepalanchowk

Fig. 3 Activities associated with training, community orientation and construction of demonstration houses

With all these activities, significant progress is seen in housing reconstruction works (Table 2). Among 4,778 enrolled households, 4,530 (95%) households started house construction and 3,590 (76%) already completed constructing earthquake resistance house. In Orange, Bigu-2, 95% of the enrolled households have completed their new houses whereas 82% of the targeted household have built new houses in Bulung, Bigu-3 of Dolakha district. In the case of Sindhupalchowk, 66% of shelter construction is done in Kalika Sunkoshi-3 whereas this figure is 52% in the case of Thokarpa Sunkoshi-1 and 2. Shelter construction work is somehow slow in Kavrepalanchowk district: 40% completion in Candenimandan Mandan Deupur -10 and only 35% in the case of Balthali-Panauti 11. Most of the households in these locations have alternative house and businesses in other parts of Nepal and showed less enthusiasm in constructing their damaged structures.

Table 2 Status of house construction in different districts

S	Village/	Shelter p	rogress		S	Village/	Shelter progress		
N	Municipali	Enrolle	Construct	Complete	N	municipality	Enrolle	Construct	Complete
	ty	dHH	ed units	d units			d HH	ed units	d units
				(%)					(%)
Do	olakha distric	t			Ka	vrepalanchowk d	istrict		
1	Orang,	565	537	95%	5	Candenimanda	1035	410	40%
	Bigu-2					n, Mandan			
						Deupur-10			
2	Bulung,	734	600	82%	6	Balthali,	520	183	35%
	Bigu-3					Panauti-11			
Sir	ndhupalchow	k							
3	Kalika,	655	435	66%					
	Sunkoshi-3								
4	Thokarpa,	1,171	610	52%					
	Sunkoshi-1								
	& 2								
NT 4	0/ 6.1			1		. 1 11 1 1	1 11		111 4.600

Note: % of house constructed calculated is out of the total enrolled household number in each village. 4680 households have been enrolled and Caritas Nepal will still support additional 145 households if grievances are approved. In this way, Caritas Nepal will support a total of 4,825 households.

Strengths and weaknesses of post-earthquake housing reconstruction Strengths of the shelter project

Integrated and innovative project concept

The concept of shelter project is innovative and integrated. Various activities are systematically coordinated: first orienting and educating the beneficiaries, then changing their mind-sets and behaviours and finally engaging them for safer construction of their houses. Improvement of access road and distribution of poly tanks for storage of water in some location under 'cash for work' activity have facilitated construction work. Many communities have done labour sharing (parma system) to help each other construct houses. The families and communities have worked together to access resources such as tone, bricks, wood, cement, iron rods, and water for construction of the houses. Construction of demo houses has been found effective educating communities over earthquake resistant construction. Integration of shelter project with livelihood, WASH and Protection and Psycho-social support means the earthquake victims get both safer houses and dignified lives. CN has not only mobilized huge amount of fund but it was also able to convenience NRA and SWC in implementing integrated project.

Combined technical and financial support through mobilisation of local people

CN has mobilised its staffs and local residents by forming committees at different levels (Table 3). In each district, it has mobilised at least 21 staffs: 2 senior engineers at project management unit, 1 district shelter coordinator, 8 assistant junior civil engineers and 10 social mobiliser. Acknowledging the need of proper social mobilisation and local leadership in the project, CN appointed local people as VDC coordinators and 5 local mobilisers in each site. Local residents' familiarity of the local geography, their ability to convey earthquake victims by speaking local language, and their knowledge of vulnerable households were essential for effective implementation of the project. Local shelter committees formed in each neighborhoods met regularly to ensure availability of construction materials, water and human resources. These committees have also encouraged people to share labour to help each other build houses. Labor sharing in Orang and Bulung, and Chandenimandan has reduced at least 1/5 to 1/4 of the housing cost.

Table 3 Formation of community reconstruction committees at different levels

Committees	Shelter group	Community reconstruction committee (CRC)	Advisory committee
No. of participants	20-35 households	7-9 households	11 households
No. of meeting	149	54	6
Frequency of meeting	Monthly	Quarterly	Quarterly
Approach & level of	Participatory group	Ward level	Village level
meeting			

Source: Caritas Nepal, Head office, 2018

CN's technical team has supported beneficiaries in many ways. The beneficiaries get suggestion in selecting appropriate building type design and its tentative cost estimate. Once it is decided, then the team helped in layout of foundation and construction supervision particularly at foundation, damp proof course (DPC) and superstructure including roofing ensuring timely completion with quality work. Supports also include in model house construction, masons training and individual guidance.

The social mobilisers have visited door to door level of beneficiaries to aware them of NRA's policies and guidelines, earthquake safer construction and CN's roles. They have been supporting in filling up of the grant application forms at different stages and taking those documents to various government agencies including NRA's district office for necessary approvals. Once all these formalities are completed, CN transfers the instalment amount to beneficiaries' accounts and informs to the beneficiaries. As a result, they are able to receive payment of each tranche without any problem. In this way, communities are able to build safer houses using local construction materials and human resources.

Bridging between earthquake victims and government agencies

CN has been coordinating between government agencies and earthquake victims in various activities at different levels. Coordination is required empowering local communities and capacity building through different trainings, orientations and construction of demonstration houses. Grant distribution to beneficiaries in time without any hassle is possible only through effective coordination with NRA and DDC office in each district. Understanding among beneficiaries through facilitation from CN is required for effective use of 'parma' (sharing labor) system. CN also managed coordination with government line agencies, especially the NRA and SWC, both at national level and within the districts and villages.

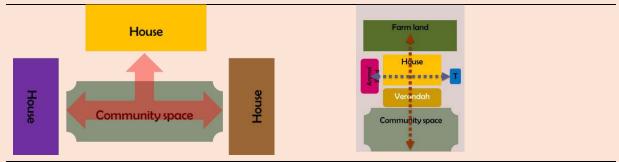
Numerous outcomes as a result of various activities carried out are able to bring tangible changes at different levels. Beneficiaries have gained skills and knowledge on earthquake safer construction. Economically weak family and single women were benefitted from the project. Behaviour changes can be seen among the trained masons, engineers, local leaders and households. Trained beneficiaries have acted as 'change agents' by transferring their knowledge and skills to their neighbourhoods and communities. During site visits and meetings, members of different committees have developed strong bonds among themselves. Members of social institutions have developed a network with government officials working at local and district levels, local leaders and CN. Trained masons have developed network with masons from neighbouring districts.

The livelihood component of NERP trained 10,000 persons to improve their livelihoods. Each household was given choice to select support either on agriculture or livestock. Material support (cash or kind) and training were given them. Around 6,047 households were benefitted through established 8 cooperatives. About 3,062 households have improved access to safe and hygienic water from 49 drinking water system. Under protection project, school child club members were trained and different able persons got disability cards.

Weaknesses of the shelter project

Owner driver approach in a single house vs community driven strategy at settlement scale

Pre-earthquake houses in these settlements were unique and reflect the socio-cultural setting of communities. Houses were clustered around community spaces (Fig. 4) and those community spaces (either public or private ownership) linked clusters of settlements. Semi-covered veranda was the family gathering place and working area, which also acted as a buffer space between public realm (community space) and private life inside the house. Housing in the rural setting was not limited to the house alone but it also comprised of other units such as toilet block, animal shed and storage. The front community space and backside farm land was also part and partial of housing typology. This setting was also the outcome of agriculture base society of village people and fits on their lifestyles.



Housing units connected by community space

Housing unit with animal shed, toilet, farm land

Fig. 4 Features of houses in villages of three districts

Houses were generally two story plus attic space on the top (Fig. 5). Veranda on the ground floor and balcony on the first floor with sloped slate roofs represented vernacular architecture. Local building materials and construction technology were predominated. Interior spaces of the ground floor was often

divided by only wooden posts thereby creating larger flexible spaces for different uses in different time. It allows women working in the kitchen observe their children and gossip with other family members living nearby spaces. It had strengthened family bond among members of joint family system.





Pre-earthquake houses with balcony and veranda

Newly built house without balcony and veranda





Pre earthquake unit with temporary spaces

Newly built unit with rigid space

Fig. 5 Newly built houses different from pre-earthquake housing units


However, the adapted reconstruction approach focused structural safety of individual house only rather than considering community at settlement scale. The government has prepared ready-made design catalogue for rural areas and the earthquake victims have to select out of them. Such provision has failed to acknowledge salient features of community spaces, socialization patterns, lifestyle of the inhabitants and local climate and mountain topography. Most of the newly built houses do not have veranda on the ground and balcony on the first floor, which are necessary for socialization and drying out agriculture product. Replacing the locally available slates or thatched roofs by corrugated galvanized iron (CGI) sheets has negative consequences. Occupants have felt cold under CGI in winter and noisy during rainy season.

A single big house has been replaced by many single story (two rooms) units scattered around the farm land. The earlier joint family system is forced to disintegrate and family members are dispersed into two or three units. Two units are not sufficient for daily living. Conversion of earlier temporary shelters into animal shed or kitchen has changed the earlier socialization pattern and linkages of different hierarchy of spaces. It has resulted in close proximity of kitchen, toilet and animal shed thereby impacting on family health and hygiene. Family income has also been reduced due to occupation of earlier farm lands by different small housing units.

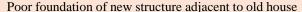
Inadequate detailing and future expansion

Some of the newly built houses have inadequate detailing for safer construction (Fig. 6). They have failed to appraise site condition fully. Few houses built along the edge of the ridge in Balthali are vulnerable to land slide. Other houses constructed adjacent to the existing stone masonry structure has problem in foundation layout. Attaching two structures of different mass and construction technology each other is vulnerable to 'pounding effect' during earthquake shaking. Some of newly built houses lack bracing

between wooden battens below CGI sheets in the roofs. Wooden ties between flooring and stone masonry are also missing in few houses in Bulung and Balthali.



Vulnerable site on sloped area







Lack of wooden bracing in roof

Lack of wooden lock between floor stone masonry

Fig. 6 Inadequate consideration of site and detailing of structure

Conclusion and recommendations

The concept design and implementation modality of shelter project of NERP implemented by Caritas Nepal in three earthquake affected districts (Dolakha, Sindhupalchowk and Kavrepalanchowk) has been found innovative. This single project of three year implemenation period has combined both theory and practice. Its various activities include public awareness, capacity building through training and orientation and application of those knowledge and skill through construction of safer houses. Shelter project has been integrated with other themes for sustainbale development. Local people has been mobilised and various committees have been formed at site, VDC and district levels. Caritas Nepal has been acting as a coordinating agent between beneficiaries and government agencies particuarly NRA and local government. As a result, the work progress has been found satisfactory. However, adaptation of 'owner driven approach,' relying on ready-made design of houses and above all failure to consider post-earthquake housing reconstruction work at settlement level has constrained the strengths of the project. The following recommendations have been suggested.

Safer and prosporous community building rather than focus on individual house

While implementing shelter project of such project in future, the strategy should consider wider areas at settlement scale with integrated infrastructure. Community driven approach is recommended against owner driven process. With such strategy conservation of vernacular architecture and townscape is possible by incorporating present day needs amenities. This is an opportunity too to rectify the past mistakes in planning and building construction. Engagement of urban designer is essential.

Long term sustainbaility: capacity buildings of social institutions and trained masons

For long term sustainability, the formed community institutions and their networking with local governments and Caritas Nepal should be continued. This together with the beneficiaries skills and knowledge should be utilsed for mainteance and operation of community infrastructure and individual

houses as well as for future earthquake safer construction by developing a mechanism at local level before closing the project in 2019.

Improvement of detailing by mobilising senior staffs in the sites

Some of the defected construction detailing found in the site visit should be rectified by mobilizing senior technical persons before closing of the program. Such technical auditing should also trained the staffs and beneficiaries involved in the construction. Systematic documentation of project: planning, design and execution is essential as a knwoledge which should be disseminated through publications for larger mass.

References

- Caritas Nepal (2018). Report on Nepal Earthquake Recovery Program: Shelter, Power point presentation by Caritas Nepal on June 2018 at https://www.caritasnepal.org/related-to/Publication/
- Caritas Nepal and Caritas Internationalis (2018). Achievement, Good Practices and Case Studies of Nepal Earthquake Recovery Program (NERP). Rising from the rubble. A testament of the resilient spirit of earthquake affected Nepali people and communities. (https://www.caritasnepal.org/related-to/Publication/)
- Caritas Nepal (2017). Shelter Construction Support to Earthquake Affected Households for Existing Six VDCs in 3 Districts (Shelter Section). Nepal Earthquake Recivery Program. Document submitted to Social Welfare Council, Lainchour, Kathmandu Nepal for the time period of 3rd June 2016 to 2nd June 2017 (unpublished document).
- Caritas Nepal (2016). Annual Report 2016 at https://www.caritasnepal.org/related-to/Annual_Report/NDRR (Nepal Disaster Risk Reduction Portal). (2015). Situation Report of Earthquake 2015. Government of Nepal in http://www.drrportal.gov.np/home.
- NPC (National Planning Commission) (2015). Nepal Earthquake 2015. Post Disaster Need Assessment. Vol. B. Sector Report. Government of Nepal. Kathmandu, Nepal
- NRA (National Reconstruction Authority) (2018). Government of Nepal. National Reconstruction Authority. Reconstruction update at http://nra.gov.np/en/content/pres/0
- NRA (National Reconstruction Authority). (2016). Rebuilding Nepal. Build Back Better. NRA Newsletter. Oct 2016 Jan 2017. Nepal Reconstruction Authority. Government of Nepal in http://nra.gov.np/uploads/docs/84LdZ2BkQ8161026092851.pdg

Day 3: municipal planning and urban design implementation techniques

Module: Urban design guidelines and incentive mechanism (D3M1)

What Are Incentives?

An incentive is an encouragement or motivation to change behavior or practice and/or a reward for improved performance. In the context of reducing disaster risk in urban areas, an incentive is any inducement offered to stakeholders to take action to reduce exposure and vulnerability to natural hazards in a city. Incentives typically operate on the principle that actions that exceed the minimum level of compliance—or "business as usual"—are rewarded with a bonus which may increase as the level of performance improves. The promise of the bonus—or reward—provides an incentive to act. Depending on the context, the bonus or reward may be awarded before or after the action has been taken. In environments in which the basic level of compliance is not the norm, stakeholders may require the reward to enable them to act. Incentives typically fall into one of two categories: financial incentives or nonfinancial incentives.

Financial

Financial incentives offer a monetary reward for a change in behavior or practice, and/or improved performance. Examples of financial incentives include the following:

- Grants: intergovernmental, or government to person or company
- Personal or company tax credits
- Personal or company tax rebates
- Subsidies
- Discounts: on prices or insurance premiums
- Conditional cash transfers or vouchers
- Bonds and sureties
- · Access to concessional loans or credit
- Rebates on fees for development approvals and services

The case studies suggest that the financial incentives most frequently used to incentivize stakeholders on wider urban development-related issues—and most familiar to city governments—are grants, company tax credits and company tax rebates (when targeted at large businesses), subsidies, discounts, and conditional cash transfers (when targeted at households). The existing use of these incentives and the familiarity this suggests present an opportunity to cities considering the use of incentives to reduce disaster risk. However, the use of financial incentives to motivate urban stakeholders to act to reduce exposure and vulnerability to hazards remains limited and depends on the capacity and capability of the institutional environment.

Example of Financial Incentive Supporting Disaster Risk Reduction in Naga City, Philippines

The Performance Challenge Fund is an incentive program to promote good governance among local governments in the Philippines. Administered by the Department of the Interior and Local Government, the Performance Challenge Fund provides grant funding for projects that are geared toward the attainment of the Millennium Development Goals that promote local economic development, and that support climate change adaptation and disaster risk reduction. Naga City has received P2.946 million (\$64,000) from the fund to implement a project entitled Lined Canal Project at Concepcion Pequena, Naga City. The construction of the lined canal will help reduce flooding in the local area. While the grants provided through the Performance Challenge Fund are not adequate to fund large-scale

infrastructure, they can act as a catalyst to demonstrate disaster risk reduction investments and/or act as supplementary financing to strengthen disaster resilience of larger projects. Source: EMI. 2015.

Disincentives and a Perverse Incentive in the Kathmandu Valley, Nepal

In the Kathmandu Valley, a series of incentives exist for owners of homes in historic core areas (including World Heritage sites). The Department of Archaeology offers a 50% discount on the purchase of timber and 10% of the cost of cornice design. The relevant municipality offers reimbursement of a significant portion of the costs required for maintaining brick facades and timber door and window frames, and exemption from house and land taxes. To qualify, renovation or construction works need to follow building bylaws. The long bureaucratic process to obtain these incentives and the quantum of the benefits are disincentives to eligible homeowners. In addition, these incentives have created a perverse incentive to demolish traditional houses in favor of new construction. The majority of new structures have ignored many bylaws. Failure to punish those that demolish traditional houses has also encouraged others to develop two set of drawings: one for submission to the municipality to obtain a building permit and another for the construction of houses on the site.

Source: Parajuli, Y.K. and Shrestha B.K.(2015)

Capability and Capacity of City Governments In Using Incentives

In Naga City, Philippines, there is capability and capacity in the use of incentives focused on economic development and poverty reduction. While city government officials may be less familiar with the use of incentives for disaster risk reduction, this existing capability in the use of incentives for economic development and poverty reduction is likely to be relevant.

In Putting Policy into Practice

In Da Nang, Viet Nam, the city's efforts to minimize delays to investment proposal reviews and detailed site planning requirements put pressure on the city's Urban Planning Institute, which helps investors prepare detailed site plans. The limited capacity of the institute constrains its ability to respond to investors in a timely fashion. This can result in implementation getting ahead of detailed site planning.

In Disaster-Resilient Construction

In the Kathmandu Valley, Nepal, recipients of the national government's Minimum Conditions and Performance Measures grants have provided training in earthquake-resilient construction to municipal engineers. This training has strengthened the knowledge of earthquake-resistant construction in the Kathmandu Valley.

Source: EMI. 2015; ISET. 2015; Y.K. Parajuli and B.K. Shrestha. 2015.

Nhu Pukhu [New Pond] Revitalization at Lagankhel Bus Park, Ward No. 5 of Lalitpur Metropolitan City

Bijaya K. Shrestha, Ph.D. MUD. B. Arch.

Overview

Nhu Pukhu (new pokhari) located at Lagankhel Bus Park in ward no. 5 of Lalitpur Metropolitan City (LMC) is believed to be built during Malla period. Centrally located near the present Lagankhel Bus Park, this traditional pond is not easily visible as it has been circled by buildings from three sides. With growing concern on conservation of cultural heritages among citizens and after resuming the city office by elected representatives, there is a growing concern for need of revitalization of this pond. With initiation of locally elected representatives of ward no. 5 and local business group, an information gathering took place in August 2018 for redevelopment of the pond. The main aim of this study is to prepare a master plan for revitalization of 'Nhu Pukhu' of Lagankhel, Laliptur. The specific objectives are as follows.

- (a) to carry out contextual study and historical values of the pond;
- (b) to establish urban design principles;
- (c) to prepare master plan along with detailing for the first phase of work;
- (d) to prepare tentative cost estimate, make supervision of phase-I work and to support users' committee.

Immediate surroundings of Nhu Pukhu

'Nhu Pukhu' (New Pond) measuring 110.2 m X 84.5 m (approximately) is at present enclosed from three sides with built structure. Only the west side is fronting to the street. Local vegetable market and nursery act as the northern edge whereas there is a brick boundary wall of Nepal Electricity Authority Office on the south side. The eastern edge of the pond is being occupied by shops with ward office (ward no. 5) along the east side and office buildings (such as hospitals and District Court House) across the road. Immediate land use on the north side of the pond constitutes commercial activities and on the west side is commercial and institutional activities. The water body itself is dirty. Boundary of the pond is not clearly visible and steps around water body are uneven. There is no clear cut boundary of water body and steps around the water body.

Setting urban design principles

After contextual study of the site and cleaning of the debris from water and around the peripheral area including series of consultation with various stakeholders, some important urban design principles were established before preparing master plan for revitalization of the pond (Table 1). It has basically three principles. First, the historical evidence or reminisces available in the pond especially the width and height of the stepping on the south side should be retained wherever possible. Moreover, the original water edge has also been to be protected by removing the debris from water body on the west side. Second, the revitalization of the pond should also create a meaningful and responsive public spaces for multiple activities for different age groups and communities. Such diverse activities help to attract communities from different places and allow them to engage around the water body. Third, the whole process should be cost-effectiveness and it should use maximum local available local material (stone). Moreover, traditional building materials (bricks and stones) and construction technology would be used and promoted.

Table 1 Established urban design principles for revitalisation of Nhu Pukhu

Retain historical evidence/reminisces wherever possible

Create a meaningful/responsive public space with activities/facilities to attract and engage people (value added activities)

Cost effective design and detailing and incremental/phase wise construction

Historical values can be retained and promoted in three different ways in this project. It can be incorporated into planning and designing of public spaces, in selecting building materials and defining construction technology to be adopted. Responsive public spaces can be achieved through combination of many things. Variety of spaces need to be created for diverse activities associated with public spaces (with free access), disaster management perspective, ecological conservation point of view and contemporary usages. Cost effectiveness can be achieved through balancing cutting and filling materials, use of natural elements as building materials (bricks and stones) and reusing the available materials in the site.

Urban design approach and concept development

Based on the established urban design principles, the date and information collected are analyzed qualitative as well as quantitatively before taking further decisions for concept development and detailing. There has been permanent encroachment of pond areas on the north and east sides which can not be regained (Fig. 1).

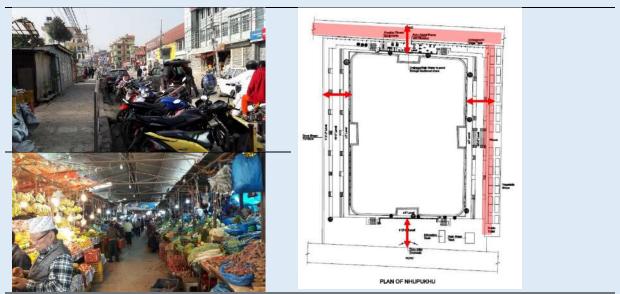


Fig. 1 Encroachment of pond's spaces on north and east sides

Only on the south and east side, there have been larger spaces around the water body. If the cross sectional width existed at present on south side is drawn around all sides, then half of the streets on west sides should be within the pond and the existing nursery and vegetable markets on the north side were built on the pond's space. Though there exist single story shed and ward office, then can be removed when necessary, as their ownership lies to Lalitpur metropolitan city. Hence, the first position made is to retain the original position and height and width of steps on the south side of the pond only. Thought there are adequate set back of the pond on east side, continuation of stepping of the south side towards east is not possible due to variation in levels on the setback on east side.

In order to retain the remaining evidence of the historical pond of Nhu Pukhu, the original edges of water body is identified by removing about 2' of debris from water body on the west side. While studying similar size of ponds in other parts of Kathmandu valley, it has been revealed that most of the ponds do

have platform in all four directions projected towards the water body from the central point, which was also found at Nhu Pukhu. So, this central platform will be restored in all direction in the master plan. The stepping spaces around the water body in all sides are being filled up with debris dumped in the past. Stone retaining walls were built on the east and west sides without any foundations. The inclined sloped walls at different elevations on all sides has functional meaning as it ensures maximum rain water collection. Similar detailing has also been found at Bhajya Pukhu (with similar purpose) in Bhaktapur. Thus, the bowl shaped profile of Nhu Pukhu will be conserved (Fig. 2). As mentioned earlier, the water's edges and profile of stepping on south sides will be retained in their original shape and size. As the setback of pond around water body will not be uniform in all four direction, it is decided to maintain the balance of space and activities across both horizontal and vertical axes through asymmetrical means.

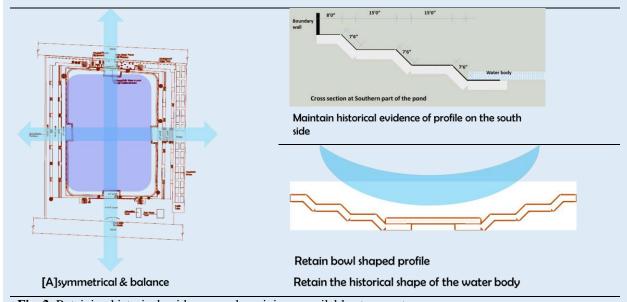


Fig. 2. Retaining historical evidences and reminisces available at present

Master plan for revitalization of Nhu Pukhu

Above mentioned various conceptual ideas are further developed to prepare the master plan. Public spaces are created on north and south sides through various means: extra stepping of different heights, recessed spaces and transitional spaces at each four corners to make smooth movement of visitors at different levels (Fig. 3). Moreover, these spaces are also equipped with streets furniture and other facilities to engage people longer time within the pond premises. These are the two spaces where the water views can be best obtained with minimum disturbance. Another major activities are planned on the east and west side spaces adjacent to streets. On the west side, the available flat land is minimum and this space has been dedicated for physical fitness activity. There would be provision of few bicycle parking too. Similarly, the spaces on the east side, comparatively large (after demolition of the existing row of sheds including present ward office) are proposed to develop as 'flexible spaces' for multiple activities at different time period. This space comprises of open spaces for emergency situation, storage of emergency kits (at the south-east corner), public toilet (on the north-east corner) and information displace stand adjacent to public toilet. Bicycle parking has also been planned in this side too.

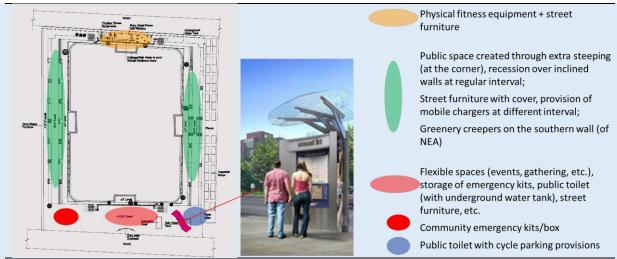


Fig. 3 Conceptual master plan for Nhu Pukhu

In a nutshell various activities are proposed to add value in the pond premises, besides retaining some of the historical evidences of stepping and water body (Table2).

Table 2 Value added activities proposed at Nhu Pukhu

Disaster prevention	Emergency kits with open spaces, public toilets, water and lighting (south side)			
Ecological consideration	Ground water recharge with combination of porous pavement, greenery and use of			
	stone			
Physical fitness	Various equipment for physical fitness on west side			
Contemporary use	Diverse public spaces for different age groups with facility of mobile recharge, semi-			
	covered street furniture on north and south sides			
Night time use	Provision of lightning on all sides of water body			
Integration with	Open to street level activities on east and west sides and linkages with vegetable			
immediate surrounding	market and restaurants (on the first floor in future) through visual and physical access			
Continuing past memory	Retaining original state of water body with walls, height of different platforms and			
	inclined walls between two platforms on the south side			

Among the four sides, the southern part will be more active, as it has multiple activities proposed. To save the space and budget, the existing boundary wall (brick) of NEA will be screened through greenery cripplers placed on iron and bamboo posts. To break of monotonous, the entire wall are divided into sub spaces with different design for cripplers. On the uppermost platform, there will also be street furniture (semi-covered) of different design for privacy and feeling of personal space. The corner spaces will have well-defined umbrella for socialization and protection of rain and sun.

The middle platform on the south side is planned for not only movement around the water body but also created public spaces in the form of recessed walls and steps of different heights and materials (Fig. 4). Those public spaces will be equipped with mobile charging facilities using solar power and dustbin with different pots. To avoid children falling into the water, street lighting has been lined up at lower height thereby creating a sort of barrier between the lowest level platform and water body. Even with increase of water level, these lamps will not be affected.



Fig.4 Facilities for pond users (solar powdered mobile charger and dust bin)

On the west side, there would be only two levels connected with a stairway divided into two levels (Fig. 5). From the mid-landing, it is connected to the platform at level +6' on the south side. As the available flat space at the upper level is narrow in width, instead of the boundary wall, only soft boundary in the form of short steel post is proposed. Moreover, the floor level is kept as pedestrian footpath level. However, this space will have combination of tiles and greenery and those tiles will be porous for better ground water recharge. Physical fitness equipment is proposed here so that the street users and nearby communities would be benefitted. There are spaces for parking few bicycle.



Fig. 5 Proposal of physical fitness activities on the east side space, adjacent to street

One can see a good panoramic view including water body from this side (Fig. 6). The existing trees will be retained an adjusted in design. There will not be a visual prominent or well-defined entry point from this side due to lack of adequate space. It will merge gently with the footpath and street.



Fig. 6. Water and east side activities seen from the west side of the pond

Another important activity proposed on the north side is the mini open theatre utilizing the stepping proposed to have direct access to the vegetable market. It is assumed that the existing vegetable market will be dismantle and redesign with more integration towards the pond area with provision of restaurants (terrace level) on the first floor. The central platform extended towards water body can act as a stage with continuous stepping in front will help to carry out small functions. On the west side, an underground water tank has also been proposed to collect water from surface drain, rain water from streets and Sajha building. The overflow of the tank water will be through a serious of stone spouts to the pond. This feature will also be an attractive elements for visitors. The east side of the pond will have similar detailing as that of west side. There will be only two levels connected to the lower level through

two stairways located on both corners. However, this side will have main entry point with large open spaces on the upper level, directly linked to the road side (Fig. 7).



Fig. 7. East side view of the pond

Delivering Urban Services in Municipality of Nepal

Bijaya K. Shrestha, Ph. D, MUD, B. Arch.

Contextual background

Nepal is a landlocked country with 26.49 million populations living over an area of 147,181 square kilometres. It is rapidly urbanising at 6.40% annually against the national growth of 2.25%, with 17% of population living in 58 municipalities at present. If the 80 emerging towns and urban centres are included, the urban population reaches 25% of total population of Nepal. Internal migrants to urban areas have increased over time from 13.4% in 1971, 16.3% in 1981, 17.2% in 1991 and 26.8% in 2001. Urban population increased nineteenth fold and the number of municipalities almost six fold in the period of 60 years (Fig. 1a). If this trend continues, the urban population of Nepal will be 36% by 2025. Rapid population growth and spatial expansion of urban areas has led to a sharp increase in demand of physical infrastructure and urban services.

Infrastructure has a major contribution to growth, poverty reduction and achievement of the Millennium Development Goals (MDGs). Though the central government controlled investment choice and provided infrastructure finance through grants or loans in the past, after the enactment of Local Self Governance Act 1999, the fiscal powers and service delivery responsibilities have been transferred to local municipalities. However, most of them are facing fiscal constraints, such as rigid and narrow tax bases, that impede mobilisation of local resources to finance both services and infrastructure. To address this gap, the Town Development Fund (TDF) since its inception in 1987 has been providing technical and financial supports through grants, soft loans and loan with the support of the Government of Nepal and various donor agencies. This papers aims to focus on urban service delivery in the municipalities of Nepal with threefold objectives. First, it identifies the character of urbanisation in Nepal, presents the general picture of present situation on urban services before demonstrating the gap between supply and demand on infrastructure provisions in municipalities. Second, It forecasts the investment required for urban service delivery based on the investment done in the neighbouring countries and then also proposes alternatives sources of funding. Third and last, it elaborates the strategies taken by Town Development Fund before proposing some key recommendations.

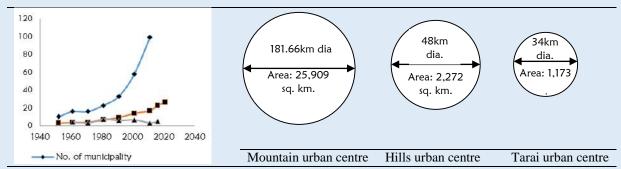


Fig. 1.a Urbanisation trend in Nepal

Fig. 1.b Average population served by one municipality in different ecological belt

Urbanisation pattern in Nepal can be analysed from three different perspectives. While looking at ecological belt, about 54.5% of total urban population lived in 29 urban places of hills and mountains and the remaining 45.5% of population used to stay in 29 places in Tarai belt in 2001. In terms of geographical region, Kathmandu valley used to cater 82.6% of total urban population in the 1950s accommodated only 30.9% of total urban population by 2001. From the development region perspective,

the central development region was home of half of urban population followed by eastern development region in 2001. The mid and far western development regions constitute slightly greater than 7% of urban population in 6 municipalities in each case. In the mountain area, one municipality covers about 25,909 sq, km area whereas the corresponding figure is just 1,173 in Tarai region (Fig. 1b). In hills, one municipality covers about 48 km diameter with area of 2,272 sq. km.

Urbanisation in Nepal is not largely due to an economic structural transformation. It is mainly because of combination of four reasons: (a) extensions of town's geographical area, (b) increase in the total number of towns, (c) natural growth rate of population and (d) rural-urban migration. Urban areas have mostly grown haphazardly, expanding over flood-prone areas, and agriculture has remained the main economic activity in most areas. Moreover, urban growth has not adequately transformed potential production sectors in the hinterlands. As a result, urban poverty remains as 31% in 2006 compared to 33% in 1976, even after four decades of continuous efforts. Increase of 'gini coefficient' (poverty indicator) from 0.34 in 1995-'96 to 0.41 in 2003-'04 has clearly indicated the growing gap between the rich and poor. In Kathmandu, 85.3% of wealth is used by the highest 20% of population. Gender imbalance is clearly apparent in resource distributions and control of them.

In the hills and mountains, majority of population are depended on piped water whereas people of Tarai region often use hand pump and boring water for their daily needs. About 58% of households have a source of drinking water within their premises, compared to 46% in five years ago. However, 54% of household in urban areas do not treat drinking water while the reaming 46% use a ceramic, sand or other filter (10%) followed by boiling water (9%) for treatment before drinking. Toilet coverage has increased from 6% of the population in 1990 to 43% in 2009, but huge gap between urban (78%) and rural coverage (37%) still exists. Interestingly, urban toilet coverage has stagnated at around 80% since 2000. The far and mid western development regions have the least sanitation coverage with only about 30%, whereas, western development region has the highest coverage with about 53% of the respective total regional population. The situation of road is poor. It has a very low road density of about 14.0 km per 100 sq km thus indicating poor accessibility to various parts of the country. Still 6 district headquarters namely Bajura, Dolpa, Mugu, Humla, Manang, Solukhumbu lack road connection. Roads link large and medium sized municipal towns, but economic integration with surrounding areas is weakened by lack of road links in the areas themselves. Therefore, flow of goods and people between demand and supply centers is difficult, and the economic cost is relatively high due to time spent carrying goods for sale by foot.

Infrastructure as a capital provides public services, capitalness and publicness. It impacts on economic growth by three ways: lowers the cost of input factors in the production process, improves the productivity of other input factors, and building and construction. It creates positive externalities in at least four other areas: trade, competitiveness, regional integration and tourism. It undermines the competitiveness of cities and their social and environmental sustainability. Availability of long term resources for financing urban infrastructure investments is essential for socio-economic modernisation and improvement of quality of life of citizens through planned and coordinated infrastructure development. In nutshell, adequacy in terms of quality and extent of infrastructure is a key determinant for guided urbanisation process.

Development expenditures as a percentage of gross domestic product (GDP) declined in Nepal by two third between 1990 and 2007. While expenditure levels have been declining, investment requirements have risen rapidly due to delayed investment and damage to infrastructure during the conflict. Private investment is concentrated in sectors with a potential for high returns, such as power, telecommunications and some transport infrastructure, too low to meet the growing demand. Between 1990 and 2003, Nepal's private foreign investment as a percentage of GDP only grew by 0.3% in aggregate. This minor increase in private sector financing was not sufficient to offset the impact of a decline in public infrastructure spending in the last 17 years. The declining levels of capital and recurrent expenditures have also greatly

affected key infrastructure development in Nepal. Finally, low levels of investment also had an impact on the overall quality of infrastructure. The global competitiveness report 2008-'09 ranked Nepal among the lowest South Asian countries in overall infrastructure quality.

Generally, the municipal sources of funds comprise of taxes (property, license fee and entertainment tax), users charges (water, sewerage and drainage, etc.) and lease income (rental from land, building and market) including grants from the central government. Such conventional financing techniques are often insufficient to meet the funding required for infrastructure development. Even if tax defaults are low and user fees are collected, municipal's own revenues are often not sufficient to fulfil the demand of infrastructure provision and urban services. These local bodies vary substantially in their revenue basis and tax administration capacity, and their service delivery potentials and the scope of services provided are diverse. Nepalese municipalities invested nearly NRs. 1,128,288 million as 'capital investment' in basic services (such as road, drainage and water supply) in the fiscal year 2005-'06. On average, municipalities incurred NRs. 344,380.00 for 'capital investment' in every square kilometre improvement (total municipal area of 3,276.28 sq. km.). There is a huge disparity in capital investment patterns among different municipalities. For instance, Triyuga municipality covering an area of 319.88 sq. km. with population density of 202.21 persons per sq. km. used only NRs. 25,166.00 to improve per sq. km. of its municipal areas whereas Kamalamai municipality (with 207.95 sq. km. area with 177.73population density) spent NRs. 66,898.00 per sq. km. area. The capital city of Kathmandu invested NRs. 4,953,432 per sq. km, the highest among 58 municipalities. Low population density coupled with huge municipal coverage had caused low investment in municipalities located in the mountain and hill belts. Municipalities in Nepal are still highly depended on grants from central agencies. During fiscal year 2005-'06, about NRs. 2.470 billion have been transferred to municipalities with NRs. 1.9 billion from the then Ministry of Local Development alone. Department of Urban Development and Building Construction contributed NRs. 130.6 million and Road Board Nepal about NRs. 137.9 million. Town Development Fund contributes accounts about NRs.293.8 million. Since the basic services (roads, water supply, health facilities etc.) are provided by the central government, limited room is left for local bodies' initiative to approach Town Development Fund, a financial intermediary. The scope of Town Development Fund's loan operation in total local government spending is still negligible (11% in 2005, declining to 3.5% in 2009) and does not at all bridge the fiscal gap to meet the development requirements of the municipalities. All these have caused huge resource gap between supply and demand of urban infrastructure. At present, per capita urban infrastructure investment in Nepal is about \$13, compared to \$17 in India, \$116 in China, \$127 in South Africa and \$391 in the UK. For low income country like Nepal, 7.5% of its gross domestic product (GDP) needs to be invested in urban services: 4.2% for investment and 3.3% for maintenance and operation. However, Nepal's present investment in urban infrastructure is just 0.8% of its GDP, compared to 5.7% in India and 9.3% in China. It is inadequate even for meeting the required operation and maintenance costs of core urban services, let alone for financing the additional requirements of civic services and other urban infrastructure. India is annually investing at least \$50 per capita (average) for urban infrastructure. For the same level of investment, Nepal needs to invest \$166.50 million per year for its 4.50 million urban population. If the population of emerging towns are also considered, it requires additional \$78.44 million, thus making altogether of \$244.94 million per year.

This situation calls for exploration of additional funding sources. Infrastructure and some services are best financed normatively over the long run so that users of the infrastructure are those who pay for it, creating the demand for debt financing instruments. Debt markets offer the promise of increased access to capital and lower borrowing costs, resulting in more efficient allocation of capital. They balance cost benefit analysis with urban development. Instead of relying on government and direct investments, new approaches to growth financing are often complemented by alternative methods of funding. Adjustments within the intergovernmental fiscal transfer systems might be a possibility; accessing loans to finance infrastructure projects is another option. Thus, more promising models of loan-based infrastructure

projects include long-term financing through specialised institution, Town Development Fund, financed by central government allocations and international donors. New approaches to growth financing include varying degrees of private sector participation through the Public-Private Participation (PPP) model, and support by multilateral agencies. Infrastructure assets around the world are shifting from public to private ownership. Other alternative sources include capital markets, private institutional investors (pension funds, insurance companies and asset leverage (land).

The infrastructure needs are dynamic and therefore changing over time in line with the socio-economic advancement of a nation. A threefold strategy of improving the service provision, creation of conducive environment for infrastructure service provider, and promotion of equitable use of infrastructure among the users is essential. In this context, the Town Development Fund's shall play a multiple roles to ensure sustainable infrastructure development thereby enhancing quality of life of urban dwellers. First, it shall expand its funding sources with supports from various donor agencies as well as government of Nepal. Second, municipalities in Nepal need technical assistance to improve borrowing capacity and management of infrastructure assets. Third, capacity of both Town Development Fund and municipalities need to enhance in project identification, priority, planning and development including implementation and post construction operation and maintenance. Till recent past, TDF had become a 'donor driven' agency investing municipal infrastructure as per donor's terms and conditions. However, its recent restructuring has clearly set its vision as 'lender of relevance,' developed business plan, established new organisation structure, and prepared common new loan and grant policies. At operation level, it has formulated Standard Operation Procedures (SOP) with key relevant documents to ensure efficient workflows. Key Performance Indicator (KPI) has also been developed for staffs' evaluation. In addition to these, national urban infrastructure investment policy is required so that loan and grant mix shall be the same irrespective of the program and donors. Urban development plan shall be prepared on the basis of regional development perspective so that incremental development of infrastructure shall be coordinated and linked with plans. Institutional capacity building for public private partnership (PPP) and other modality of infrastructure finance can also not be ignored.

Module: Municipal planning process and urban design approach for selection of project (D3M4)



Day 4: Review of municipal works and contextual preparation for group exercise

Module: sharing of review of municipal projects and discussion (D4M1)

Matrix for sharing experiences for group exercise

Issues	Possible areas for discussion						
	New area development	Historic settlements	Peripheral sprawl development	Revitalization of area	Post disaster reconstruction	Infrastructure & facilities	Other

Each participants can share own experience and interest for group exercise, which can be simply expressed in the matrix: issues of discussion and sector of development. There might be various issues: planning and design issues, legislation or institutional framework, community engagement, enforcement of development control or punishment of defaulters, budget allocation, safety and security and so on. Similarly, sectors might be new development, historic settlements, peripheral sprawl areas, revitalization of the district or neighborhoods, or provisions of public facilities such as pedestrian friendly street network, public open spaces, sport facilities, etc.

Module: Discussion on possible sites, issues and detailing of the project for group exercise (D4M2)

After filling up of this matrix with all participants' view one can easily find the out the area and issues expressed by majority of them. Accordingly, the sector and issues can be identified and refine further for group exercise.

Again, the site for group exercise will be a new one and that site may not have all the issues expressed by participants. The new site might have additional different issues, which are also to be incorporated while designing project for group exercise.

While dividing the participants for group exercise, ensure that each group is balanced in terms of gender and educational and institutional background.

Possible projects for group exercise might be of different natures: (a) Master layout plan preparation of any proposed land pooled area, (b) pedestranization of mixed use area (existing one) through improvement of footpaths, instalment of street furniture and public amenities (street lighting, dust bins, signage, street marking, etc.), (c) development of public open spaces by improving linkages, linking with surrounding buildings (especially ground floor uses), providing public amenities such as drinking water, public toilet, furniture and other activities to engage people of different age groups, and (d) identification of salient features, heritage values of historic districts (neighborhoods) and formulation of urban design guidelines along with incentive mechanism for conservation of townscape.

Day 5: Site visit and group discussion

Module: Site visit and discussion (D5M1)

Observe the existing conditions of public realm such as open spaces, street network, spaces between buildings, façade of the building, linkages to ground floor of the buildings from foot path and so on and note down in the paper. In order to understand the issues, problems and salient features of the settlements (neighborhoods) cross section of the areas covering buildings and streets (and open spaces) might be required.

Collected information will be discussed in the group to identify the salient features, problems, issues, strengths and weaknesses.

Always link the existing situation with planning and design principles and legislations and then identify numerous strengths and weaknesses of the study areas. Those strengths and weaknesses can be related with institutional framework to check its effectiveness and capabilities.

Module: Group exercise and discussion (D5M2)

Participants can choose their convenient way for discussion based on the nature of the projects and issues identified. Each of them can separately work out and later on combined into one. Another way of carrying out discussion is to brainstorm on each issues among the group members and then come to consensus.

Class lectures might not be adequate to address various site specific issues. Hence, the tutor should provide extra information and knowledge during group exercise. Sometimes, short lectures might also be required so that the participants can further enhance their knowledge and skills and ultimately the confidence level.

Each group will prepare presentation materials in a sequential way, covering contextual background, major issues and problems, causes of the problems, findings and then solutions. However, media of presentation is up to each group.

Day 7: Presentation and evaluation

Module: Group presentation and discussion (D7M1)

One or two persons will present the outcome of the group exercise to all the participants. While making presentation, emphasis will be given to analysis and finding parts rather than existing situation. At least one person from each group will make short comments or questions in each presentation for active participation.

Also, from the participants, at least two rapporteur can be appointed to take note of discussion during presentation.

At the end of the all presentation, the assigned rapporteurs can summarize the discussion. The tutor can add issues not covered and overall review of the exercise.

Module Evaluation, post-test and closing (D7M2)

Closing session can be formal program with distribution of certification and speech by various dignitaries. Nonetheless, some participants should also be allowed to share their learnings during the training programs and areas needed for improvement in future activities.

The post-training questionnaires can be distributed and give some fixed time to complete it. This can be done before starting formal closing session.

Group photo and collection of contact number and email is also necessary for sharing information in future.

Reading reference materials

Barnett, J. (1982). An Introduction to Urban Design. New York: Harper & Row.

Bentley, Ian et al. (1985). Responsive Environments: a manual for designers. London: The Architectural Press.

Shrestha, B.K. (2013). 'Delivering Urban Services in Municipalities of Nepal,' *TDF's* 25th Anniversary Special, Town Development Fund, Kathmandu, Nepal, pp 105-108 (in Nepali and English).

Shrestha, B.K. (2011). 'Cultural Meaning of Traditional Houses in Kathmandu' *Administration and Management Review*, a Journal of the Nepal Administrative Staff College, August, Vol. 23, No.2, pp. 1-20.

Shrestha, B.K. (2011). Standing on Shaky Ground *Republica*, The Local Daily, Vol. I, No. 261, 20 January 2011, Nepal Republic Media [P] Ltd, Nepal.

Shrestha, B.K. and Pradhananga, N. (2009). 'Streets of Kathmandu: Managing vehicular traffic should be an immediate goal,' Republica, Daily local, published on 8th Nov. 2009 [Sunday].

Shrestha, B.K. (2006). 'Earthquake Vulnerability of Kathmandu: A product of failed building permit system and urban development,' NJOE, The Nepalese Journal of Engineering, Vol. 1, No. 1, Kathmandu: The Horizon, pp. 25-38, 2005.

Shrestha, B.K. (2006). Land Pooling System in the Kathmandu Valley- successful in financing infrastructure but failure in achieving urban environment, *SCITECH Nepal, A Journal of Scientific and Technical Studies*, Vol. 10, No. 1, Bhaktapur: Nepal Engineering College, December, pp. 7-19.

DUDBC (Department of Urban Development and Building Construction). (2017). National Urban Development Strategy. 2017. Ministry of Urban Development. Government of Nepal

Fletcher, M. (2021). Visual Communication for Architects and Designers: constructing the persuasive presentation. Taylor and Francis. New York.

Friedman, A. (2021). Fundamental of Sustainable Urban Design. Springer Nature Switzerland. AG

Jacobs, Jane (1961). The Life and Death of Great American Cities. New York: Random House.

Lynch, Kevin (1960). The Image of the City. Boston: MIT Press.

MOHA (Ministry of Home Affairs). (2018b). *National Policy on Disaster Risk Reduction 2075 BS*. Ministry of Home Affairs, Government of Nepal.

MOHA (Ministry of Home Affairs). (2018c). *National Strategic Action Plan* (2018-2030) of Disaster Risk Reduction. Ministry of Home Affairs, Government of Nepal.

Rapoport, Amos (1977). *Human Aspects Of Urban Form: Towards A Man- Environment Approach To Urban Form And Design*. Oxford: Pergamon Press.

Slusser, M. S. (1982). Nepal Mandala, Vol. I, New Jersey, Princeton University Press.

मूल्याङ्कनका औजारहरु





Training on Urban Design

प्रशिक्षण पुर्व / पश्चात जानकारी

नाम .	सस्या .
पद :	जिल्ला :
अन्य विवरण	
क. लिङ्ग :	ख. उमेर:
ग. जाती(Ethnicity):	घ. शिक्षाः
Put the (X) mark for appropriate answer.	
1. How do you understand the term 'Urban d [a] Urban design bridges architecture and pla cities without designing buildings [c] Url of them	nning [b] Urban design is designing
2 refers to number of people [a] Citification [b] Urban population	
	urban community can be made on the basis of [c] Citizens' occupation [d] None of the above
homes and so on?	or enforcement of building byelaws [d] None

- 5. Which development can be considered as successful urban design example in Nepal?
 [a] Land pooled area [b] Haphazardly growth city peripheral area [c] Historic core area developed during Malla period [d] None of them
- 6. Which activities are responsible for increasing disaster risk in municipalities?" [a] Haphazard digging off road [b] Construction of buildings near river edges [c] Haphazard extension of floors on the existing buildings [d] All of them

[a] Rural climate [b] Poor building material and construction [c] Joint family [d] Agriculture and livestock
8. Why newly built houses do not respect the traditional architectural characters? [a] Poor awareness [b] Lack of incentives [c] Unavailability of traditional materials and workmanship [d] All of them
9. Which statement is correct for squatter settlements? [a] Poor living condition [b] Illegal occupation without land ownership [c] Single family [d] Poor working labors
10. What is the implication of developing local road network haphazard using bull dozer without any scientific study?[a] Risk of land slide [b] Risk of vehicular accident [c] High cost of construction [d] All of them
11. What are the salient features of livable and smart city? [a] Pedestrian friendly neighborhood [b] Safer and secure living accessible facilities [d] All of above [c] Affordable and
12. What is the biggest weakness of building byelaws in managing urban growth? [a] It regulates only individual building [b] It controls building height and set back [c] It controls ground coverage [d] None of above
13. Why majority of general people tend to ignore the prevailing building byelaws in
Kathmandu valley? [a] Lack of education [b] Impractical clauses [c] Negative control [d] All of them
14. Why MM21 in Yokohama and Batter Park City in New York are considered as successful? [a] Planned by Urban Designer [b] Priority on public spaces and pedestranization [c] Allocation of adequate public parks, open spaces and facilities [d] All of them
15. How land pooling project in Nepal can be improved for better outcome? [a] Improving master layout plan [b] Consultation with experts [c] Engaging public utility providing agencies [d] All of them

7. What makes huge destruction of houses in the rural region of Nepal in 2015 Gorkha

[d]

earthquake?

- 16. What is lacking in the present practice of Land pooling process in Nepal?

 [a] Participation of land owners

 [b] Survey of the land

 [c] Replotting of the area
- [d] Sharing of development gain among participating agencies
- 17. How communities can be made safe and resilience?
- [a] Raising awareness [b] Following National Building Code in building construction
- [c] Improving livelihoods and income generation [d] All of them
- 18. What was the biggest weakness in post-earthquake housing reconstruction in rural part of Nepal?
- [a] Failure to acknowledge housing typology, socialization space and vernacular architecture of pre-earthquake period [b] Self-help support during construction time [c] Grant money [d] Masons' training work
- 19. How safer land development, new building construction and retrofitting of the existing building stocks can be achieved at municipal level?
- [a] Stockpiling of rescue and relief materials [b] Rapid urbanization [c] Haphazard digging of roads [d] Provision of incentive mechanism
- 20. Public infrastructure design such as pond revitalization and public rest house design has multiple options prepared by different architects and engineers. In such a situation, how to achieve the best design?
- [a] Engaging urban designer [b] Carrying out contextual study [c] Identifying planning and design goals [d] All of them
- 21. How development of viable municipal infrastructure can be financed from alternate source?
- [a] Taking loan from commercial banks [b] Transferring budget from municipal other sources [c] Taking support (loan and grants) from Town development fund (debt financing) [d] None of above
- 22. This training is most useful for carrying out:
- [a] Cost estimate of road pavement [b] Supervision of private house construction [c] Preparation of ward level projects [d] None of above

अर्वन डिजाइन (Urban Design) प्रशिक्षण

दैनिक पृष्ठपोषण फाराम (.दिन)	
नामः	मिर्ग	तेः
१. आजका प्रशिक्षण सत्रहरुबाट के के सिकाईहरु भयो ?		
-		
-		
_		
•		
२. तपाईँ ती सिकाईहरुलाई कसरी प्रयोग गर्नु हुन्छ ?		
— ■		
•		
•		
प्रशिक्षणलाई अझ प्रभावकारी बनाउन के गर्नु पर्ला ?		
•		

अर्वन डिजाइन (Urban Design) प्रशिक्षण

प्रशिक्षण अन्तिम मूल्यांकन फाराम

प्रशिक्षणको नामः	•••••	••	प्रशिक्षण मितिः				
कृपया तलका प्रश्न	ाहरुमा आफुलाई उपयुक्त ल	गिगेको विकल्पमा चि	न्ह लगाउनु होस्।				
१. यस प्रशिक्षणल	ाई तपाईं कसरी मूल्यांकन [्]	गर्नुहन्छ ?					
	(ख) ज्यादै राम्रो		(घ) ठिकै	(ङ) सुधार गर्नुपर्ने			
२. सहजकर्ताहरुल	ाई तपाई कसरी मूल्यांकन (ख) ज्यादै राम्रो	गर्नुहुन्छ ? (विषयवस्तु		स्तुतीकरण शैली आदि) (ङ) सुधार गर्नुपर्ने			
•							
		नाग्यो ? (कामसँग सग		वृद्धि, सीप र दक्षताको विकासम (ङ) सुधार गर्नुपर्ने			
•							
(क) उत्कृष्ट	ोग भएका प्रशिक्षण विधि व (ख) ज्यादै राम्रो	(ग) राम्रो	(घ) ठिकै	लागि सहयोगी आदि) (ङ) सुधार गर्नुपर्ने			
सहयोगी, भावी प्रर	योजनका लागि उपयुक्त आ	दि)	ग्री तपाईंलाई कस्तो लाग	यो ? (विषयवस्तु बुझ्नका लागि			
(क) उत्कृष्ट	(ख) ज्यादै राम्रो	(ग) राम्रो	(घ) ठिकै	(ङ) सुधार गर्नुपर्ने			
टिप्पणी/सुझाव							

स्थानीय तहको क्षमता अभिवृद्धिका लागि तयार पारिएका प्रशिक्षण सामग्री

मोड्युल ११	भवन निर्माण मापदण्ड तथा भवन संहिता
मोड्युल १२	आगलागी र अग्नी नियन्त्रण उपकरण सञ्चालन
मोड्युल १३	फोहोरमैला व्यवस्थापन तथा वातावरण व्यवस्थापन
मोड्युल १४	जग्गा नापजाँच
मोड्युल १५	हरित आवास
मोड्युल १६	सडक ठेगाना र भौगोलिक सूचना प्रणाली
मोड्युल १७	एकीकृत स्थानीय विकास योजना प्रणाली
मोड्युल १८	Urban Design (अर्वन डिजाइन)
मोड्युल १९	सूचना र संचार प्रविधि
मोड्युल २०	पूर्वाधार निर्माण
मोड्युल २१	चट्टयाङ् र विद्युतीय निरीक्षण



